AGENDA® PLANNING AND ZONING COMMISSION MEETING CITY HALL, 385 SOUTH GOLIAD, ROCKWALL, TEXAS <u>AUGUST 11, 2020</u> IN THE CITY COUNCIL CHAMBERS AT 6:00 PM

### (I) CALL TO ORDER

### (II)**OPEN FORUM**

### **APPOINTMENTS** (III)

(1) Appointment with the Architectural Review Board (ARB) Chairman to receive the Architectural Review Board's recommendations and comments for items on the agenda requiring architectural review.

### (IV) **CONSENT AGENDA**

(2) Approval of Minutes for the July 28, 2020 Planning and Zoning Commission meeting.

## (3) SP2020-012 (DAVID GONZALES)

Discuss and consider a request by Cody Johnson of Cody Johnson Studio, LLC on behalf of Jose Campos of Hines for the approval of a Site Plan for the amenities center for the Saddle Star Estates Subdivision being a 0.782-acre portion of a larger two (2) acre tract of land identified as Tract 1 of the P. B. Harrison Survey, Abstract No. 97, City of Rockwall, Rockwall County, Texas, zoned Planned Development District 79 (PD-79) for Single-Family 8.4 (SF-8.4) District land uses, situated within the SH-205 By-Pass Overlay (SH-205 BY-OV) District, located on the north side of John King Boulevard south of Featherstone Drive, and take any action necessary.

### (4) SP2020-017 (DAVID GONZALES)

Discuss and consider a request by Jimmy McClintock of HWY 66 Properties, LP for the approval of a Site Plan for an office building on a 0.28-acre parcel of land identified as Lot 2-R, Block A, Washington Place Addition, City of Rockwall, Rockwall County, Texas, zoned Downtown (DT) District, addressed as 407 W. Washington Street, and take any action necessary.

### (V) PUBLIC HEARING ITEMS

### (5) Z2020-030 (RYAN MILLER)

Hold a public hearing to discuss and consider a request by Mark Klecha for the approval of a Specific Use Permit (SUP) for an accessory building that exceeds the maximum square footage on a 0.2297-acre parcel of land identified as Lot 6, Block O. Hillcrest Shores Addition, City of Rockwall, Rockwall County, Texas, zoned Planned Development District 11 (PD-11) for Single-Family 10 (SF-10) District land uses, addressed as 1748 Lake Breeze Drive, and take any action necessary.

### (6) Z2020-031 (RYAN MILLER)

Hold a public hearing to discuss and consider a request by Pat Atkins of KPA Consulting, Inc. on behalf of the owners C. D. T. Rockwall 2017, LLC for the approval of a Zoning Amendment to Planned Development District 79 (PD-79) [Ordinance No. 16-39] for the purpose of amending the development standards contained in Ordinance No. 16-39 for a 70.408-acre tract of land identified as Tracts 1, 1-03, 1-5 & 2-03 of the P. B. Harrison Survey, Abstract No. 97, City of Rockwall, Rockwall County, Texas, zoned Planned Development District 79 (PD-79) for Single-Family 8.4 (SF-8.4) District land uses, situated within the SH-205 By-Pass Overlay (SH-205 BY-OV) District, located on the north side of John King Boulevard east of the intersection of John King Boulevard and Featherstone Drive, and take any action necessary.

## (7) Z2020-032 (RYAN MILLER)

Hold a public hearing to discuss and consider a request by Erick Cruz Mendoza for the approval of a Specific Use Permit (SUP) for Residential Infill in an Established Subdivision for the purpose of constructing a single-family home on a 0.165-acre parcel of land identified as Lot 873-A, Rockwall Lake Estates #2 Addition, City of Rockwall, Rockwall County, Texas, zoned Planned Development District 75 (PD-75) for Single-Family 7 (SF-7) District land uses, addressed as 481 Blanche Drive, and take any action necessary.

### (VI) **ACTION ITEMS**

### (8) P2020-029 (DAVID GONZALES)

Discuss and consider a request by DR Horton – Texas, LTD on behalf of DMDS Land Company, LLC for the approval of a Preliminary Plat for River Rock Trails, Phase 1A Addition being a 35.28-acre portion of a larger 1,225.721-acre tract of land identified as Tract 11 of the F. Baugess Survey, Abstract No. 7, Rockwall County, Texas, situated within the City of Rockwall's Extraterritorial Jurisdiction (ETJ), generally north of the intersection of FM-548 and High Plains Trail, and take any action necessary.

### (9) SP2020-013 (HENRY LEE)

Discuss and consider a request by Lee Hoffman of Camp Constriction Services on behalf of Yao Wang of WDC Pebblebrook Apartments, LLC for the approval of a Site Plan for the amenities center for the Pebblebrook Apartment Complex being a 11.579acre parcel of land identified as Lot 1, Block A, Pebblebrook Addition, City of Rockwall, Rockwall County, Texas, zoned Multi-Family 14 (MF-14) District, situated within the SH-205 Overlay (SH-205 OV) District, addressed as 1410 S. Goliad Street, and take any action necessary.

### (10) SP2020-015 (HENRY LEE)

Discuss and consider a request by Nate Colbert on behalf of Proton PRC LTD for the approval of a <u>Site Plan</u> for incidental display in conjunction with retail store with gasoline sales on a 0.483-acre parcel of land identified as a portion of Lot 1 of the Stonebridge Center, Phase 1 Addition, City of Rockwall, Rockwall County, Texas, zoned General Retail (GR) District, situated within the SH-66 Overlay (SH-66 OV) District, addressed as 715 W. Rusk Street, and take any action necessary.

## (VII) DISCUSSION ITEMS

- (11) *Director's Report* of post City Council meeting outcomes for development cases (RYAN MILLER).
  - P2020-028: Replat for Lot 9, Block A, Bodin Industrial Tract (APPROVED)
  - Z2020-023: SUP for *Residential Infill Adjacent to an Established Subdivision* for 54 Shadydale Lane (APPROVED; 2<sup>ND</sup> READING)
  - Z2020-024: Zoning Amendment to Planned Development District 78 (PD-78) (APPROVED; 2<sup>ND</sup> READING)
  - Z2020-025: SUP for a *General Retail Store and Hair Salon and/or Manicurist* for 507 N. Goliad Street (APPROVED; 2<sup>ND</sup> READING)
  - Z2020-027: SUP for a *General Retail Store and Banquet Facility/Event Hall* for 803 N. Goliad Street (APPROVED; 2<sup>ND</sup> READING)
  - Z2020-028: Zoning Amendment to Planned Development District 10 (PD-10) (APPROVED; 2<sup>ND</sup> READING)
  - Z2020-029: Zoning Change (AG to SFE-2.0) (APPROVED; 2<sup>ND</sup> READING)

## (VIII) ADJOURNMENT

The City of Rockwall Planning and Zoning Commission reserves the right to adjourn into executive session at any time to discuss any matters listed on the agenda above, as authorized by Texas Local Government Code §55.071 (Consultation with City Attorney) or any other exception allowed under Chapter 551 of the Texas Local Government Code.

This facility is wheelchair accessible and accessible parking spaces are available. Request for accommodations or interpretive services must be made 48 hours prior to this meeting. Please contact the City Secretary's Office at (972) 772-6406 for further information.

I, Angelica Gamez, Planning and Zoning Coordinator for the City of Rockwall, Texas, do hereby certify that this Agenda was posted at City Hall, in a place readily accessible to the general public at all times, on <u>August 7, 2020</u> at 5:00 PM, and remained so posted for at least 72 continuous hours preceding the scheduled time of said meeting.

# ACHITECTURAL REVIEW BOARD MEETING CITY HALL, 385 SOUTH GOLIAD, ROCKWALL, TEXAS AUGUST 11, 2020 IN THE CITY COUNCIL CONFERENCE ROOM AT 5:00 PM

### (I) CALL TO ORDER

### (II)ACTION ITEMS

# (1) SP2020-017 (DAVID GONZALES)

Discuss and consider a request by Jimmy McClintock of HWY 66 Properties, LP for the approval of a Site Plan for an office building on a 0.28-acre parcel of land identified as Lot 2-R, Block A, Washington Place Addition, City of Rockwall, Rockwall County, Texas, zoned Downtown (DT) District, addressed as 407 W. Washington Street, and take any action necessary.

### **ADJOURNMENT** (III)

The City of Rockwall Planning and Zoning Commission reserves the right to adjourn into executive session at any time to discuss any matters listed on the agenda above, as authorized by Texas Local Government Code §55.071 (Consultation with City Attorney) or any other exception allowed under Chapter 551 of the Texas Local Government Code.

This facility is wheelchair accessible and accessible parking spaces are available. Request for accommodations or interpretive services must be made 48 hours prior to this meeting. Please contact the City Secretary's Office at (972) 772-6406 for further information.

I, Angelica Gamez, Planning and Zoning Coordinator for the City of Rockwall, Texas, do hereby certify that this Agenda was posted at City Hall, in a place readily accessible to the general public at all times, on August 7, 2020 prior to 5:00 PM, and remained so posted for at least 72 continuous hours preceding the scheduled time of said meeting.

# PLANNING AND ZONING COMMISSION WORK SESSION MEETING CITY HALL, 385 SOUTH GOLIAD, ROCKWALL, TEXAS

### CALL TO ORDER Ι.

Chairman Eric Chodun called the meeting to order at 6:01 PM. Commissioners present were John Womble. Tracey Logan, Mark Moeller, and Vice-Chairman Jerry Welch. Staff members present were Planning and Zoning Director Ryan Miller, Planning and Zoning Manager David Gonzales, Planner Henry Lee, Planning and Zoning Coordinator Angelica Gamez, and City Engineer Amy Williams.

JULY 28, 2020 IN THE CITY COUNCIL CHAMBERS AT 6:00 PM

### II. **OPEN FORUM**

Chairman Chodun explained how open forum is conducted and asked if anyone wished to speak to come forward at this time. There being no one coming forward, Chairman Chodun closed the open forum.

### **APPOINTMENTS** III.

1. Appointment with the Architectural Review Board (ARB) Chairman to receive the Architectural Review Board's recommendations and comments for items on the agenda requiring architectural review.

A representative from the Architectural Review Board gave a brief explanation concerning the agenda items that were discussed at the Architectural Review Board meeting.

### IV. CONSENT AGENDA

2. Approval of Minutes for the July 14, 2020 Planning and Zoning Commission meeting.

### P2020-028 (HENRY LEE)

Consider a request by Hellen Byrd of Platinum Construction on behalf of Ron Valk of Saro Partners, LLC for the approval of a Replat for Lot 9, Block A, Bodin Industrial Tract being a 2.21-acre parcel of land identified as Lot 6, Block A, Bodin Industrial Tract, City of Rockwall, Rockwall County, Texas, zoned Light Industrial (LI) District, addressed as 1491 T. L. Townsend Drive, and take any action necessary.

Vice-Chairman Welch made a motion to approve the consent agenda. Commissioner Logan seconded the motion which passed by a vote of 5-0 with Commissioners Thomas and Fishman absent.

### **DISCUSSION ITEMS** V.

### 4. Z2020-030 (RYAN MILLER)

Hold a public hearing to discuss and consider a request by Mark Klecha for the approval of a Specific Use Permit (SUP) for an accessory building that exceeds the maximum square footage on a 0.2297-acre parcel of land identified as Lot 6, Block O, Hillcrest Shores Addition, City of Rockwall, Rockwall County, Texas, zoned Planned Development District 11 (PD-11) for Single-Family 10 (SF-10) District land uses, addressed as 1748 Lake Breezy Drive, and take any action necessary.

### Chairman Chodun asked the applicant to come forward.

Mark Klecha 1748 Lake Breeze Drive Rockwall, TX 75087

Mr. Klecha came forward and provided a brief summary in regards to the request. He explained that he was doing some remodeling and removed a shed and poured some concrete for a driveway. His goal was to place another shed on his property but, due to the layout, he was limited as to the placement. He worked with an Inspector who informed him of the requirements he would need to follow to add a shed. He started the process by wanting a detached garage but decided to present it as an accessory structure. The accessory structure is over the maximum square footage allowed which is why he is requesting the approval of a special use permit today.

Planning and Zoning Director Ryan Miller provided additional details in regards to the request. He explained that the applicant's structure is encroaching into the 6-foot side yard setback. Staff would need revised exhibits to clear that issue up or the applicant will need to go to Board of Adjustments first if he wants to proceed with that location. Mr. Miller added that that process would be a separate process that

57

3

4 5

6

7

would take place before the special use permit process. Currently, the applicant's structure exceeds the overall size but does meet the height and other requirements in the Single-Family 10 (SF-10) District.

Commissioner Womble asked what the setbacks were and if the accessory structure would match the build of the house. Mr. Klecha stated that he would have it match as much as he could but the rest would be hardie-board siding to match the color of his home.

Commissioner Logan asked if it would be a metal building to which Mr. Klecha answered that it would be a wooden structure with a metal roof.

The applicant added that he does have future plans of insulating the structure, adding electricity and air conditioning, but no plumbing.

Chairman Chodun wanted further explanation in regards to the encroachment issue. Mr. Miller explained that the City requires a 6-foot separation for the majority of accessory structures with the exception of small portable buildings which can be as close as 3-feet. Staff is also requiring a structural engineer to review this project to ensure that the structure won't affect the retaining wall.

Commissioner Chodun asked if anyone had any other questions. There being none Chairman Chodun indicated the case will return to the Commission for action at the next scheduled meeting on August 11, 2020.

### 5. Z2020-031 (RYAN MILLER)

Hold a public hearing to discuss and consider a request by Pat Atkins of KPA Consulting, Inc. on behalf of the owners C. D. T. Rockwall 2017, LLC for the approval of a *Zoning Amendment* to Planned Development District 79 (PD-79) [*Ordinance No. 16-39*] for the purpose of amending the development standards contained in *Ordinance No. 16-39* for a 70.408-acre tract of land identified as Tracts 1, 1-03, 1-5 & 2-03 of the P. B. Harrison Survey, Abstract No. 97, City of Rockwall, Rockwall County, Texas, zoned Planned Development District 79 (PD-79) for Single-Family 8.4 (SF-8.4) District land uses, situated within the SH-205 By-Pass Overlay (SH-205 BY-OV) District, located on the north side of John King Boulevard east of the intersection of John King Boulevard and Featherstone Drive, and take any action necessary.

Chairman Chodun asked the applicant to come forward.

Pat Atkins 3076 Hays Lane Rockwall, TX 75087

Mr. Atkins came forward and provided a brief summary in regards to the request. He is requesting the approval of a modification to the garage requirements in the proposed Saddle Star Estates. Taylor Morrison would be the builder on Phase III of the project with the 80-foot lots. Phase I and II already have the 70-foot products with the variation of 50% front and 50% swing. For Phase III, he is asking for 70% swing and 30% front. Allowing them those percentages helps Taylor Morrison build the desired products.

Planning and Zoning Director Ryan Miller added additional details in regards to the request. Under the current ordinance, it allows for 50% flat front entry and that's where the garage is even with the front façade 20-feet away from the street. Also, 50% are traditional or j-swing where you come in at a hook and the garage faces the side property line. The yellow area shown calls for the 30% flat front entry and 70% j-swing. Mr. Atkins is proposing to change it to allow 30% flat-front entry and then 70% j-swing or traditional swing. The change that the applicant is bringing in would allow for, instead of the traditional j-swing that has a 2-car garage, he would allow for a 1-car garage and a 2-car garage facing the street. The reason it does not meet our current standards is because that garage would be setback ten (10) feet which is less than twenty (20) feet from the front façade. Ultimately, the applicant is requesting to increase the number of non-conforming garages allowed in the subdivision.

Vice-Chairman Welch asked if the 2-car garages would be on the swing or in the front. Mr. Miller answered that it allows for both due to 70% either being swing or have the new arrangement which is a modified swing.

Commissioner Womble wanted further elaboration as to why the applicant was requesting this. Mr. Atkins replied that it would give the builder flexibility in providing a point of refinement and variation.

Commissioner Logan asked about the setback variations. She wanted to ensure that the City was still getting the 25-foot setback.

Commissioner Chodun asked if anyone had any other questions. There being none Chairman Chodun indicated the case will return to the Commission for action at the next scheduled meeting on August 11, 2020.

### 6. Z2020-032 (RYAN MILLER)

Hold a public hearing to discuss and consider a request by Erick Cruz Mendoza for the approval of a <u>Specific Use Permit (SUP)</u> for *Residential Infill in an Established Subdivision* for the purpose of constructing a single-family home on a 0.165-acre parcel of land identified as Lot 873-A, Rockwall Lake Estates #2 Addition, City of Rockwall, Rockwall County, Texas, zoned Planned Development District 75 (PD-75) for Single-Family 7 (SF-7) District land uses, addressed as 481 Blanche Drive, and take any action necessary. Planning and Zoning Director Ryan Miller provided a brief summary in regards to the request. Staff wanted to ensure that the proposed home was in line with the remainder of the community. Staff would still provide a windshield study and RCAD information showing what's in the area. The proposed home appears to match all the requirements for a Single-Family 7 (SF-7) District. The garage is just narrowly behind the front façade of the house but this is not atypical of home in Lake Rockwall Estates. He then advised the Commission that this case will come back before the Commission for action on August 11, 2020.

### 7. P2020-029 (DAVID GONZALES)

Discuss and consider a request by DR Horton – Texas, LTD on behalf of DMDS Land Company, LLC for the approval of a <u>Preliminary Plat</u> for River Rock Trails, Phase 1A Addition being a 35.28-acre portion of a larger 1,225.721-acre tract of land identified as Tract 11 of the F. Baugess Survey, Abstract No. 7, Rockwall County, Texas, situated within the **City of Rockwall's Extraterritorial** Jurisdiction (ETJ), generally north of the intersection of FM-548 and High Plains Trail, and take any action necessary.

Chairman Chodun asked the applicant to come forward.

Jeff Miles 802 N. Kealy Ave. Lewisville, TX 75057

Mr. Miles came forward representing DR Horton and provided a brief summary in regards to the request. He expressed that they had experienced challenges with the utilities for that land due to it being situated within the City of Rockwall's Extraterritorial Jurisdiction (ETJ). Mr. Miles has spoken with Blackland Water Supply, as they are the main water provider in the area, in regards to them working with the City to increase the capacity of the water. They also explained to him that there are other sources available as well for their development. They will also be providing a will-serve letter to the City from Blackland Water Supply. In regards to sewer, he mentioned that this property is in a WCID, which is a sewer district, and it was created in 2012 due to there not being a closer provider for at least five miles. This will allow Mr. Miles to service their land and other future land as well. There are various gas easements that run across this property along with a spine road that'll run thru the property. Mr. Miles mentioned that there would be numerous parks, amenity centers, and trails.

Planning and Zoning Director Ryan Miller asked if the TCQ had approved the WCID yet to which Mr. Miles answered that it had been in place since 2012.

Chairman Chodun asked how many phases in total there would be and what the anticipated takedown schedule would be. Mr. Miles replied that there would be about 25-30 phases and that they planned on being out here for the next twenty years.

Vice-Chairman Welch asked if they were still restricted to 60-foot lots and 12-foot space between homes. Planning and Zoning Manager David Gonzales answered that those requirements for zoning within City limits and not in the ETJ.

Commissioner Chodun asked if anyone had any other questions. There being none Chairman Chodun indicated the case will return to the Commission for action at the next scheduled meeting on August 11, 2020.

### 8. SP2020-012 (DAVID GONZALES)

Discuss and consider a request by Cody Johnson of Cody Johnson Studio, LLC on behalf of Jose Campos of Hines for the approval of a <u>Site Plan</u> for the amenities center for the Saddle Star Estates Subdivision being a 0.782-acre portion of a larger two (2) acre tract of land identified as Tract 1 of the P. B. Harrison Survey, Abstract No. 97, City of Rockwall, Rockwall County, Texas, zoned Planned Development District 79 (PD-79) for Single-Family 8.4 (SF-8.4) District land uses, situated within the SH-205 By-Pass Overlay (SH-205 BY-OV) District, located on the north side of John King Boulevard south of Featherstone Drive, and take any action necessary.

Chairman Chodun asked the applicant to come forward.

Cody Johnson 8720 Pine Valley Dr. McKinney, TX 75070

Mr. Johnson came forward and provided a brief summary in regards to the request. The applicant explained that this amenity center is required in the PD and they're proposing a clubhouse, swimming pool, community garden, and playground. There are plans under review to extend the streets and utility services to the site.

City Engineer Amy Williams added that the City does not have the right to serve water so they cannot be tapping into the water line until we get a right-to-serve from Mount Zion.

Planning and Zoning Manager David Gonzales added that since ARB recommended a motion for approval on this item then it would be placed under Consent Agenda at the next meeting.

Commissioner Chodun asked if anyone had any other questions. There being none Chairman Chodun indicated the case will return to the Commission for action at the next scheduled meeting on August 11, 2020.

### 9. SP2020-013 (HENRY LEE)

Discuss and consider a request by Lee Hoffman of Camp Constriction Services on behalf of Yao Wang of WDC Pebblebrook Apartments, LLC for the approval of a Site Plan for the amenities center for the Pebblebrook Apartment Complex being a 11.579acre parcel of land identified as Lot 1, Block A, Pebblebrook Addition, City of Rockwall, Rockwall County, Texas, zoned Multi-Family 14 (MF-14) District, situated within the SH-205 Overlay (SH-205 OV) District, addressed as 1410 S. Goliad Street, and take any action necessary.

Chairman Chodun asked the applicant to come forward.

Lee Hoffman 5423 Bear Creek Court Irving, TX 75061

Mr. Hoffman came forward and provided a brief summary in regards to the request. The applicant is adding to an existing amenity area at the Pebblebrook Apartment Complex.

Planner Henry Lee identified that there was one exception with the property which would be for roof pitch. They will be providing canopy trees which would serve as compensatory measures.

Commissioner Logan asked where the amenity center was going to be on the property.

Commissioner Chodun asked if anyone had any other questions. There being none Chairman Chodun indicated the case will return to the Commission for action at the next scheduled meeting on August 11, 2020.

### 10. SP2020-015 (HENRY LEE)

Discuss and consider a request by Nate Colbert on behalf of Proton PRC LTD for the approval of a <u>Site Plan</u> for incidental display in conjunction with retail store with gasoline sales on a 0.483-acre parcel of land identified as a portion of Lot 1 of the Stonebridge Center Addition, City of Rockwall, Rockwall County, Texas, zoned General Retail (GR) District, situated within the SH-66 Overlay (SH-66 OV) District, addressed as 715 W. Rusk Street, and take any action necessary.

Chairman Chodun asked the applicant to come forward.

Nate Colbert 402 Country Ridge Rd. Rockwall, TX 75087

Mr. Colbert came forward and provided a brief history in regards to the request. Over the past four months, he has had 2 tables set up at the current gas station selling fruits and vegetables. He was told he was not allowed to run the stand without a Special Events Permit so he obtained one but it only allows him to sell and setup once a month. His goal is to have the corner store be an actual neighborhood corner store. He explained that it would primarily be Saturdays outside by the gas pumps but would like to have the flexibility to do it other days as well. He also mentioned that nothing is set up for permanent storage and it gets taken up every night.

Commissioner Womble asked if he was seeking approval for just the weekends or if he was looking to continue doing this at leisure. He also asked about the placement of the tables and asked if right now they were set up next to a functioning pump. Mr. Miles added that they would like the leisure to show the zones A or B shown by the pumps or use the space in a parking spot that is not required.

Planner Henry Lee explained a brief history to the Commission in regards to the Commission. This case was referred to Staff from Code Enforcement and since this was a case of incidental display then he would need to submit a limited site plan. The Special Events Permit that he obtained was only valid until July 15, 2020, and the applicant had his tables set up this weekend, making him in violation of this and if it continues then action would have to be taken by the Code Enforcement department. In terms of the site plan, there have been three (3) exemptions identified which would require six (6) compensatory measures and, if nothing else is changed, then there are two (2) other exemptions making the total five (5) exemptions with ten (10) compensatory measures. Currently, the limited site plan also does not meet any of our incidental display standards.

Planning and Zoning Director Ryan Miller added that the property is not zoned for what the applicant is requesting and does not meet any of the requirements for incidental display. Effective, the Commission is being asked to waive all the requirements to allow the applicant to operate incidental display in the parking area in vehicular zones and away from the building.

Vice-Chairman Welch asked about a BBQ truck located on the property. The applicant replied that it is operated by him and his brother and they have been permitted by the City to sell at that location.

Commissioner Logan asked the applicant if he was able to sell the produce inside the store. Mr. Colbert replied that they do but **they can't** stage it all inside. Commissioner Logan then asked if they were able to have a display outside of the store but due to the small square footage, and the existing propane and ice machine, then they are very limited in space available for incidental display.

Commissioner Chodun asked if anyone had any other questions. There being none Chairman Chodun indicated the case will return to the Commission for action at the next scheduled meeting on August 11, 2020.

### 11. SP2020-017 (DAVID GONZALES)

Discuss and consider a request by Jimmy McClintock of HWY 66 Properties, LP for the approval of a <u>Site Plan</u> for an office building on a 0.28-acre parcel of land identified as Lot 2-R, Block A, Washington Place Addition, City of Rockwall, Rockwall County, Texas, zoned Downtown (DT) District, addressed as 407 W. Washington Street, and take any action necessary.

Chairman Chodun asked the applicant to come forward.

Ross Ramsey 2235 Ridge Road Rockwall, TX 75032

Mr. Ramsey came forward and provided a brief summary in regards to the request. He explained that last December the Commission approved the adjacent property which was for a 16,000 square foot building. They are now seeking approval of a 4,000 square foot, two story office building similar in character but different in color to the previous one that was approved. They also will not be asking for any variances and added that this building was already 50% leased.

Chairman Chodun asked if the ARB had any issues with the rendering items. Mr. Gonzales added that ARB had a few recommendations that were forwarded to the applicant so there will be slight changes next time it comes before the Commission.

Commissioner Chodun asked if anyone had any other questions. There being none Chairman Chodun indicated the case will return to the Commission for action at the next scheduled meeting on August 11, 2020.

- 12. Director's Report of post City Council meeting outcomes for development cases (RYAN MILLER).
  - P2020-019: Final Plat for the North Gate Subdivision [APPROVED]
  - P2020-020: Replat for Lot 33, Block A, Ridgecrest Addition [APPROVED]
- Z2020-023: SUP for Residential Infill Adjacent to an Established Subdivision for 54 Shadydale Lane [APPROVED; 1st READING]
- Z2020-024: Zoning Amendment to Planned Development District 78 (PD-78) [APPROVED; 1st READING]
- Z2020-025: SUP for a General Retail Store and Hair Salon and/or Manicurist for 507 N. Goliad Street [APPROVED; 1st READING]
- Z2020-026: SUP for a Restaurant with Drive-Through, Less Than 2,000 SF at 150 Pecan Valley Drive [WITHDRAWN; 1st READING]
- Z2020-027: SUP for a General Retail Store and Banquet Facility/Event Hall for 803 N. Goliad Street [APPROVED; 1st READING]
- Z2020-028: Zoning Amendment to Planned Development District 10 (PD-10) [APPROVED; 1st READING]
- Z2020-029: Zoning Change (AG to SFE-2.0) [APPROVED; 1st READING]

Planning and Zoning Director Ryan Miller provided a brief update about the outcome of the above referenced cases at the City Council meeting.

### VI. ADJOURNMENT

Chairman Chodun adjourned the meeting at 6:59 PM.

PASSED AND APPROVED BY THE PLANNING & ZONING COMMISSION OF THE CITY OF ROCKWALL, Texas, this day of \_\_\_\_\_\_, 2020.

Eric Chodun, Chairman

Attest:

Angelica Gamez, Planning and Zoning Coordinator



# CITY OF ROCKWALL PLANNING AND ZONING COMMISSION MEMORANDUM

PLANNING AND ZONING DEPARTMENT 385 S. GOLIAD STREET • ROCKWALL, TX 75087 PHONE: (972) 771-7745 • EMAIL: PLANNING@ROCKWALL.COM

TO:	Planning and Zoning Commission
FROM:	David Gonzales, Planning and Zoning Manager
DATE:	August 11, 2020
SUBJECT:	SP2020-012; Site Plan for the Amenity Center for the Saddle Star Estates Addition

The applicant, Cody Johnson of Cody Johnson Studio, LLC, is requesting approval of a site plan for an amenity center for the Saddle Star Estates Subdivision. The subject property is a 0.782-acre portion of a larger two (2) acre tract of land that is within the Open Space/Common Area for the Saddle Star Estates Subdivision. It is generally located at the southwest corner of the intersection of Roy's Drive and Randa's Way. On March 12, 2019, the Planning and Zoning Commission approved a PD Site Plan (*i.e. Case No. SP2019-005*) for Saddle Star South Subdivision, which included the proposed location for the amenity center, which is to be constructed with Phase 2 of the development. The site plan currently under consideration is a detail layout of this amenity center showing the landscape plan and amenities package, which include a swimming pool, community garden, and playground facilities. The ~1,909 SF amenity center will be constructed of stone and brick, and will have a composition and standing seam metal roof. On July 28, 2020, the Architectural Review Board (ARB) reviewed the proposed building elevations for the amenity center and is forwarding a recommendation of approval. This recommendation passed by a vote of vote of 4-0, with Board Members Meyrat, Neill, and Johnson absent. The proposed site plan meets all of the applicable technical requirements of Planned Development District 79 (PD-79), and as a result is being placed on the consent agenda for approval.

Platting Application	.00.00 + \$15.00 Acre) <sup>1</sup> t (\$200.00 + \$15.00 Acre) <sup>1</sup> 0.00 + \$20.00 Acre) <sup>1</sup>	ing Departmen 87	t t t t t t t t t t	DTE: THE APPLICAT TY UNTIL THE PLAN GNED BELOW. RECTOR OF PLANN TY ENGINEER:		re) <sup>1</sup>	TED BY THE
	linor Plat (\$150.00) nent Request (\$100.00)		[] Tree Re	moval (\$75.00)	1975 A		
<i>Site Plan Applicati</i> [X] Site Plan (\$250		an (\$100.00)	<i>Notes:</i> <sup>1</sup> : In determin		00) use the exact acreag I less than one acre, i		
<b>PROPERTY INFO</b>	RMATION [PLEASE PRINT]						
Address	TBD						
Subdivision	Saddle Star Estates	Phase IIA		Lot	CA-4	Block	TBD
General Location	Intersection of Roys Drive and Randas Wa				0,11		
ZONING, SITE PI	AN AND PLATTING INF		C DPINIT				
Current Zoning	PD-79	China non (ritas	Current U	se Open S	pace		
Proposed Zoning	Same		Proposed U	1100000010101000000000	Space / Ame	nity Cer	nter
Acreage	0.782	Lots [Current]	1	COLORA DO CALENDARIA	ots [Proposed]		1
	<b>PLATS:</b> By checking this box you a	acknowledge that due to		<u>3167</u> the City no lo	onger has flexibility		to its approval
	e to address any of staff's commer				,,		
	ANT/AGENT INFORMA	TION [PLEASE PRINT/C					D]
[ ] Owner	Hines		[X] Applican		hnson Studi	io, LLC	
Contact Person	Jose Campos		Contact Perso				
Address	2200 Ross Ave.		Addres				
	Suite 4200			Suite 22			
City, State & Zip	Dallas, TX 75201		City, State & Zij	Plano, 7	TX 75025		
Phone	214-882-1750		Phone				
E-Mail	jose.campos@hine	s.com	E-Ma	cody@d	codyjohnsor	nstudio.c	om
	CATION [REQUIRED] ned authority, on this day personall e and certified the following:	y appeared	¥	[ <i>Owner</i> ] the	undersigned, who	stated the	information on
cover the cost of this app that the City of Rockwall permitted to reproduce a information." Given under my hand and	a the owner for the purpose of this lication, has been paid to the City o (i.e. "City") is authorized and per ny copyrighted information submit d seal of office on this the Owner's Signature and for the State of Texas	of Rockwall on this the mitted to provide informa	tion contained wit	hin this application ch reproduction is	, 20 <u>()</u> . By sig to the public. The psociated of the sociated of the sociated of the sociated of the sociated of the My Cor My Cor 02/19/2 the of the ID No.	ning this app e City is also Cervantes mmission Exp 2024 132348510	authorized and quest for public
	NT APPLICATION = CITY OF ROCKW	VALL • 385 SOUTH GOLIAL	O STREET * ROCKW	E LORICIAN	Commission Expires	aji	7727

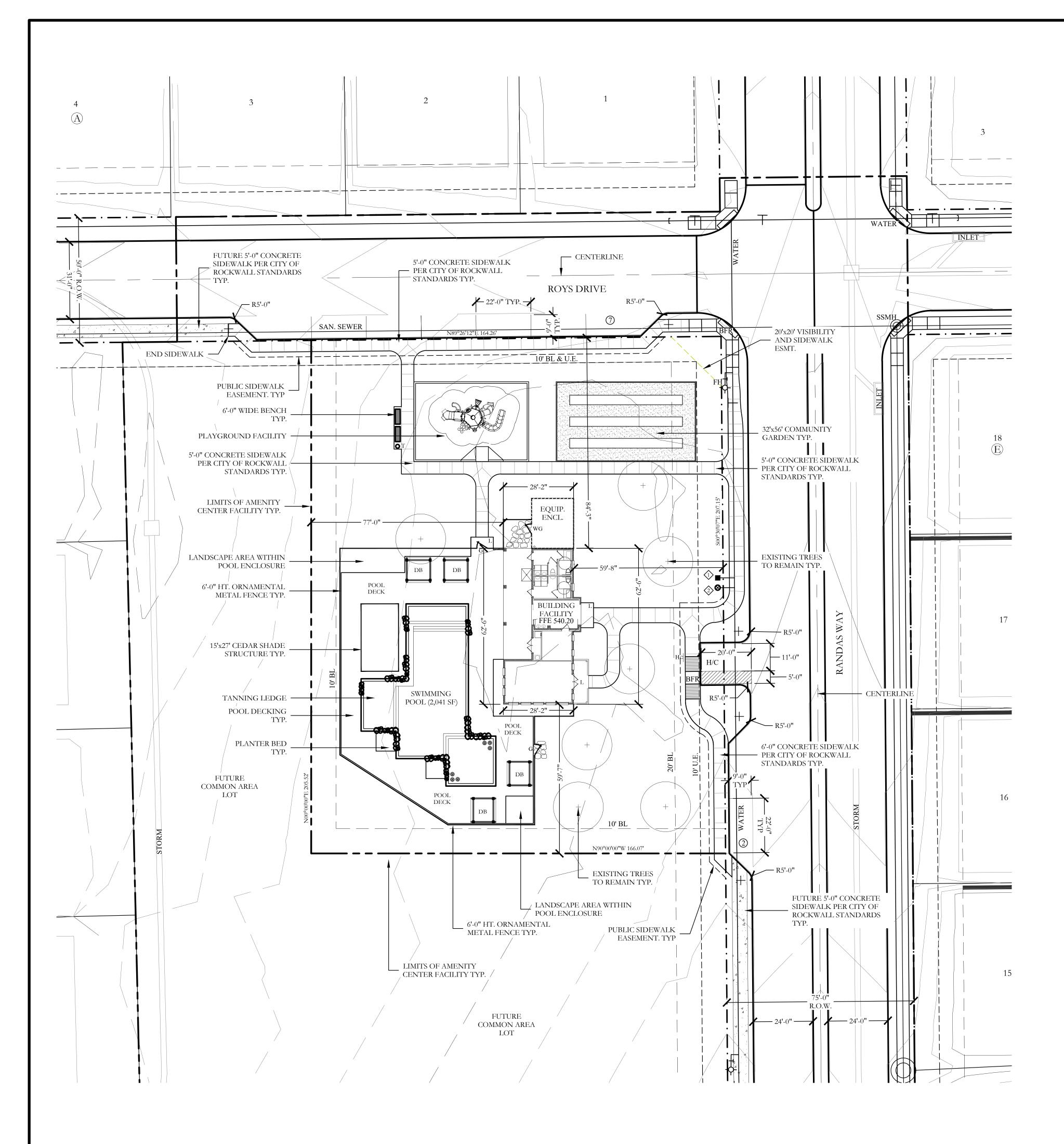




# City of Rockwall

Planning & Zoning Department 385 S. Goliad Street Rockwall, Texas 75032 (P): (972) 771-7745 (W): www.rockwall.com The City of Rockwall GIS maps are continually under development and therefore subject to change without notice. While we endeavor to provide timely and accurate information, we make no guarantees. The City of Rockwall makes no warranty, express or implied, including warranties of merchantability and fitness for a particular purpose. Use of the information is the sole responsibility of the user.





LOT ZONI PROPULAND BUILI BUILI FLOO LOT C PARK PARK

20 10 0 Scale: 1" = 20'-0"

# LEGEND

$\bigcirc$	PROPOSED PARKING COUNT		PROPOSED DOMESTIC WATER METER
BFR	BARRIER FREE RAMP	<>>⊗−	PROPOSED IRRIGATION WATER METER
H/C	HANDICAP PARKING SPACE VAN ACCESSIBLE	-0000	6'-0" HT. ORNAMENTAL METAL FENCE AS POOL FACILITY ENCLOSURE
-¢ FH	EXISTING FIRE HYDRANT		6'-0" HT. WOOD FENCE TO ACT AS POOL
$\bigcirc$			EQUIPMENT AND TRASH TOTE ENCLOSURE
() <sub>SSMH</sub>	EXISTING SANITARY SEWER MANHOLE	WG 🏷	1 - 4'-0" WIDTH SELF LATCHING, SELF CLOSING WOODEN GATE
<u> </u>	EXISTING WATER MAIN W/ VALVE		SELF CLOSING WOODEN GATE
·	EXISTING SANITARY SEWER	G 🔨	1 - 4'-0" WIDTH SELF LATCHING, SELF CLOSING METAL GATE
	EXISTING STORM		5'x5' SIDEWALK PASSING LANE
	EXISTING CURB INLET	L	AND/OR RAMP LANDING
		Н_О_	HANDICAP PARKING SIGN
·	RIGHT-OF-WAY	DB	10'x10' CEDAR DAYBED
— — 725 — —	EXISTING CONTOUR INTERVAL		
FFE 540.20	FINISHED FLOOR ELEVATION	тО	6'-0" PARK BENCH TRASH RECEPTACLE

# LOT CA-4 SITE INFORMATION

NING:	PD-79
POSED USE:	PRIVATE RECREATION CENTER
ND AREA:	34,078.00 S.F. OR 0.782 ACRES
LDING AREA:	1,909.00 SF
LDING HEIGHT:	21'-0" (1 STORY)
OR TO AREA:	0.00057:1 [1,909/34,078]
COVERAGE:	0.056%
KING REQUIRED:	10 SPACES

PARKING PROVIDED: 10 TOTAL (WITH 1 HANDICAP)

HANDICAP PARKING IS PROVIDED IN ACCORDANCE WITH ADA STANDARDS

PROPOSED IMPERVIOUS COVERAGE: 11,515.50 SF PROPOSED IMPERVIOUS RATIO: 0.3379 OR 33.79%

# SITE PLAN NOTES:

- NO 100 YEAR FLOOD PLAIN EXISTS ON PROPERTY.
   FOR ALL BARRIER FREE RAMPS NOTED ON PLAN, REFERENCE THE CITY OF ROCKWALL STANDARD CONSTRUCTION DETAILS.
- ALL HANDICAP PARKING SPACES SHALL BE A MINIMUM OF 11'-0" WIDTH x 20'-0" LENGTH WITH A 5'-0" LOADING AISLE.

- STANDARD PARALLEL PARKING SPACES SHALL BE A MINIMUM OF 9'-0" WIDTH x 20'-0" LENGTH.
   ALL PARKING SPACES SHALL BE EXISTING AND ARE
- ALL PARKING SPACES SHALL BE EXISTING AND ARE
   PROPOSED FOR CITY REVIEW UNDER THE PHASE TWO
   DEVELOPMENT PLANS.
   THE PERMIT
- THE PERIMETER FENCING SHALL BE 6'-0" HT. ORNAMENTAL METAL FENCE.
- ALL VEHICULAR AND SIDEWALK PAVING SHOWN ON THESE PLANS SHALL BE MAINTAINED BY THE HOA.

# WATER METER SCHEDULE

METER	WATER	WATER	METER		SAN.
ID NUMBER	SERVICE SIZE	METER SIZE	DOM.	IRR.	SERVICE SIZE
	1.5"	1.5"	Х		6"
	1.5"	1.5"		Х	

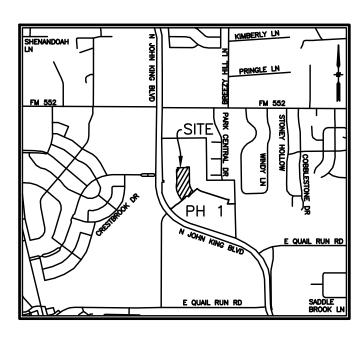
# **APPROVED:**

I hereby certify that the above and foregoing site plan for a development in the City of Rockwall, Texas, was approved by the Planning & Zoning Commission of the City of Rockwall on the [DAY] day of [MONTH], [YEAR].

WITNESS OUR HANDS, this [DAY] day of [MONTH], [YEAR].

Planning & Zoning Commission, Chairman

Director of Planning and Zoning







# SITE PLAN SADDLE STAR ESTATES SOUTH PHASE TWO A LOT CA-4 ~AMENITY CENTER~

BEING 0.782 ACERS SITUATED IN THE P.B. HARRISON SURVEY, A-97 CITY OF ROCKWALL, ROCKWALL COUNTY, TEXAS

# **OWNER / DEVELOPER:**

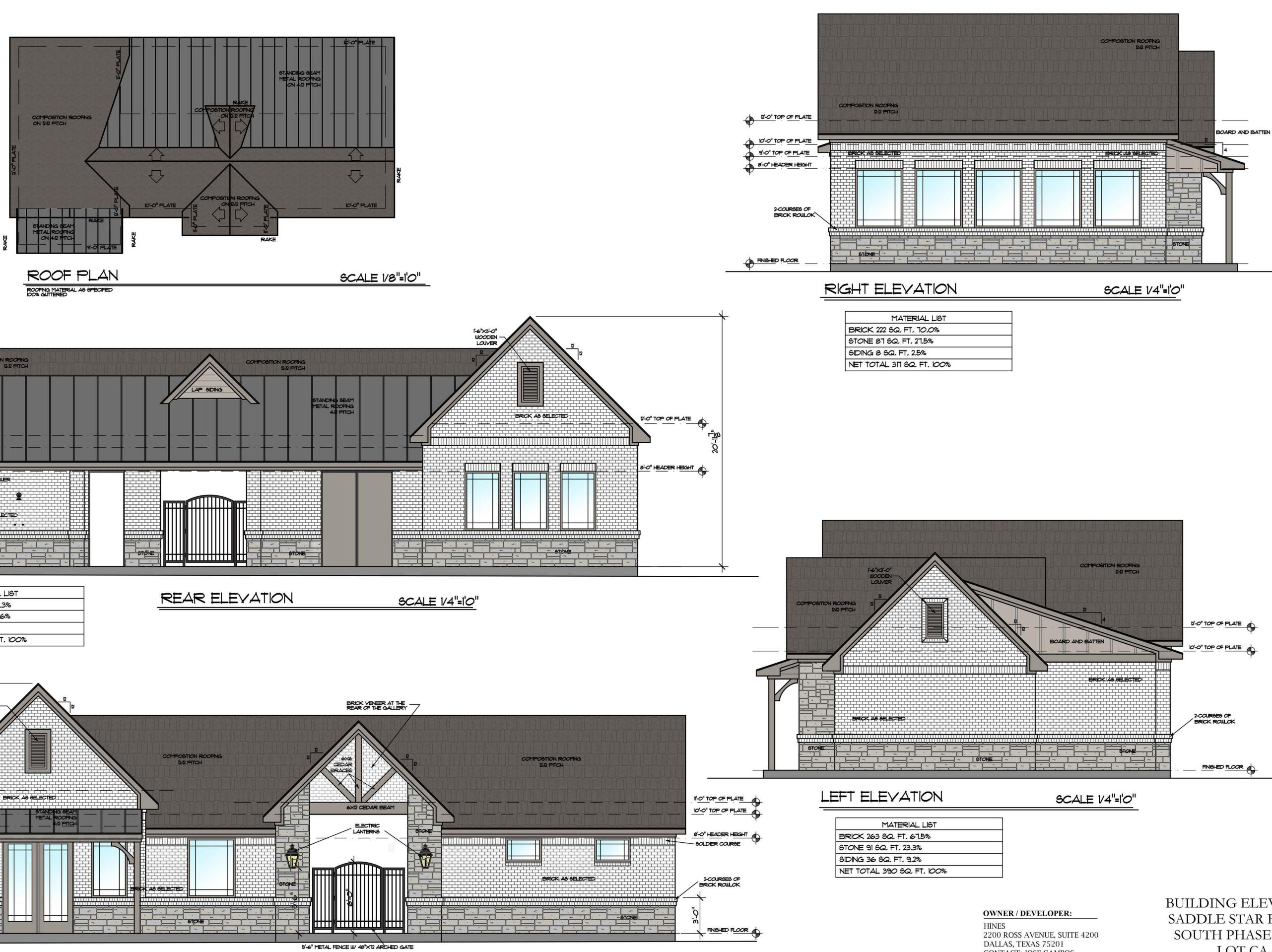
HINES 2200 ROSS AVENUE, SUITE 4200 DALLAS, TEXAS 75201 CONTACT: JOSE CAMPOS PH. (214) 882-1750

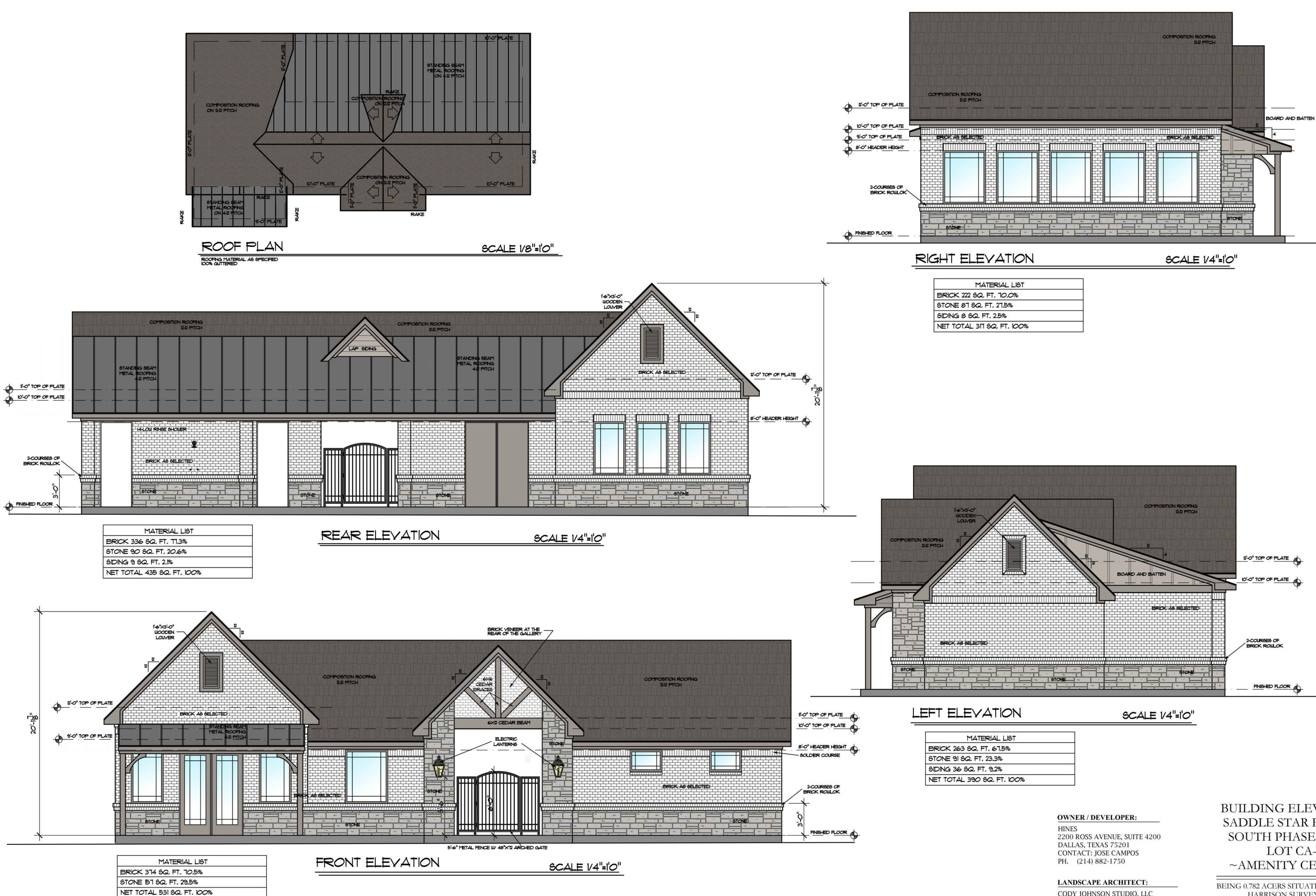
# LANDSCAPE ARCHITECT:

CODY JOHNSON STUDIO, LLC 9720 COIT ROAD, SUITE 220-333 PLANO, TEXAS 75025 PH. (903) 570-0162 CONTACT: CODY JOHNSON, RLA, ASLA, LI EMAIL: CODY@CODYJOHNSONSTUDIO.COM CITY PROJECT NO.

SP2020-012

SUBMITTAL DATE: July 29, 2020





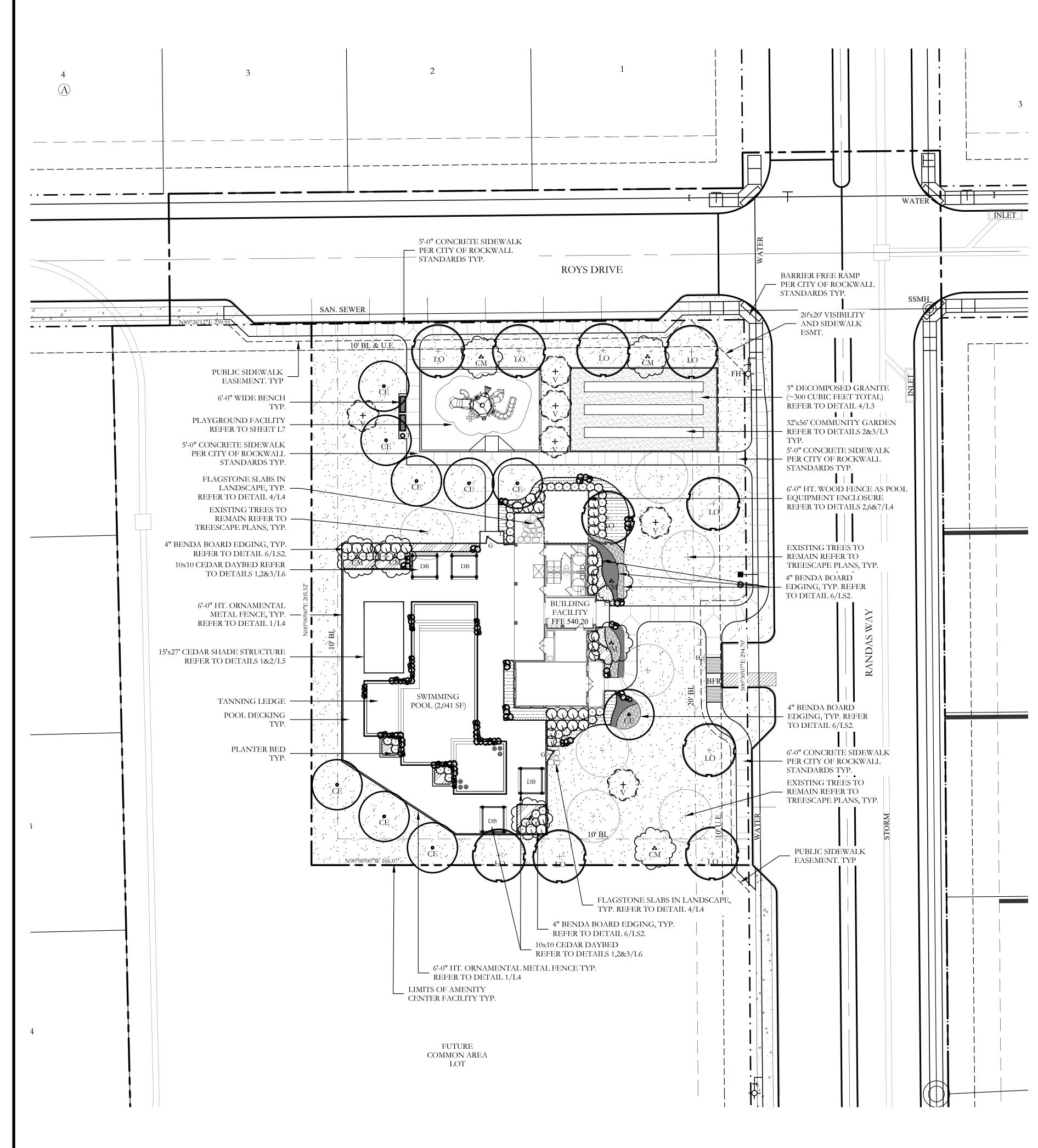
MATERIAL LIST	
6Q.FT.70.0%	
Q. FT. 27.5%	
Q. FT. 2.5%	
317 SQ. FT. 100%	

ATERIAL LIST	
Q. FT. 67.5%	
FT. 23.3%	
, FT, 9.2%	
30 SQ. FT. 100%	

CODY JOHNSON STUDIO, LLC 9720 COIT ROAD, SUITE 220-333 PLANO, TEXAS 75025 PH. (903) 570-0162 CONTACT: CODY JOHNSON, RLA, ASLA, LI EMAIL: CODY@CODYJOHNSONSTUDIO.COM

# **BUILDING ELEVATIONS** SADDLE STAR ESTATES SOUTH PHASE TWO A LOT CA-4 ~AMENITY CENTER~

BEING 0.782 ACERS SITUATED IN THE P.B. HARRISON SURVEY, A-97 CITY OF ROCKWALL, ROCKWALL COUNTY, TEXAS



# LANDSCAPE PROVIDED

# ROYS DRIVE

- MINIMUM TEN (10) FOOT LANDSCAPE EDGE PROVIDED
- 1-4" CAL. CANOPY TREE / 50 LF OF LANDSCAPE EDGE B.
- 164 LF OF FRONTAGE / 50 LF = 4 4" CAL. TREES REQUIRED. PROVIDED: 4 - 4" CALIPER CANOPY TREES PROVIDED

# RANDAS WAY

MINIMUM TEN (10) FOOT LANDSCAPE EDGE PROVIDED 1-4" CAL. CANOPY TREE / 50 LF OF LANDSCAPE EDGE 207 LF OF FRONTAGE / 50 LF = 5 - 4" CAL. TREES REQUIRED. PROVIDED: 4 - 4" CALIPER CANOPY TREES PROVIDED PLUS 3 EXISTING TREES REMAIN.

# NOTE

A. IRRIGATION DESIGN WILL MEET REQUIREMENTS OF UDC. TREES SHALL BE PLANTED AT LEAST FIVE (5) FEET FROM В WATER, SEWER AND STORM SEWER LINES.

**APPROVED:** 

WITNESS OUR HANDS, this [DAY] day of [MONTH], [YEAR].

### LOT CA-4 SITE INFORMATION ZONING: PD-79 PROPOSED USE: PRIVATE RECREATION CENTER 34,078.00 S.F. OR 0.782 ACRES LAND AREA: BUILDING AREA: 1,909.00 SF 21'-0" (1 STORY) BUILDING HEIGHT: FLOOR TO AREA: 0.00057:1 [1,909/34,078] LOT COVERAGE: 0.056%

PARKING REQUIRED: 10 SPACES


PARKING PROVIDED: 10 TOTAL (WITH 1 HANDICAP)

HANDICAP PARKING IS PROVIDED IN ACCORDANCE WITH ADA STANDARDS

PROPOSED IMPERVIOUS COVERAGE: 11,515.50 SF PROPOSED IMPERVIOUS RATIO: 0.3379 OR 33.79%

PLANT LEGEND								
SYMBOL	KEY	COMMON NAME	SCIENTIFIC NAME	SIZE	SPACING			
+ LO	LO	LIVE OAK	QUERCUS VIRGINIANA	4" CALIPER	AS SHOWN			
CE	CE	CEDAR ELM	ULMUS CRASSIFOLIA	4" CALIPER	AS SHOWN			
	V	CHASTE TREE	VITEX ANGUS-CASTUS	2" CALIPER	AS SHOWN			
	СМ	CRAPE MYRTLE 'NATCHEZ'	LAGERSTROEMIA INDICA 'NATCHEZ'	2" CALIPER	AS SHOWN			
Q		TEXAS SAGE	LEUCOPHYLLUM FRUTESCENS	7 GALLON	48" O.C.			
$\bigcirc$		SUNSHINE LIGUSTRUM	LIGUSTRUM SINENSE 'SUNSHINE'	5 GALLON	36" O.C.			
		DWARF FOUNTAIN GRASS	PENNISETUM ALOPECUROIDES 'HAMELN'	1 GALLON	18" O.C.			
		GULF MUHLY GRASS	MUHLENBERGIA CAPILLARIS 'REGAL MIST'	1 GALLON	24" O.C.			
		LIRIOPE GRASS	LIRIOPE MUSCARI	1 GALLON	18" O.C.			
		WEEPING LOVE GRASS	ERAGROSTIS CURVULA	1 GALLON	18" O.C.			
		ANNUAL COLOR	TO BE SELECTED BY OWNER	4" POT	8" O.C.			
		COMMON BERMUDA GRASS	CYNODON DACTYLON	SQUARE FEET	SOLID SOD			
		BLACK STAR CRUSHED STONE	INSTALL AT 3" DEPTH MINIMUM WITH DEWITT 4.1 OZ FILTER FABRIC BENEATH ROCK	SQUARE FEET	$\frac{3}{4}$ -1" DIAMETER			
		TEXAS RIVER ROCK; MIXTURE OF TANS, BROWNS, GRAYS AND PINKS	INSTALL AT 3" DEPTH MINIMUM WITH DEWITT 4.1 OZ FILTER FABRIC BENEATH ROCK	SQUARE FEET	EQUAL COMBINATION OF 1-2" & 2-4"			
ಯಾ		OKLAHOMA MOSS ROCK BOULDERS	1'-5' DIAMETER REFER TO DETAIL 1/LS2	TON	AS SHOWN			

I hereby certify that the above and foregoing site plan for a development in the City of Rockwall, Texas, was approved by the Planning & Zoning Commission of the City of Rockwall on the [DAY] day of [MONTH], [YEAR].



# LANDSCAPE PLAN SADDLE STAR ESTATES SOUTH PHASE TWO A LOT CA-4 ~AMENITY CENTER~

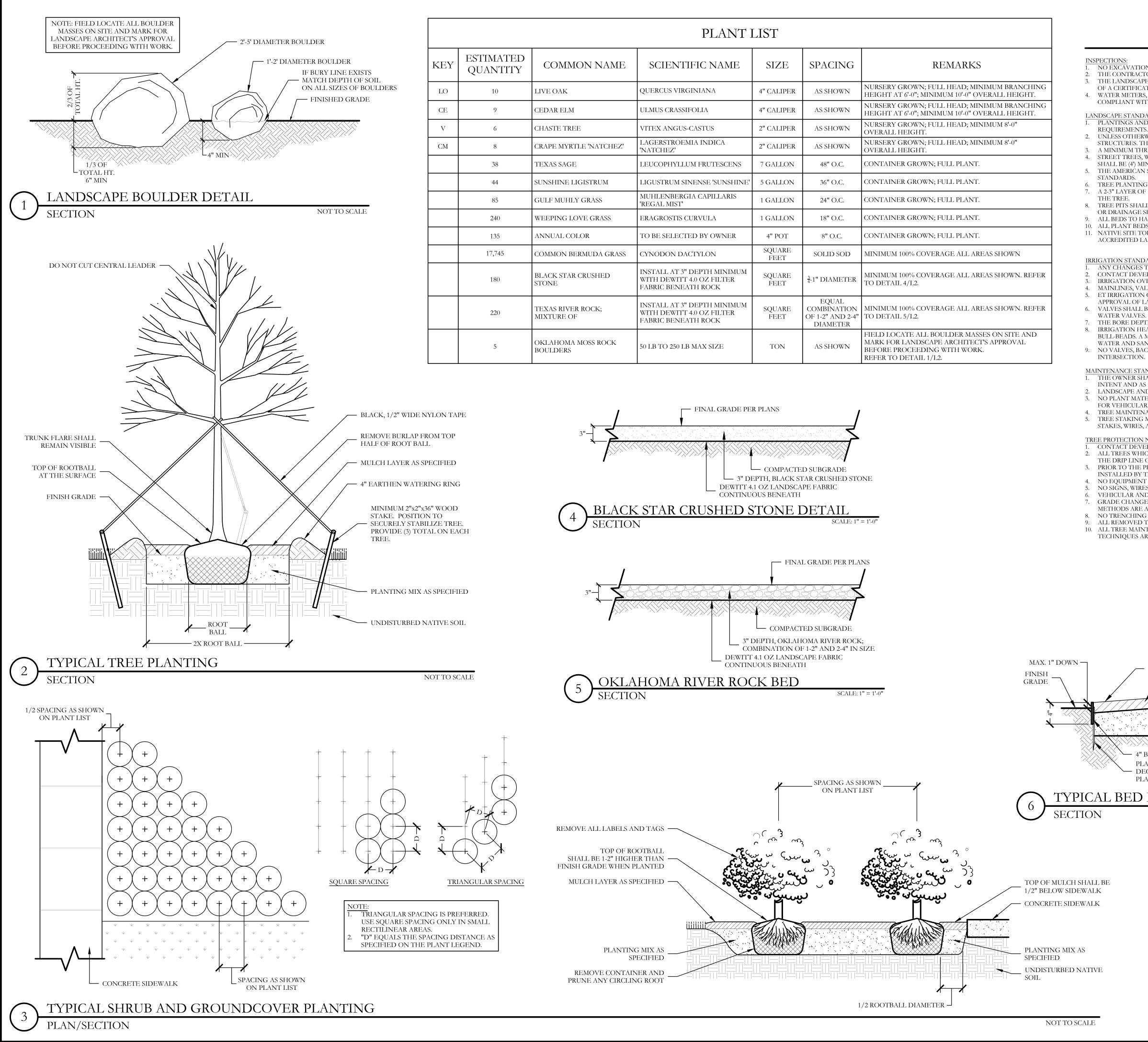
BEING 0.782 ACERS SITUATED IN THE P.B. HARRISON SURVEY, A-97 CITY OF ROCKWALL, ROCKWALL COUNTY, TEXAS

**OWNER / DEVELOPER:** HINES

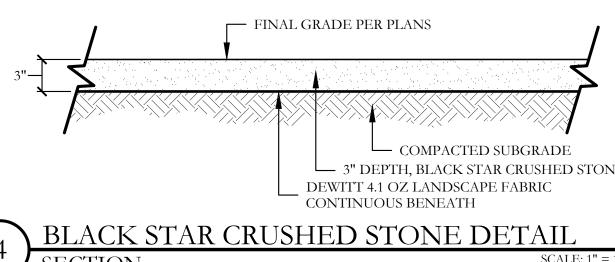
2200 ROSS AVENUE, SUITE 4200 DALLAS, TEXAS 75201 CONTACT: JOSE CAMPOS PH. (214) 882-1750

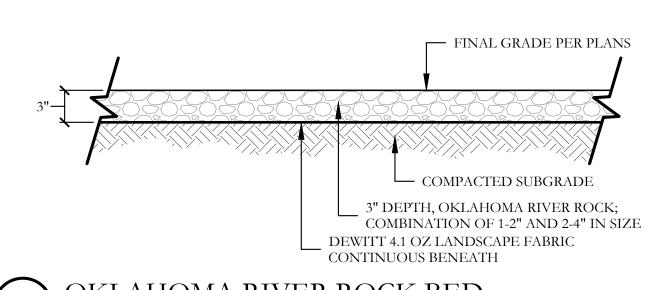
# LANDSCAPE ARCHITECT:

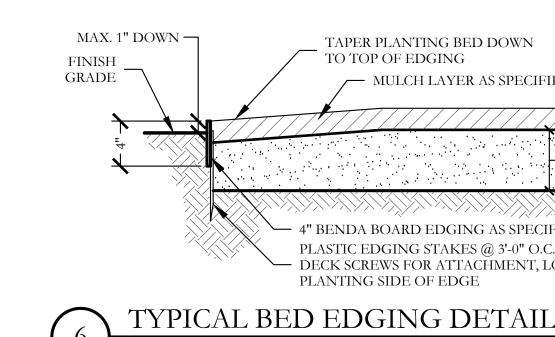
CODY JOHNSON STUDIO, LLC 9720 COIT ROAD, SUITE 220-333 PLANO, TEXAS 75025 PH. (903) 570-0162 CONTACT: CODY JOHNSON, RLA, ASLA, LI EMAIL: CODY@CODYJOHNSONSTUDIO.COM



	PLANT ]	LIST		
COMMON NAME	SCIENTIFIC NAME	SIZE	SPACING	REMARKS
LIVE OAK	QUERCUS VIRGINIANA	4" CALIPER	AS SHOWN	NURSERY GROWN; FULL HEAD; MINIMUM BRANCHING HEIGHT AT 6'-0"; MINIMUM 10'-0" OVERALL HEIGHT.
CEDAR ELM	ULMUS CRASSIFOLIA	4" CALIPER	AS SHOWN	NURSERY GROWN; FULL HEAD; MINIMUM BRANCHING HEIGHT AT 6'-0"; MINIMUM 10'-0" OVERALL HEIGHT.
CHASTE TREE	VITEX ANGUS-CASTUS	2" CALIPER	AS SHOWN	NURSERY GROWN; FULL HEAD; MINIMUM 8'-0" OVERALL HEIGHT.
CRAPE MYRTLE 'NATCHEZ'	LAGERSTROEMIA INDICA 'NATCHEZ'	2" CALIPER	AS SHOWN	NURSERY GROWN; FULL HEAD; MINIMUM 8'-0" OVERALL HEIGHT.
TEXAS SAGE	LEUCOPHYLLUM FRUTESCENS	7 GALLON	48" O.C.	CONTAINER GROWN; FULL PLANT.
SUNSHINE LIGISTRUM	LIGUSTRUM SINENSE 'SUNSHINE'	5 GALLON	36" O.C.	CONTAINER GROWN; FULL PLANT.
GULF MUHLY GRASS	MUHLENBERGIA CAPILLARIS 'REGAL MIST'	1 GALLON	24" O.C.	CONTAINER GROWN; FULL PLANT.
WEEPING LOVE GRASS	ERAGROSTIS CURVULA	1 GALLON	18" O.C.	CONTAINER GROWN; FULL PLANT.
ANNUAL COLOR	TO BE SELECTED BY OWNER	4" POT	8" O.C.	CONTAINER GROWN; FULL PLANT.
COMMON BERMUDA GRASS	CYNODON DACTYLON	SQUARE FEET	SOLID SOD	MINIMUM 100% COVERAGE ALL AREAS SHOWN
BLACK STAR CRUSHED STONE	INSTALL AT 3" DEPTH MINIMUM WITH DEWITT 4.0 OZ FILTER FABRIC BENEATH ROCK	SQUARE FEET	$\frac{3}{4}$ -1" DIAMETER	MINIMUM 100% COVERAGE ALL AREAS SHOWN. REFER TO DETAIL 4/L2.
TEXAS RIVER ROCK; MIXTURE OF	INSTALL AT 3" DEPTH MINIMUM WITH DEWITT 4.0 OZ FILTER FABRIC BENEATH ROCK	SQUARE FEET	EQUAL COMBINATION OF 1-2" AND 2-4" DIAMETER	MINIMUM 100% COVERAGE ALL AREAS SHOWN. REFER TO DETAIL 5/L2.
OKLAHOMA MOSS ROCK BOULDERS	50 LB TO 250 LB MAX SIZE	TON	AS SHOWN	FIELD LOCATE ALL BOULDER MASSES ON SITE AND MARK FOR LANDSCAPE ARCHITECT'S APPROVAL BEFORE PROCEEDING WITH WORK. REFER TO DETAIL 1/L2.







# GENERAL LANDSCAPE NOTES

NO EXCAVATION SHALL OCCUR IN CITY R.O.W. WITHOUT A R.O.W. PERMIT--CONTACT THE PUBLIC WORKS DEPARTMENT THE CONTRACTOR SHALL MARK ALL WATER LINES, SEWER LINES, AND TREE LOCATIONS PRIOR TO CALLING FOR ROW INSPECTION AND PERMIT. . THE LANDSCAPE INSTALLATION SHALL COMPLY WITH APPROVED LANDSCAPE DRAWINGS PRIOR TO FINAL ACCEPTANCE BY THE CITY AND ISSUANCE OF A CERTIFICATE OF OCCUPANCY. 4. WATER METERS, CLEANOUTS AND OTHER APPURTENANCES, SHALL BE ACCESSIBLE, ADJUSTED TO GRADE, CLEARLY MARKED WITH FLAGGING AND COMPLIANT WITH PUBLIC WORKS DEPARTMENT STANDARDS PRIOR TO CALLING FOR FINAL LANDSCAPE AND ROW INSPECTIONS.

### LANDSCAPE STANDARDS: . PLANTINGS AND LANDSCAPE ELEMENTS SHALL COMPLY WITH THE CITY'S ENGINEERING DESIGN STANDARDS, PUBLIC R.O.W. VISIBILITY

REQUIREMENTS. 2. UNLESS OTHERWISE SPECIFIED, TREES SHALL BE PLANTED NO LESS THAN 4' FROM CURBS, SIDEWALKS, UTILITY LINES, SCREENING WALLS AND OTHER STRUCTURES. THE CITY HAS FINAL APPROVAL FOR ALL TREE PLACEMENTS.

3. A MINIMUM THREE FEET (3') RADIUS AROUND A FIRE HYDRANT MUST REMAIN CLEAR OF LANDSCAPE PURSUANT TO THE FIRE CODE. 4. STREET TREES, WHERE REQUIRED, SHALL BE (10') MINIMUM FROM THE EDGE OF A STORM SEWER CURB INLET BOX AND THE EDGE OF THE ROOT BALL SHALL BE (4') MINIMUM FROM THE WATER METER. 5. THE AMERICAN STANDARD FOR NURSERY STOCK (ANSI Z60.1-2004) SPECIFICATIONS SHALL GOVERN PLANT QUALIFICATIONS, GRADES, AND

6. TREE PLANTING SHALL COMPLY WITH DETAILS HEREIN AND THE INTERNATIONAL SOCIETY OF ARBORICULTURE (ISA) STANDARDS.

7. A 2-3" LAYER OF MULCH SHALL BE PROVIDED AROUND THE BASE OF THE PLANTED TREE. THE MULCH SHALL BE PULLED BACK 4" FROM THE TRUNK OF 8. TREE PITS SHALL BE TESTED FOR WATER PERCOLATION. IF WATER DOES NOT DRAIN OUT OF TREE PIT WITHIN 24-HOURS, THE TREE SHALL BE MOVED

OR DRAINAGE SHALL BE PROVIDED. 9. ALL BEDS TO HAVE 3" OF COMPOSTED SOIL, LIVING EARTH TECHNOLOGY, OR APPROVED EQUAL TILLED AND TURNED TO A DEPTH OF 8" MINIMUM. 10. ALL PLANT BEDS SHALL BE TOP-DRESSED WITH A MINIMUM OF 3 INCHES OF HARDWOOD MULCH. 11. NATIVE SITE TOPSOIL IS TO BE PROTECTED FROM EROSION OR STOCKPILED. NATIVE SITE TOPSOIL SHALL BE LABORATORY TESTED BY AND ACCREDITED LABORATORY AND AMENDED PER SAID LABORATORY'S RECOMMENDATIONS.

# **IRRIGATION STANDARDS:**

ANY CHANGES TO THESE APPROVED IRRIGATION DRAWINGS SHALL BE AUTHORIZED BY THE CITY. . CONTACT DEVELOPMENT SERVICES FOR AN IRRIGATION PERMIT PRIOR TO INSTALLING THE IRRIGATION SYSTEM.

3. IRRIGATION OVER-SPRAY ON STREETS AND WALKS IS PROHIBITED. 4. MAINLINES, VALVES, OR CONTROL WIRES SHALL NOT BE LOCATED IN THE CITY'S ROW.

5. ET IRRIGATION CONTROLLERS SHALL BE PROGRAMMED AND ADJUSTED TO NOT EXCEED THE LANDSCAPE WATER ALLOWANCE (LWA) PRIOR TO APPROVAL OF LANDSCAPE INSTALLATION. 6. VALVES SHALL BE LOCATED A MINIMUM OF (3') AWAY FROM STORM SEWERS, AND SANITARY SEWER LINES AND 5 FEET FROM CITY FIRE HYDRANTS AND

7. THE BORE DEPTH UNDER STREETS, DRIVE AISLES, AND FIRE LANES SHALL PROVIDE (2') OF CLEARANCE (MINIMUM). 8. IRRIGATION HEADS THAT RUN PARALLEL AND NEAR PUBLIC WATER AND SANITARY SEWER LINES; SHALL BE FED FROM STUBBED LATERALS OR BULL-BEADS. A MINIMUM FIVE FOOT (5') SEPARATION IS REQUIRED BETWEEN IRRIGATION MAIN LINES AND LATERALS THAT RUN PARALLEL TO PUBLIC WATER AND SANITARY SEWER LINES. 9. NO VALVES, BACKFLOW PREVENTION ASSEMBLIES, QUICK COUPLERS ETC. SHALL BE LOCATED CLOSER THAN 10' FROM THE CURB AT STREET OR DRIVE INTERSECTION.

MAINTENANCE STANDARDS: THE OWNER SHALL BE RESPONSIBLE FOR THE ESTABLISHMENT, MAINTENANCE, AND VIGOR OF PLANT MATERIAL IN ACCORDANCE WITH THE DESIGN INTENT AND AS APPROPRIATE FOR THE SEASON OF THE YEAR.

2. LANDSCAPE AND OPEN AREAS SHALL BE FREE OF TRASH, LITTER AND WEEDS. 3. NO PLANT MATERIAL SHALL BE ALLOWED TO ENCROACH ON R.O.W., SIDEWALKS OR EASEMENTS TO THE EXTENT THAT VISION OR ROUTE OF TRAVEL FOR VEHICULAR, PEDESTRIAN, OR BICYCLE TRAFFIC IS IMPEDED. 4. TREE MAINTENANCE SHALL BE IN ACCORDANCE WITH THE STANDARDS OF THE INTERNATIONAL SOCIETY OF ARBORICULTURE.

5. TREE STAKING MATERIALS, IF USED, SHALL BE REMOVED AFTER (1) GROWING SEASON, NO MORE THAN (1) YEAR AFTER INSTALLATION (STEEL TREE STAKES, WIRES, AND HOSES ARE PROHIBITED).

# TREE PROTECTION NOTES

CONTACT DEVELOPMENT SERVICES FOR A TREE REMOVAL PERMIT PRIOR TO REMOVAL OR TRANSPLANTING OF ANY TREES. 2. ALL TREES WHICH ARE TO REMAIN ON SITE SHALL BE PROTECTED WITH A (4') TALL BRIGHTLY COLORED PLASTIC FENCE, OR SILT FENCE, PLACED AT THE DRIP LINE OF THE TREES.

3. PRIOR TO THE PRE-CONSTRUCTION MEETING OR OBTAINING A GRADING PERMIT, ALL TREE MARKINGS AND PROTECTIVE FENCING SHALL BE INSTALLED BY THE OWNER AND BE INSPECTED BY DEVELOPMENT SERVICES. 4. NO EQUIPMENT SHALL BE CLEANED, OR HARMFUL LIQUIDS DEPOSITED WITHIN THE LIMITS OF THE ROOT ZONE OF TREES WHICH REMAIN ON SITE. 5. NO SIGNS, WIRES, OR OTHER ATTACHMENTS SHALL BE ATTACHED TO ANY TREE TO REMAIN ON SITE.

VEHICULAR AND CONSTRUCTION EQUIPMENT SHALL NOT PARK OR DRIVE WITHIN THE LIMITS OF THE DRIP LINE. 7. GRADE CHANGES IN EXCESS OF 3 INCHES (CUT OR FILL) SHALL NOT BE ALLOWED WITHIN A ROOT ZONE, UNLESS ADEQUATE TREE PRESERVATION METHODS ARE APPROVED BY THE CITY.

8. NO TRENCHING SHALL BE ALLOWED WITHIN THE DRIP-LINE OF A TREE, UNLESS APPROVED BY THE CITY. 9. ALL REMOVED TREES SHALL BE CHIPPED AND USED FOR MULCH ON SITE OR HAULED OFF-SITE.

10. ALL TREE MAINTENANCE TECHNIQUES SHALL BE IN CONFORMANCE WITH INDUSTRY IDENTIFIED STANDARDS. IMPROPER OR MALICIOUS PRUNING TECHNIQUES ARE STRICTLY PROHIBITED.

# **APPROVED:**

Planning & Zoning Commission, Chairman

I hereby certify that the above and foregoing site plan for a development in the City of Rockwall, Texas, was approved by the Planning & Zoning Commission of the City of Rockwall on the [DAY] day of [MONTH], [YEAR].

WITNESS OUR HANDS, this DAY day of MONTH, YEAR.

TAPER PLANTING BED DOWN TO TOP OF EDGING

MULCH LAYER AS SPECIFIED

PLANTING MIX AS SPECIFIED

BENDA BOARD EDGING AS SPECIFIED PLASTIC EDGING STAKES @ 3'-0" O.C. MAX. WITH PLATED DECK SCREWS FOR ATTACHMENT, LOCATE ON

PLANTING SIDE OF EDGE

NOT TO SCALE

# LANDSCAPE DETAIL SADDLE STAR ESTATES SOUTH PHASE TWO A LOT CA-4 ~AMENITY CENTER~

Director of Planning and Zoning

BEING 0.782 ACERS SITUATED IN THE P.B. HARRISON SURVEY, A-97 CITY OF ROCKWALL, ROCKWALL COUNTY, TEXAS

**OWNER / DEVELOPER:** 

HINES 2200 ROSS AVENUE, SUITE 4200 DALLAS, TEXAS 75201 CONTACT: JOSE CAMPOS PH. (214) 882-1750

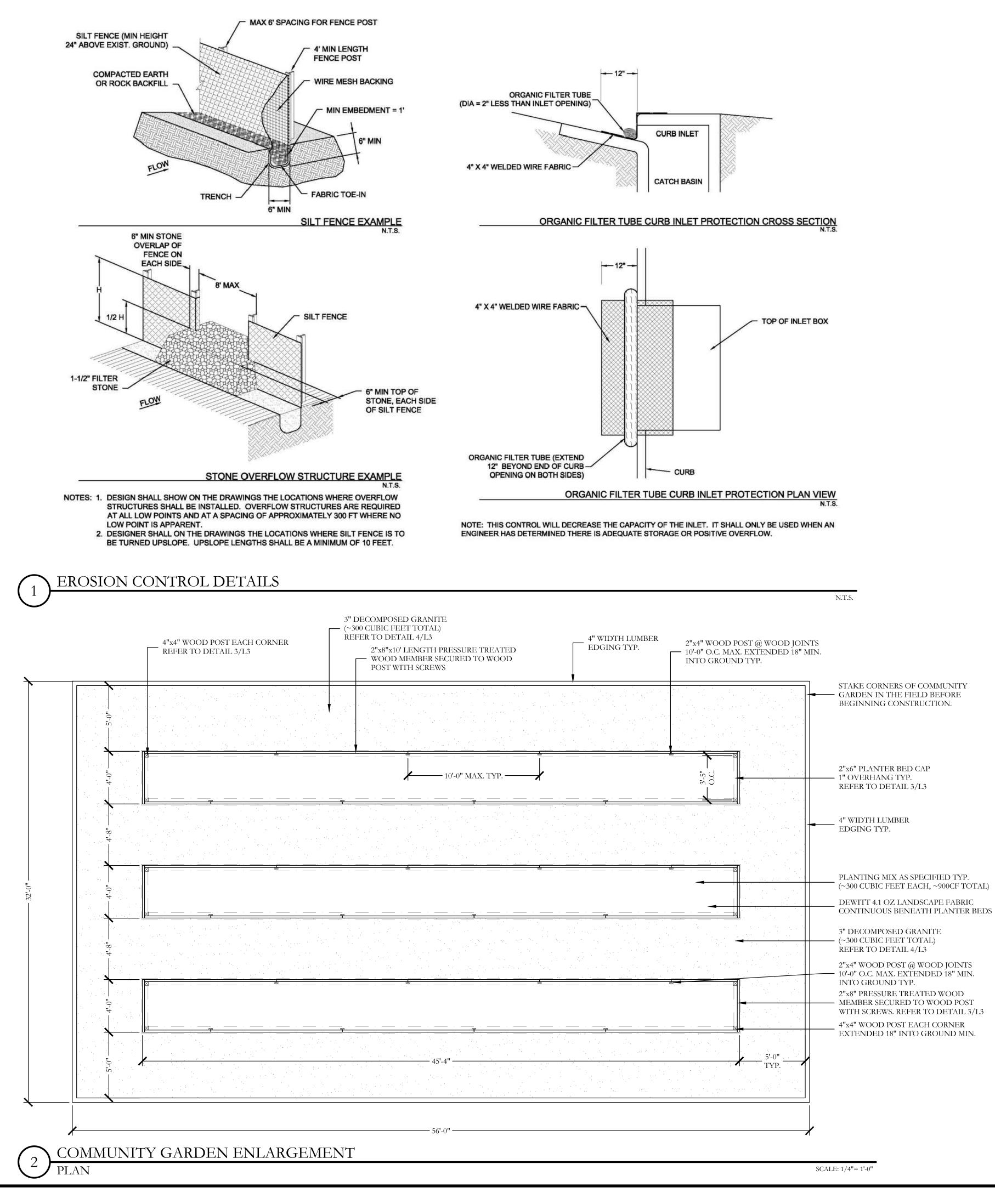
# LANDSCAPE ARCHITECT:

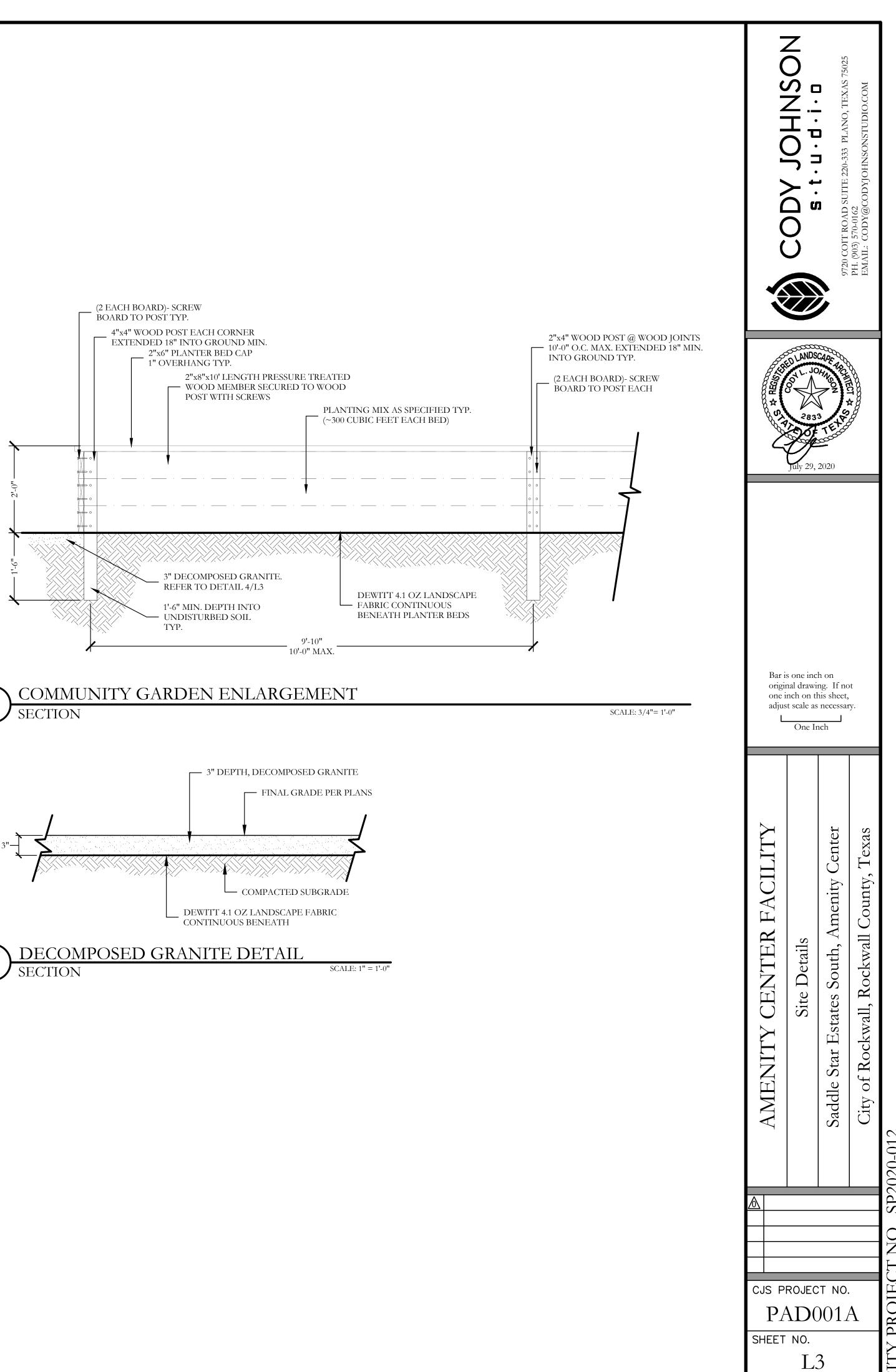
CODY JOHNSON STUDIO, LLC 9720 COIT ROAD, SUITE 220-333 PLANO, TEXAS 75025 PH. (903) 570-0162 CONTACT: CODY JOHNSON, RLA, ASLA, LI EMAIL: CODY@CODYJOHNSONSTUDIO.COM

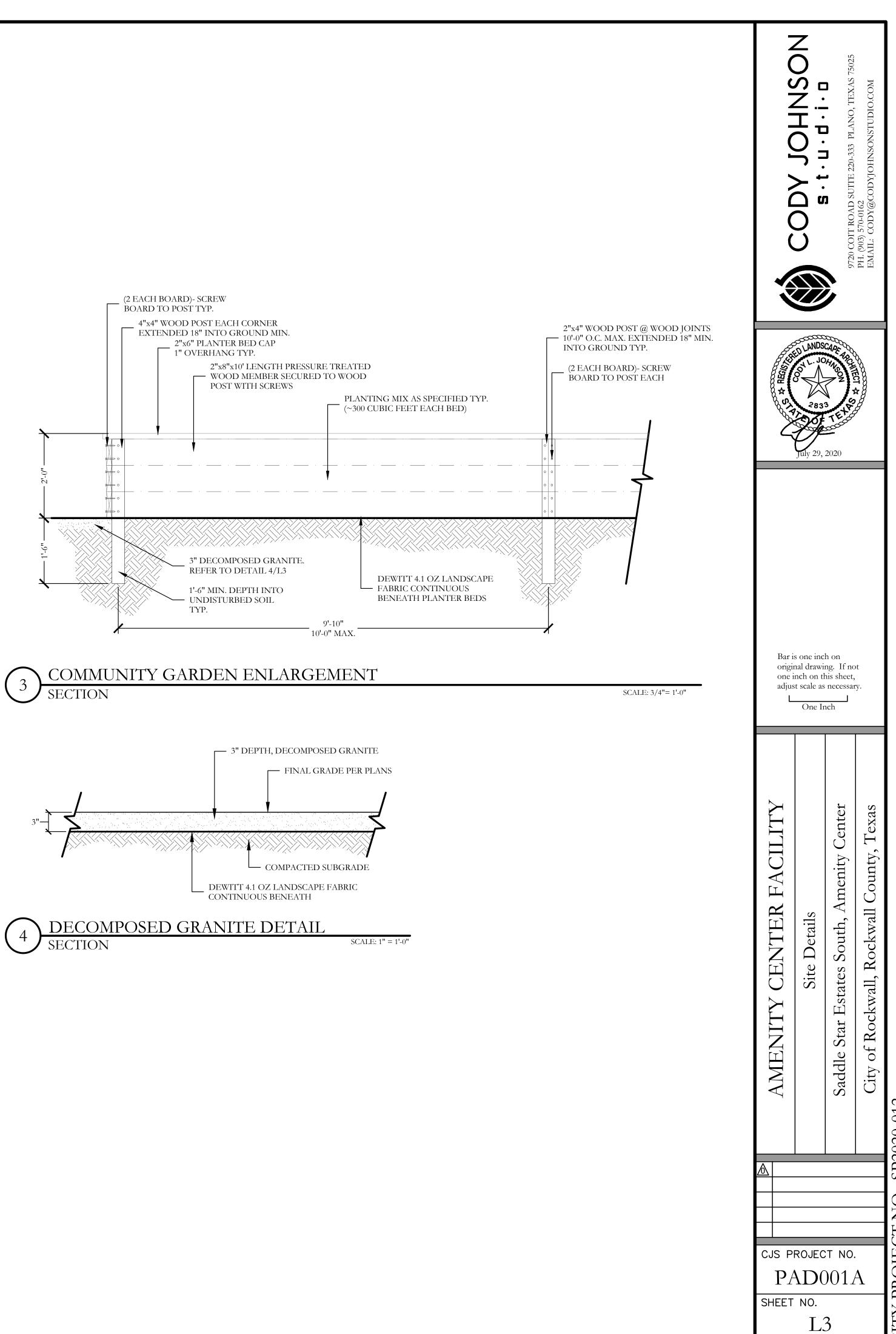


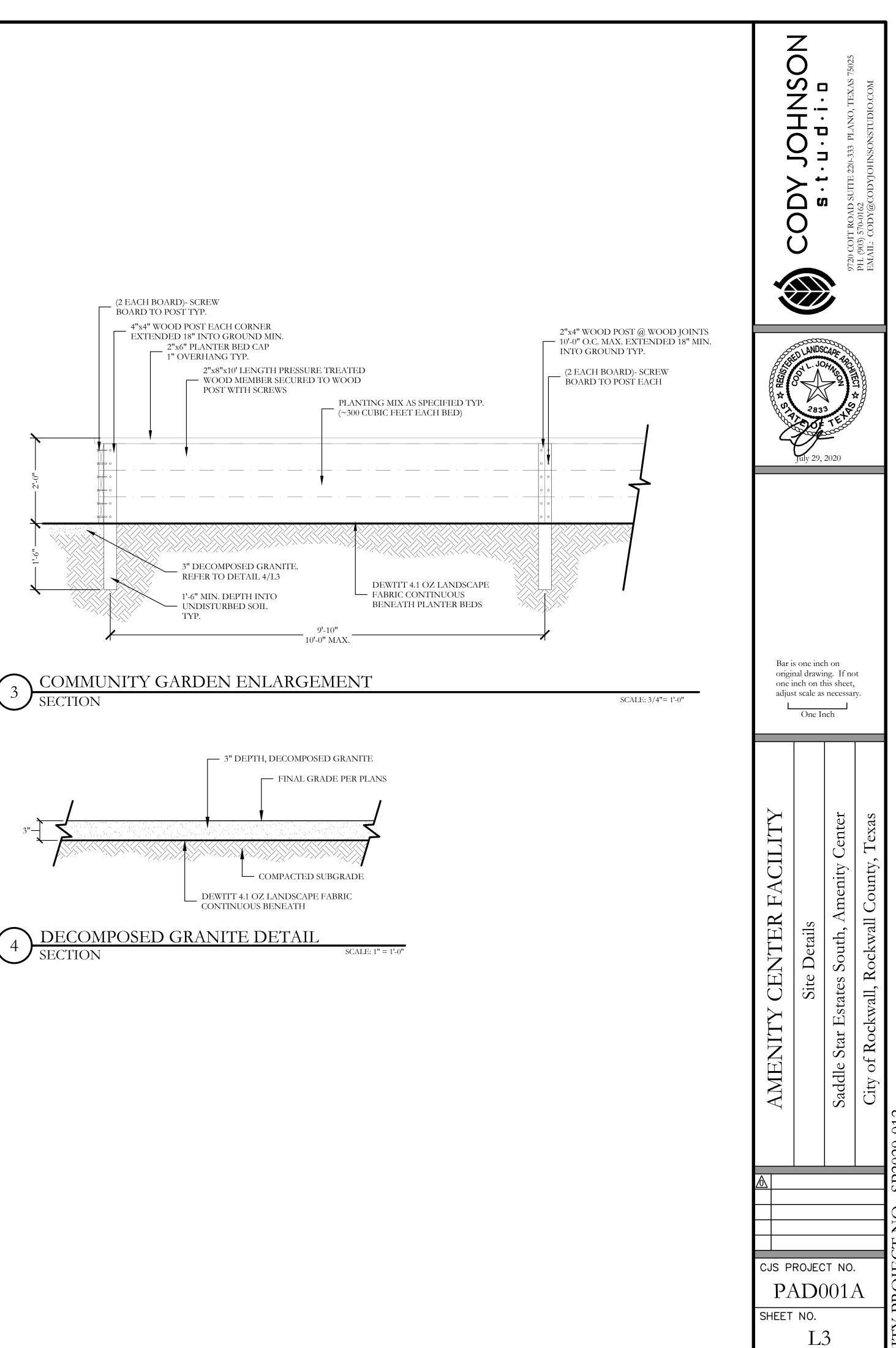
SUBMITTAL DATE: June 29, 2020

LS2 of 2

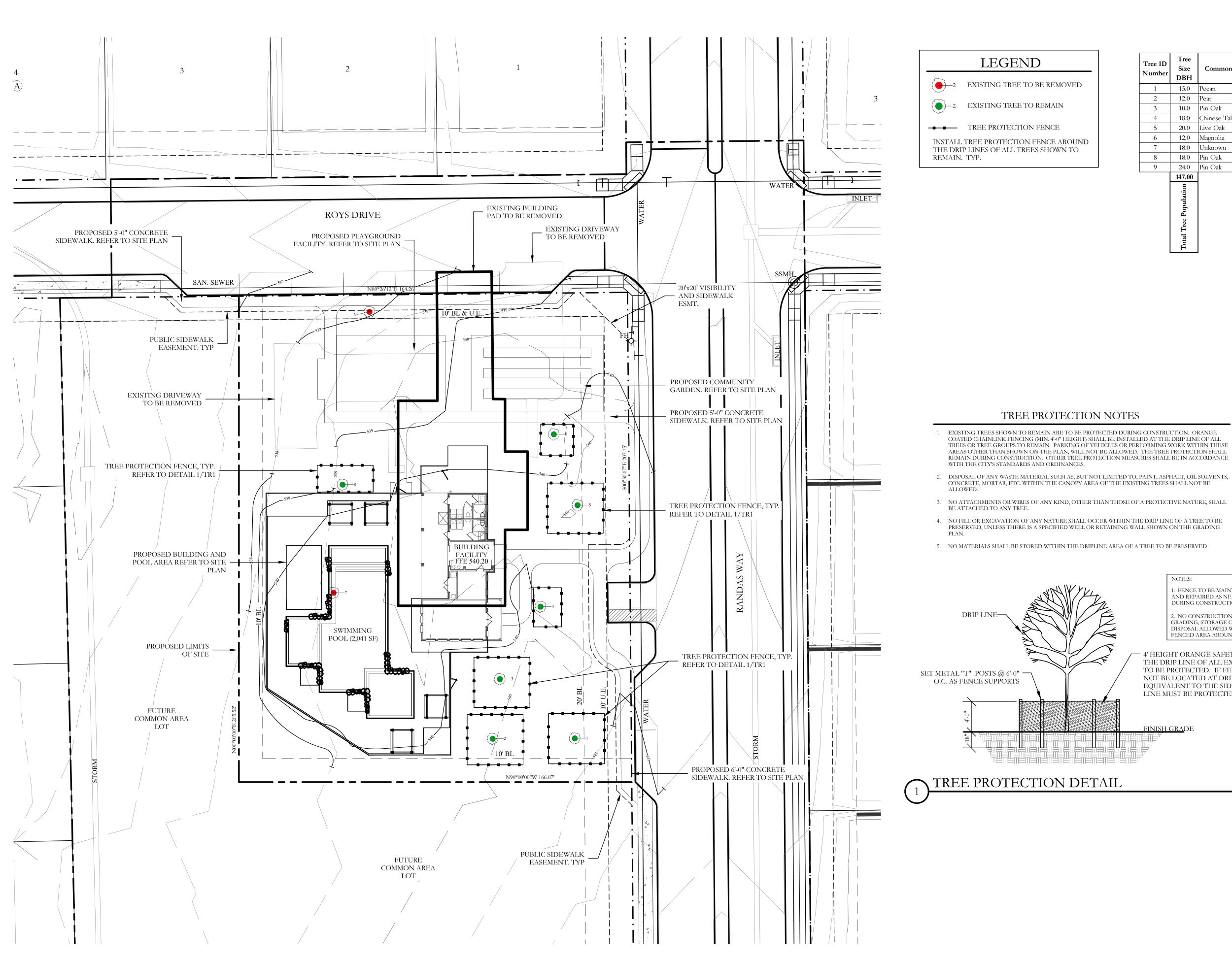








 $\mathcal{O}$ PRC



Tree ID Number	Tree Size DBH	Common Name	Scientific Name	Condition of Tree	Remove or Remain	Tree Location	Credit Ratio	Negative Mitigation Credit	Positive Mitigation Credit
1	15.0	Pecan	Carya illinoinensis	Healthy	Remain	Lot	1	0.00	15.00
2	12.0	Pear	Pyrus calleryana	Healthy	Remain	Lot	1	0.00	12.00
3	10.0	Pin Oak	Quercus palustris	Healthy	Remain	Lot	1	0.00	10.00
4	18.0	Chinese Tallow	Triadica sebifera	Healthy	Remain	Lot	1	0.00	18.00
5	20.0	Live Oak	Quercus virginiana	Healthy	Remain	Lot	1	0.00	20.00
6	12.0	Magnolia	Magnolia grandiflora	Healthy	Remain	Lot	1	0.00	12.00
7	18.0	Unknown	Unknown	Damaged	Remove	Lot	1	18.00	0.0
8	18.0	Pin Oak	Quercus palustris	Healthy	Remain	Lot	1	0.00	18.00
9	24.0	Pin Oak	Quercus palustris	Damaged	Remove	Easement	1	24.00	0.0
	147.00							42.00	105.00
	Total Tree Population							Total Negative Mitigation Credits, caliper inches	Total Positive Mitigation Credits, caliper inches
								l Positive ts (cal. In.)	<u>63.00</u>

# LOT CA-4 SITE INFORMATION

ZONING: PROPOSED USE: LAND AREA:

BUILDING AREA: BUILDING HEIGHT: FLOOR TO AREA: LOT COVERAGE:

1,909.00 SF 21'-0" (1 STORY) 0.00057:1 [1,909/34,078] 0.056%

PRIVATE RECREATION CENTER

34,078.00 S.F. OR 0.782 ACRES

PARKING REQUIRED: 10 SPACES

PD-79

PARKING PROVIDED: 10 TOTAL (WITH 1 HANDICAP)

HANDICAP PARKING IS PROVIDED IN ACCORDANCE WITH ADA STANDARDS

PROPOSED IMPERVIOUS COVERAGE: 11,515.50 SF PROPOSED IMPERVIOUS RATIO: 0.3379 OR 33.79%

# **APPROVED:**

Planning & Zoning Commission, Chairman

I hereby certify that the above and foregoing site plan for a development in the City of Rockwall, Texas, was approved by the Planning & Zoning Commission of the City of Rockwall on the [DAY] day of [MONTH], [YEAR].

WITNESS OUR HANDS, this [DAY] day of [MONTH], [YEAR].

# TREESCAPE PLAN SADDLE STAR ESTATES SOUTH PHASE TWO A LOT CA-4 ~AMENITY CENTER~

Director of Planning and Zoning

BEING 0.782 ACERS SITUATED IN THE P.B. HARRISON SURVEY, A-97 CITY OF ROCKWALL, ROCKWALL COUNTY, TEXAS

**OWNER / DEVELOPER:** 

HINES 2200 ROSS AVENUE, SUITE 4200 DALLAS, TEXAS 75201 CONTACT: JOSE CAMPOS PH. (214) 882-1750

# LANDSCAPE ARCHITECT:

CODY JOHNSON STUDIO, LLC 9720 COIT ROAD, SUITE 220-333 PLANO, TEXAS 75025 PH. (903) 570-0162 CONTACT: CODY JOHNSON, RLA, ASLA, LI EMAIL: CODY@CODYJOHNSONSTUDIO.COM

SUBMITTAL DATE: July 29, 2020

# NOTES:

1. FENCE TO BE MAINTAINED AND REPAIRED AS NEEDED DURING CONSTRUCTION.

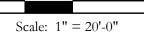
2. NO CONSTRUCTION TRAFFIC, GRADING, STORAGE OR WASTE DISPOSAL ALLOWED WITHIN THE FENCED AREA AROUND TREES.

- 4' HEIGHT ORANGE SAFETY FENCING AT THE DRIP LINE OF ALL EXISTING TREES TO BE PROTECTED. IF FENCING CAN NOT BE LOCATED AT DRIP LINE AREA, EQUIVALENT TO THE SIDE OF THE DRIP LINE MUST BE PROTECTED.

FINISH GRADE

NOT TO SCALE









TR1 of 1

b.o       b
$\begin{array}{c c c c c c c c c c c c c c c c c c c $
b.0       b.0       b.0       b.1       b.2       b.8       b.7       b.8       b
$\begin{array}{c ccccccccccccccccccccccccccccccccccc$
b.0     b.0     b.1
$\begin{array}{c c c c c c c c c c c c c c c c c c c $
b.0     b.0     b.0     b.1     b.1     b.2     b.3     b.9     c     1.8     2.0     2.8     2.9     1.3     b.9     b.6     b.4     b.2     b.1     b.1     b.0     b.0     b.0     b.0
$\begin{array}{c c c c c c c c c c c c c c c c c c c $
b.0     b.0     b.0     b.0     b.0     b.1     b.2     b.6     b.0     b.2     b.1     b.0
b.0       b
<u> </u>
to       to <th< th=""></th<>

Luminair	e Schedu	le					
Symbol	Qty	Label	LLF	Description	Lum. Watts	Lumens/Lamp	Lum. Lumens
	3	SA4	0.900	Gardco - ECF-S-32L-1A-NW-G2-4-HIS	105.6	N.A.	10003
$\bullet$	7	WP	0.900	Komee - KMWP-45-40-FC	46.2	4520.8	4523

Calculation Summary							
Label	CalcType	Units	Avg	Max	Min	Avg/Min	Max/Min
Overall	Illuminance	Fc	0.34	10.8	0.0	N.A.	N.A.
Lap Pool	Illuminance	Fc	0.14	0.4	0.0	N.A.	N.A.
Pool	Illuminance	Fc	3.43	10.8	1.3	2.64	8.31

# NOTES

1. Calc at grade level 2. Mounting Type SA = on a 16' pole on a 2.5' base

LOT CA-4 SITE INFO	DRMATION
ZONING:	PD-79
PROPOSED USE:	PRIVATE RECREATI
LAND AREA:	34,078.00 S.F. OR 0.782
BUILDING AREA:	1,909.00 SF
BUILDING HEIGHT:	21'-0" (1 STORY)
FLOOR TO AREA:	0.00057:1 [1,909/34,078
LOT COVERAGE:	0.056%
PARKING REQUIRED:	10 SPACES
PARKING PROVIDED:	10 TOTAL (WITH 1 H

HANDICAP PARKING IS PROVIDED IN ACCORDANCE WITH ADA STANDARDS

PROPOSED IMPERVIOUS COVERAGE: 11,515.50 SF PROPOSED IMPERVIOUS RATIO: 0.3379 OR 33.79%

**APPROVED:** 

TION CENTER

82 ACRES

78]

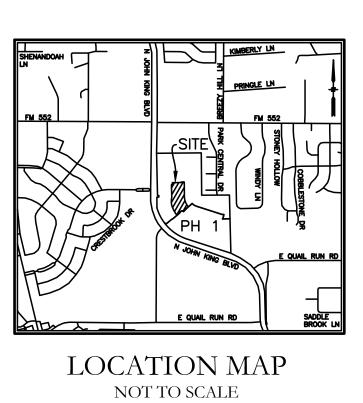
HANDICAP)

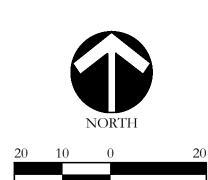
I hereby certify that the above and foregoing site plan for a development in the City of Rockwall, Texas, was approved by the Planning & Zoning Commission of the City of Rockwall on the [DAY] day of [MONTH], [YEAR].

WITNESS OUR HANDS, this [DAY] day of [MONTH], [YEAR].


Planning & Zoning Commission, Chairman

Director of Planning and Zoning





Scale: 1" = 20'-0"



# PHOTOMETRIC PLAN SADDLE STAR ESTATES SOUTH PHASE TWO A LOT CA-4 ~AMENITY CENTER~

BEING 0.782 ACERS SITUATED IN THE P.B. HARRISON SURVEY, A-97 CITY OF ROCKWALL, ROCKWALL COUNTY, TEXAS

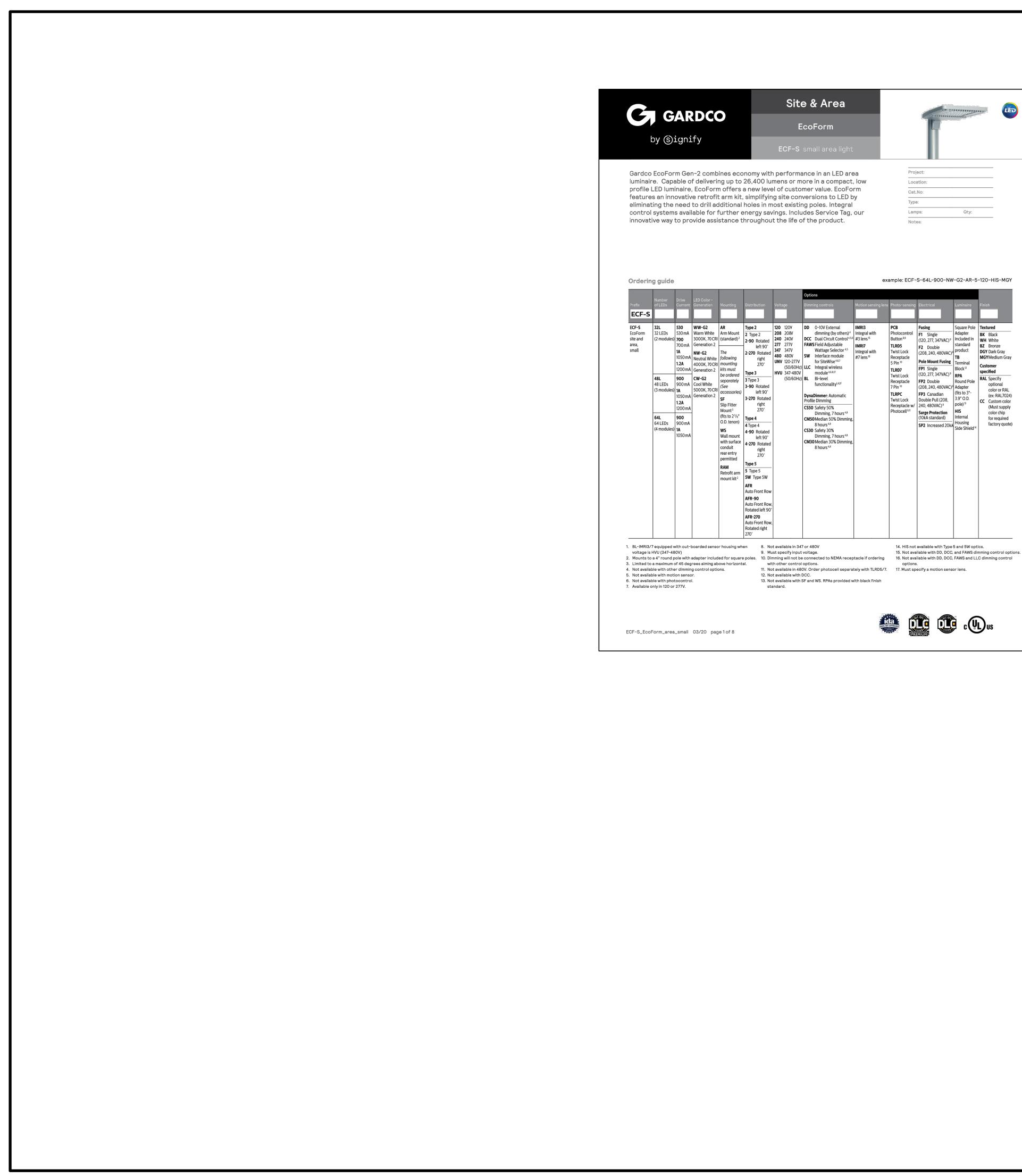
**OWNER / DEVELOPER:** 

HINES 2200 ROSS AVENUE, SUITE 4200 DALLAS, TEXAS 75201 CONTACT: JOSE CAMPOS PH. (214) 882-1750

# LANDSCAPE ARCHITECT:

CODY JOHNSON STUDIO, LLC 9720 COIT ROAD, SUITE 220-333 PLANO, TEXAS 75025 PH. (903) 570-0162 CONTACT: CODY JOHNSON, RLA, ASLA, LI EMAIL: CODY@CODYJOHNSONSTUDIO.COM

SUBMITTAL DATE: July 28, 2020







# **WP** series

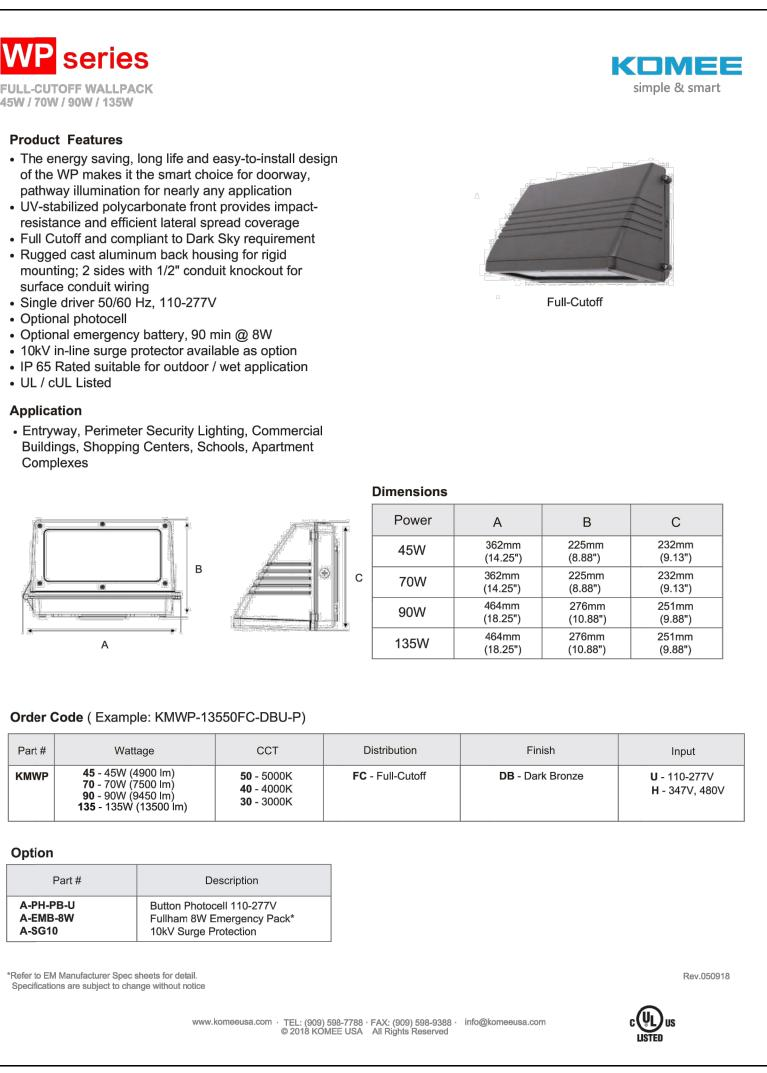
FULL-CUTOFF WALLPACK

# **Product Features**

- of the WP makes it the smart choice for doorway, pathway illumination for nearly any application UV-stabilized polycarbonate front provides impact-
- Full Cutoff and compliant to Dark Sky requirement Rugged cast aluminum back housing for rigid
- surface conduit wiring
- Optional emergency battery, 90 min @ 8W

- Application

 Entryway, Perimeter Security Lighting, Commercial Buildings, Shopping Centers, Schools, Apartment




Order Code (Example: KMWP-13550FC-DBU-P)

Part #	Watt	age	ССТ	
кмwp	<b>45</b> - 45W (4 <b>70</b> - 70W (7 <b>90</b> - 90W (9 <b>135</b> - 135W (	500 lm) 450 lm)	50 - 5000K 40 - 4000K 30 - 3000K	
I	Part #	De	escription	
A-PH-P	B-U	Button Photoc	110-277\/	_

	5

\*Refer to EM Manufacturer Spec sheets for detail.



# PHOTOMETRIC PLAN SADDLE STAR ESTATES SOUTH PHASE TWO A LOT CA-4 ~AMENITY CENTER~

BEING 0.782 ACERS SITUATED IN THE P.B. HARRISON SURVEY, A-97 CITY OF ROCKWALL, ROCKWALL COUNTY, TEXAS

# **OWNER / DEVELOPER:**

HINES 2200 ROSS AVENUE, SUITE 4200 DALLAS, TEXAS 75201 CONTACT: JOSE CAMPOS PH. (214) 882-1750

# LANDSCAPE ARCHITECT:

CODY JOHNSON STUDIO, LLC 9720 COIT ROAD, SUITE 220-333 PLANO, TEXAS 75025 PH. (903) 570-0162 CONTACT: CODY JOHNSON, RLA, ASLA, LI EMAIL: CODY@CODYJOHNSONSTUDIO.COM

# **APPROVED:**

I hereby certify that the above and foregoing site plan for a development in the City of Rockwall, Texas, was approved by the Planning & Zoning Commission of the City of Rockwall on the [DAY] day of [MONTH], [YEAR].

WITNESS OUR HANDS, this [DAY] day of [MONTH], [YEAR].

Director of Planning and Zoning

SUBMITTAL DATE: July 28, 2020



# CITY OF ROCKWALL

PLANNING AND ZONING COMMISSION CASE MEMO

PLANNING AND ZONING DEPARTMENT 385 S. GOLIAD STREET • ROCKWALL, TX 75087 PHONE: (972) 771-7745 • EMAIL: PLANNING@ROCKWALL.COM

TO:	Planning and Zoning Commission
DATE:	August 11, 2020
APPLICANT:	Jimmy McClintock; Hwy 66 Properties, LP
CASE NUMBER:	SP2020-017; Site Plan for an Office Building at 407 W. Washington Street

# <u>SUMMARY</u>

Discuss and consider a request by Jimmy McClintock of HWY 66 Properties, LP for the approval of a <u>Site Plan</u> for an office building on a 0.28-acre parcel of land identified as Lot 2-R, Block A, Washington Place Addition, City of Rockwall, Rockwall County, Texas, zoned Downtown (DT) District, addressed as 407 W. Washington Street, and take any action necessary.

# BACKGROUND

The subject property was annexed prior to 1959, is zoned Downtown (DT) District, is situated within the SH-66 Overlay (SH-66 OV) District, and is considered to be a part of one of the original areas of the City of Rockwall. As a note, on January 14, 2020, the Planning and Zoning Commission approved a site plan [*i.e. SP2019-044*] for the adjacent property at 409 W. Washington Street for the applicant that proposed a ~16,502 SF office building. The applicants' intent is to provide a building that will stylistically compliment this adjacent office building when constructed.

# <u>PURPOSE</u>

The applicant has submitted a request for approval of a site plan for an office building on the subject property. The proposed two (2) story office building will be a  $\sim$ 4,440 SF and will be clad with brick and cast stone accents, and will utilize a flat roof system, which is typical of the existing buildings within the Downtown (DT) District.

## ADJACENT LAND USES AND ACCESS

The subject property is located at 407 W. Washington Street. The land uses adjacent to the subject property are as follows:

- <u>North</u>: Directly north of the property is W. Washington Street, which is identified as a *P3U* (*principle arterial, three [3]-lane, undivided roadway*) on the City's Master Thoroughfare Plan. Following this, there is a vacant tract of land and W. Rusk Street, which is identified as a *P3U* (*principle arterial, three [3]-lane, undivided roadway*) on the City's Master Thoroughfare Plan. Beyond this, there are several single-family homes. These areas are zoned Downtown (DT) and Single-Family 7 (SF-7) District.
- <u>South</u>: Directly south of the subject property, there is a cemetery that is owned by the City of Rockwall. Following this, there are two (2) single-family residential subdivisions (*i.e. Stonebridge Meadows, Phases 4, 3, & 2; and Ridgeview Subdivisions*) and a condominium complex (*i.e. Bent Tree Condominiums*). These areas are zoned Cemetery (CEM), Single-Family 7 (SF-7) and Multi-Family 14 (MF-14) Districts.
- <u>East</u>: Directly east of the subject property, there is a vacant tract of land, a real estate office (*i.e. Gold Key Realty*), and a daycare facility (*i.e. Marigold Learning Academy*). Following this, there several vacant tracts of land, a city-owned parking lot, and N. Goliad Street, which is identified as a *P3U* (*principle arterial, three [3]-lane, undivided roadway*) on the City's Master Thoroughfare Plan.
- <u>West</u>: Directly west of the subject property, is 409 W Washington Street, which is has an approved site plan for an office building followed by a single-family home and a City-owned cemetery. Following this, there is a daycare facility

(*i.e. Children's Park Day Care*), a vacant tract of land, an office building, and a veterinary hospital (*i.e. Avery Veterinary Clinic*). Beyond this, there is a retail store with gasoline sales (*i.e. Shell*), a single-family residential subdivision (*i.e. Stonebridge Meadows, Phases 4 & 5*) and S. Lakeshore Drive, which is identified as a *Minor Collector* on the City's Master Thoroughfare Plan. These areas are zoned Downtown (DT), Cemetery (CEM), General Retail (GR), Single-Family 7 (SF-7), and Single-Family 10 (SF-10) Districts.

# DENSITY AND DIMENSIONAL REQUIREMENTS

According to Section 1, *Land Use Schedule*, of Article 04, *Permissible Uses*, of the Unified Development Code (UDC) the proposed office building is permitted by-right in the Downtown (DT) District. The submitted site plan, landscape plan, treescape plan, photometric plan, and building elevations generally conform to the technical requirements contained within the UDC for a property located within the Downtown (DT) District. A summary of the density and dimensional requirements for the subject property are as follows:

Ordinance Provisions	Zoning District Standards	Conformance to the Standards
Building Height	Min. 2 Stories; Max. 4 Stories	x=2 Stories; In Conformance
Minimum Front Yard Setback	24-Feet	x=24-Feet; In Conformance
Pedestrian Walkway Width	10-Feet	x=10-Feet; In Conformance
Minimum Masonry Requirement	100% Brick	x=100%; In Conformance
Minimum Number of Parking Spaces	14 Spaces	x=14 Spaces; In Conformance
Bicycle Parking Spaces	2 Spaces	x=2 Spaces; In Conformance

# TREESCAPE PLAN

The treescape plan provided by the applicant indicates a total of 67-caliper inches to be removed from the site and the provision of one (1), six (6) inch caliper tree that counts towards the mitigation total with the proposed development. This will leave a mitigation balance due of 61-caliper inches. According to Section 05(F), of Article 09, *Tree Preservation*, of the Unified Development Code (UDC), the applicant may satisfy the tree mitigation balance by: [1] paying into the tree fund, [2] planting trees on site, and/or [3] providing the trees to the Parks and Recreation Department. In this case, the applicant has indicated their intention is to provide 20% of the mitigation balance to the City's Tree Fund totaling \$1,340.00 (i.e. 67" x 20% = 13.4" x \$100 = \$1,340.00) and providing the remaining balance of 48-inches to satisfy the mitigation balance. This has been added as a condition of approval.

# CONFORMANCE WITH THE CITY'S CODES

The proposed office building conforms to the requirements stipulated in Subsection 04.07, *Downtown (DT) District*, of Article 05, *District Development Standards*, of the Unified Development Code (UDC) as follows:

- (1) *Function/Land Use.* Retail, personal service, residential, and office uses shall be allowed throughout the district. In this case, the proposed use is an office building and conforms to this requirement.
- (2) <u>Block Face.</u> Building walls should be continuous along block faces to create a strong edge to the street and contribute to creating and attractive and active pedestrian environment. In this case, the building utilizes a design that will be complementary to the adjacent property which will have an appearance of two (2) buildings with a continuous block face. The proposed office building will also utilize contrasting brick patterns/colors that blend with the surrounding downtown theme.
- (3) <u>Building Form.</u> Buildings shall be designed and constructed in a tri-partite architecture so that they have a distinct base, middle, and top. The proposed building elevations appear to conform to this requirement.
- (4) <u>External Facade Materials.</u> Ground floor exterior walls, excluding windows and doors, shall be constructed of 100% brick. The applicant is proposing to utilize 100% brick.
- (5) <u>Color.</u> The dominant color of all buildings shall be muted shades of warm grey, red, green, beige, or brown. Black, gold, and stark white shall not be used except as an accent color. The submitted building elevations indicate that the brick will be brown and conform to the district standards.
- (6) <u>Non-Residential at Grade</u>. The ground floor entry must be located at the approximate elevation of the adjacent sidewalk. All of the proposed entryways conform to this requirement.

# CONFORMANCE WITH OURHOMETOWN VISION 2040 COMPREHENSIVE PLAN

The Future Land Use Plan adopted with the OurHometown Vision 2040 Comprehensive Plan, indicates that the subject property is located within the Downtown District and is designated for <u>Downtown (DT)</u> land uses. The Downtown District is considered to be the cultural heart of the community and embodies the small-town atmosphere that is characteristic of the City of Rockwall. Being the original town area, this district is significantly developed and contains the City's oldest residential and commercial buildings. It is expected that the Downtown District will continue to prosper through investments in appropriate infill development and adaptive reuse of existing structures. New development in this area should be held to a higher level of scrutiny than other areas of the City to ensure that the district retains its small-town character. The <u>Downtown (DT)</u> land use designation should include a combination of land uses that are complementary to the existing development pattern and are intended to add the attractive, pedestrian-oriented environment of Rockwall's historic downtown. In addition, this area is the historic core of the City and should continue to be a symbol of community life in Rockwall. Primary land uses. In this case, the proposed office building is considered to be a primary use within the Downtown District and appears to be in conformance with the policies and goals contained in the Comprehensive Plan.

# ARCHITECTURAL REVIEW BOARD (ARB):

On July 28, 2020, the Architectural Review Board (ARB) reviewed the proposed building elevations and recommended that the applicant not incorporate a stone wainscot, rather use the white washed brick to meet the Downtown (DT) District's requirement of 100% brick. Additionally, the ARB recommended the columns on the front elevation be square and constructed with the white washed brick. They also recommended that the square ornamental emblems be changed to round emblems to provide more interest. The ARB will review the revisions at the <u>August 11, 2020</u> meeting and forward a recommendation to the Planning and Zoning Commission.

# CONDITIONS OF APPROVAL

If the Planning and Zoning Commission chooses to approve of the applicant's request for a site plan for an office building, then staff would propose the following conditions of approval:

- (1) All comments provided by the Planning, Engineering, and Fire Department must be addressed prior to the submittal of a building permit; and,
- (2) The applicant will be required to satisfy the outstanding balance of 48-inches of tree mitigation prior to the issuance of a building permit; and
- (3) Any construction resulting from the approval of this site plan shall conform to the requirements set forth by the Unified Development Code (UDC), the International Building Code (IBC), the Rockwall Municipal Code of Ordinances, city adopted engineering and fire codes and with all other applicable regulatory requirements administered and/or enforced by the state and federal government.

	<b>DEVELOPMENT APPLICA</b> City of Rockwall Planning and Zoning Departmen 385 S. Goliad Street Rockwall, Texas 75087		PLANN <u>NOTE:</u> CITY U SIGNEL DIRECT		ON IS NOT CON	SP2620-0 INSIDERED ACCEPTER R AND CITY ENGINE	D BY THE
Please check the app Platting Application	propriate box below to indicate the type of deve n Fees:			ELECT ONLY	ONE BOX]:		
<ul> <li>[ ] Master Plat (\$1</li> <li>[ ] Preliminary Pla</li> <li>[ ] Final Plat (\$300.00</li> <li>[ ] Amending or M</li> <li>[ ] Plat Reinstatem</li> <li>Site Plan Application</li> <li>[ ] Site Plan (\$250.</li> <li>[ ] Amended Site F</li> </ul>	00.00 + \$15.00 Acre) <sup>1</sup> t (\$200.00 + \$15.00 Acre) <sup>1</sup> 0.00 + \$20.00 Acre) <sup>1</sup> 0 + \$20.00 Acre) <sup>1</sup> linor Plat (\$150.00) ment Request (\$100.00)	[ ] Zonii [ ] Spec [ ] PD D Other AJ [ ] Tree [ ] Varia Notes: <sup>1</sup> : In deter	ng Char ific Use pevelop Remov ance Re mining t	nge (\$200.00 + Permit (\$200 ment Plans (\$ <b>ion Fees:</b> ral (\$75.00) quest (\$100.0 he fee, please us	.00 + \$15.00 200.00 + \$15 0) se the exact acr	Acre) 1	
Address	407 Washington St						
Subdivision	Washington Place			Lot	2-R	Block	Α
General Location	On Washington St west of downtown of	on south sid	de	CAD	ID 55229		
ZONING, SITE PL	AN AND PLATTING INFORMATION [PLEAS	E PRINT]					
Current Zoning	Downtown	Current	t Use	land			
Proposed Zoning	Downtown	Proposed	l Use	office / r	retail		
Acreage	.28 Lots [Current]			Lo	ts [Propose	d]	

[X] <u>SITE PLANS AND PLATS</u>: By checking this box you acknowledge that due to the passage of <u>HB3167</u> the City no longer has flexibility with regard to its approval process, and failure to address any of staff's comments by the date provided on the Development Calendar will result in the denial of your case.

# OWNER/APPLICANT/AGENT INFORMATION [PLEASE PRINT/CHECK THE PRIMARY CONTACT/ORIGINAL SIGNATURES ARE REQUIRED]

[X] Owner	Hwy 66 Properties LP	[ ] Applicant	
Contact Person	Jimmy McClintock	Contact Person	
Address	3021 Ridge Road PMB 144	Address	
City, State & Zip	Rockwall TX 75032	City, State & Zip	
Phone	972-983-2222	Phone	
E-Mail	Imgc.rw@gmail.com	E-Mail	

### NOTARY VERIFICATION [REQUIRED]

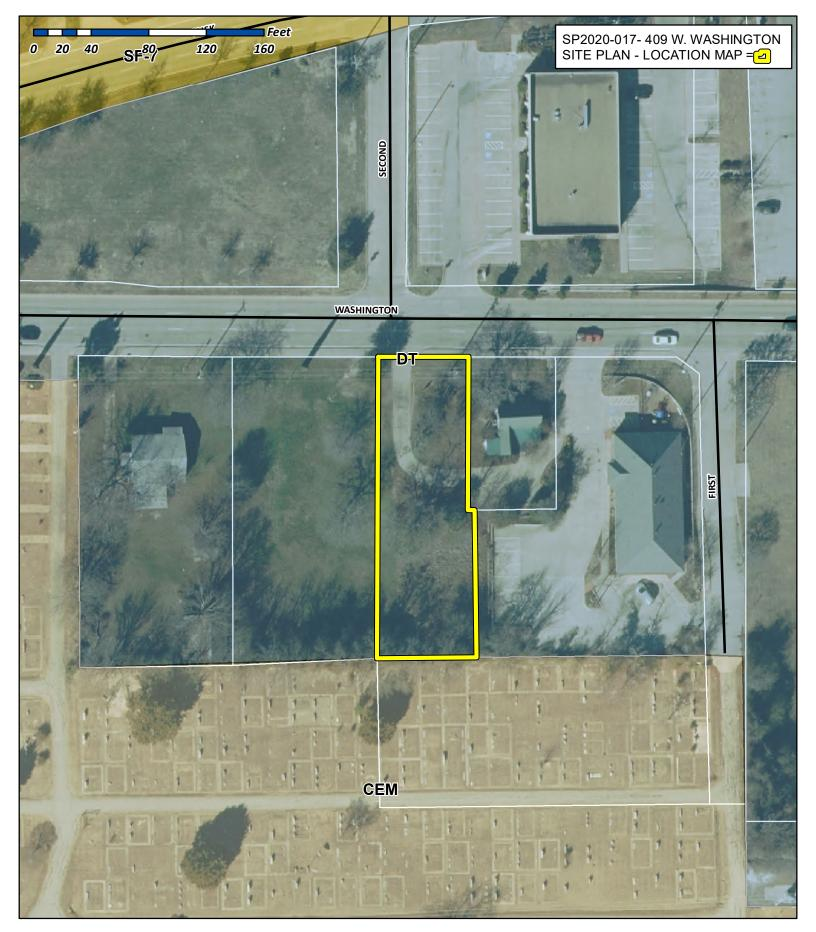
Jimmy McClintock

[Owner] the undersigned, who stated the information on

Before me, the undersigned authority, on this day personally appeared . this application to be true and certified the following:

· · · · · · · · · · · · · · · · · · ·	
"I hereby certify that I am the owner for the purpose of this application; all ir	information submitted herein is true and correct; and the application fee of \$ $\underline{\mathcal{KGO}}_{}$ , to
cover the cost of this application, has been paid to the City of Rockwall on th	his the $\Box$ day of $\Box$ $\Box$ $\Box$ $\Box$ $\Box$ , 20 $\angle O$ . By signing this application, I agree
that the City of Rockwall (i.e. "City") is authorized and permitted to provide	de information contained within this application to the public. The City is also authorized and
permitted to reproduce any copyrighted information submitted in conjunction	ion with this application, if such reproduction is associated or in response to a request for public
information."	

Given under my hand and seal of office on this the $16$ day of $900$ , $2020$ .	REBECCA LYNN WOODARD Notary ID #131651014
A.M.M.	My Commission Expires July 23, 2022
Owner's Signature	
Notary Public in and for the State of Texas	My Commission Expires

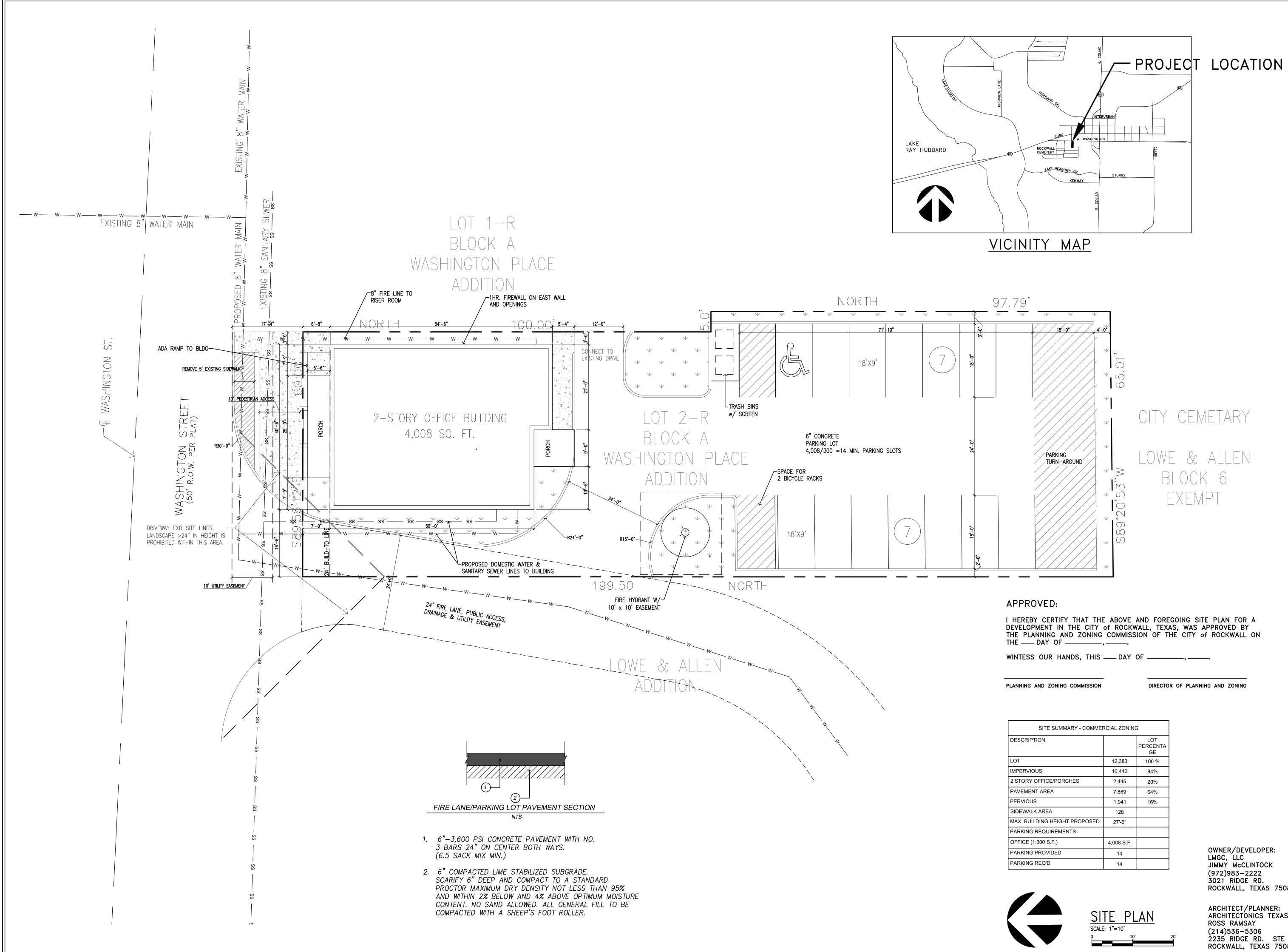


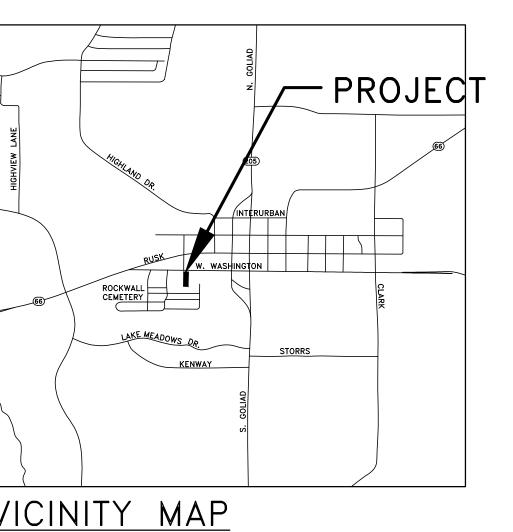


# City of Rockwall

Planning & Zoning Department 385 S. Goliad Street Rockwall, Texas 75032 (P): (972) 771-7745 (W): www.rockwall.com The City of Rockwall GIS maps are continually under development and therefore subject to change without notice. While we endeavor to provide timely and accurate information, we make no guarantees. The City of Rockwall makes no warranty, express or implied, including warranties of merchantability and fitness for a particular purpose. Use of the information is the sole responsibility of the user.








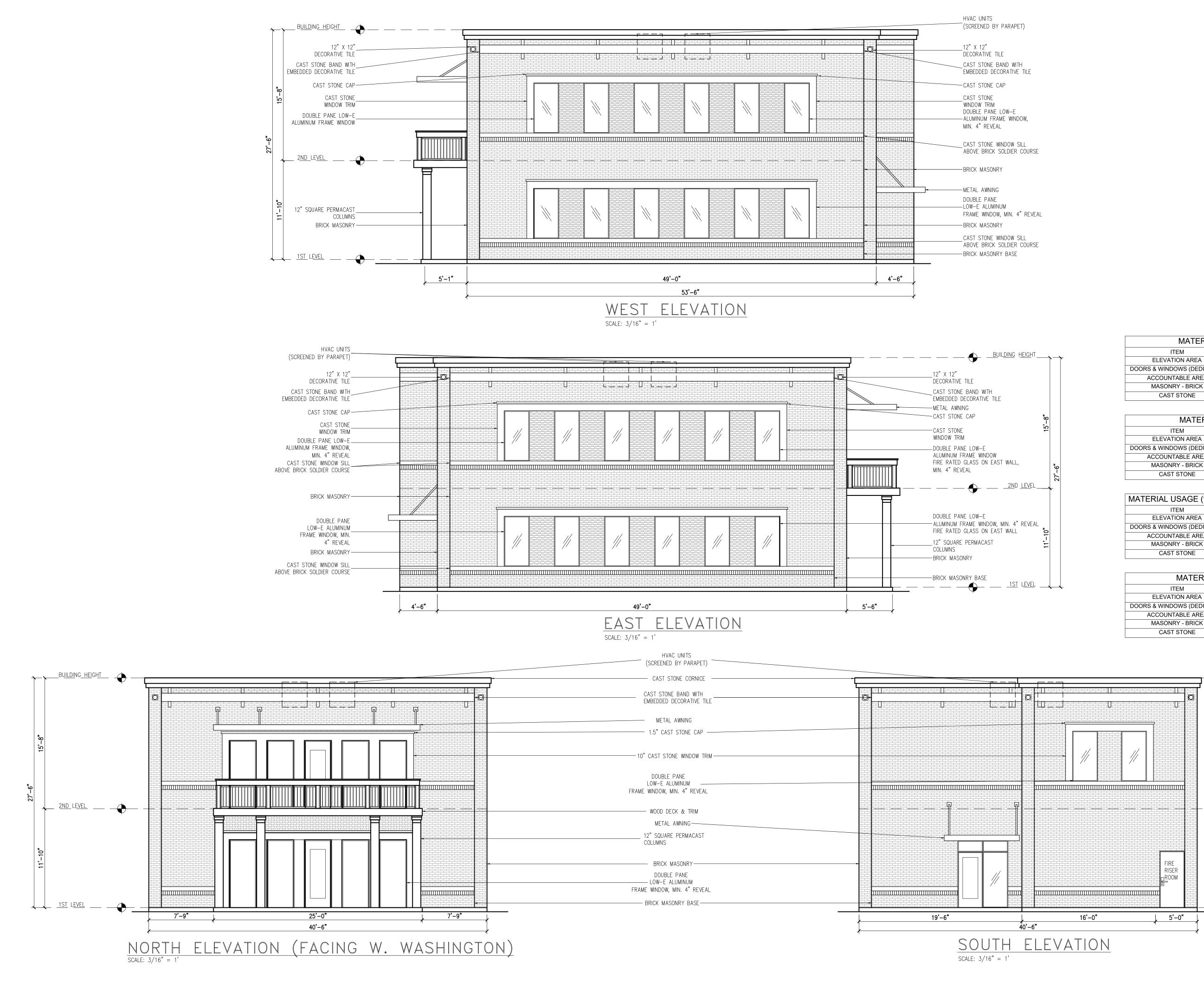
DEVELOPMENT IN THE CITY of ROCKWALL, TEXAS, WAS APPROVED BY THE PLANNING AND ZONING COMMISSION OF THE CITY of ROCKWALL ON

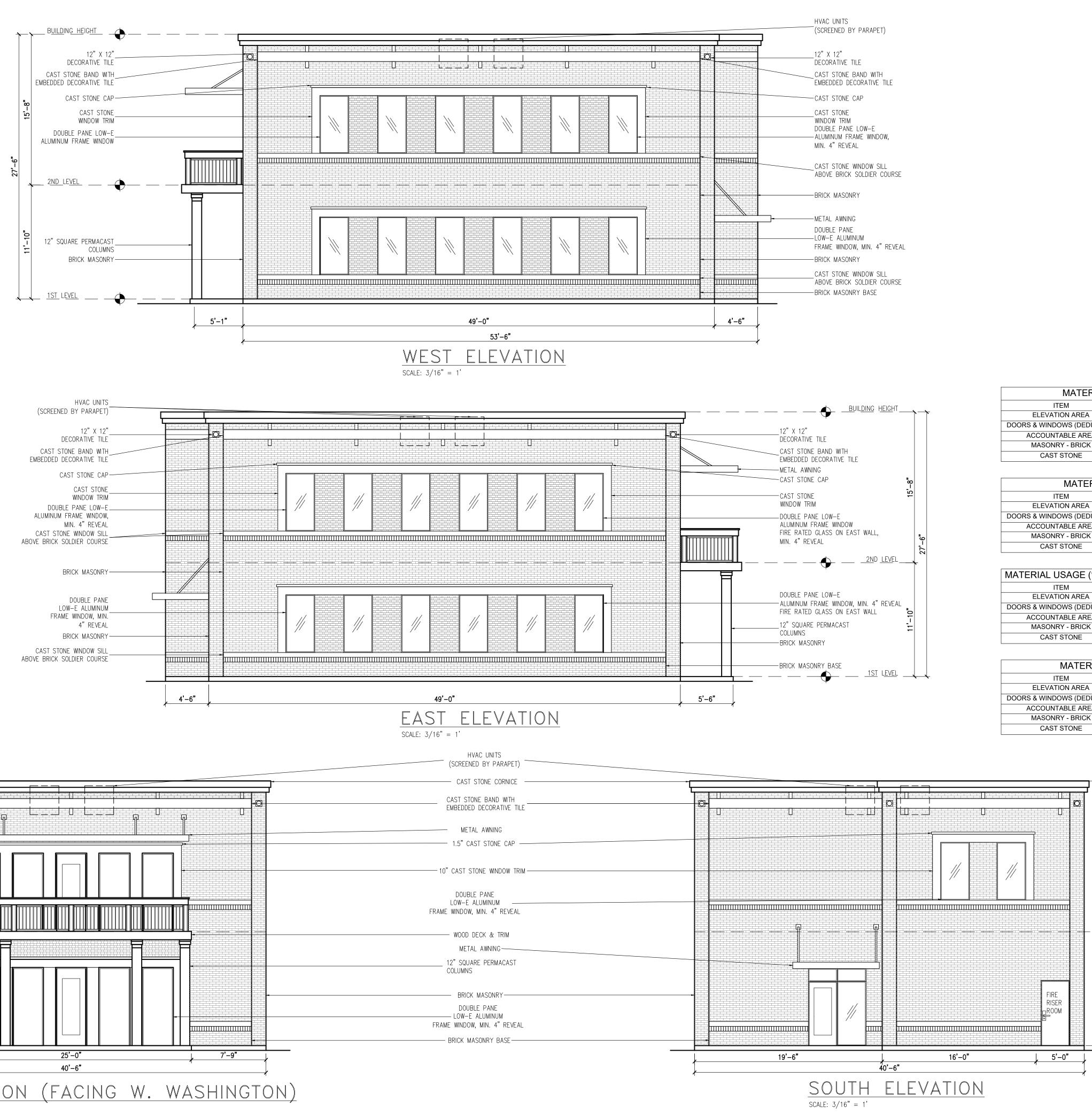
SITE SUMMARY - COMMERCIAL ZONINGDESCRIPTIONLOT PERCENTA GELOT12,383100 %IMPERVIOUS10,44284%2 STORY OFFICE/PORCHES2,44520%PAVEMENT AREA7,86964%PERVIOUS1,94116%SIDEWALK AREA128128MAX. BUILDING HEIGHT PROPOSED27'-6"PARKING REQUIREMENTS0FFICE (1:300 S.F.)4,008 S.F.PARKING PROVIDED1414PARKING REQ'D1414					
LOT12,383100 %IMPERVIOUS10,44284%2 STORY OFFICE/PORCHES2,44520%PAVEMENT AREA7,86964%PERVIOUS1,94116%SIDEWALK AREA128128MAX. BUILDING HEIGHT PROPOSED27'-6"27'-6"PARKING REQUIREMENTS0FFICE (1:300 S.F.)4,008 S.F.PARKING PROVIDED1414	SITE SUMMARY - COMMERCIAL ZONING				
IMPERVIOUS10,44284%2 STORY OFFICE/PORCHES2,44520%PAVEMENT AREA7,86964%PERVIOUS1,94116%SIDEWALK AREA128MAX. BUILDING HEIGHT PROPOSED27'-6"PARKING REQUIREMENTS0FFICE (1:300 S.F.)9ARKING PROVIDED14	DESCRIPTION		PERCENTA		
2 STORY OFFICE/PORCHES2,44520%PAVEMENT AREA7,86964%PERVIOUS1,94116%SIDEWALK AREA128MAX. BUILDING HEIGHT PROPOSED27'-6"PARKING REQUIREMENTS0FFICE (1:300 S.F.)9ARKING PROVIDED14	LOT	12,383	100 %		
PAVEMENT AREA7,86964%PERVIOUS1,94116%SIDEWALK AREA128MAX. BUILDING HEIGHT PROPOSED27'-6"PARKING REQUIREMENTS0FFICE (1:300 S.F.)4,008 S.F.4,008 S.F.PARKING PROVIDED14	IMPERVIOUS	10,442	84%		
PERVIOUS1,94116%SIDEWALK AREA128MAX. BUILDING HEIGHT PROPOSED27'-6"PARKING REQUIREMENTS0FFICE (1:300 S.F.)9ARKING PROVIDED14	2 STORY OFFICE/PORCHES	2,445	20%		
SIDEWALK AREA     128       MAX. BUILDING HEIGHT PROPOSED     27'-6"       PARKING REQUIREMENTS     4,008 S.F.       PARKING PROVIDED     14	PAVEMENT AREA	7,869	64%		
MAX. BUILDING HEIGHT PROPOSED     27'-6"       PARKING REQUIREMENTS     0FFICE (1:300 S.F.)       PARKING PROVIDED     14	PERVIOUS	1,941	16%		
PARKING REQUIREMENTS     4,008 S.F.       PARKING PROVIDED     14	SIDEWALK AREA	128			
OFFICE (1:300 S.F.)         4,008 S.F.           PARKING PROVIDED         14	MAX. BUILDING HEIGHT PROPOSED	27'-6"			
PARKING PROVIDED 14	PARKING REQUIREMENTS				
	OFFICE (1:300 S.F.)	4,008 S.F.			
PARKING REQ'D 14	PARKING PROVIDED	14			
	PARKING REQ'D	14			

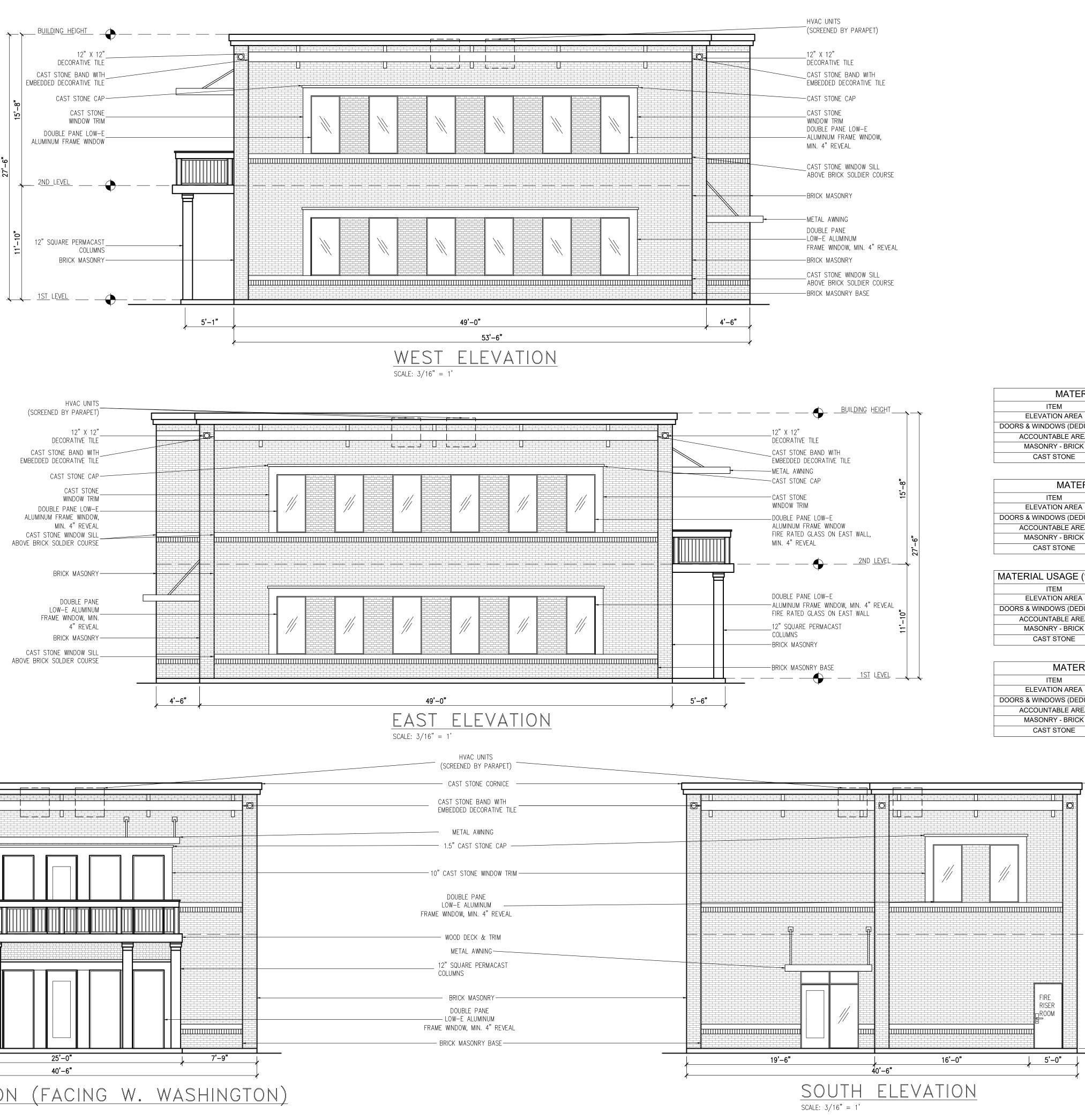
JIMMY McCLINTOCK (972)983-2222 3021 RIDGE RD. ROCKWALL, TEXAS 75087

ARCHITECT/PLANNER: ARCHITECTONICS TEXAS, LLC ROSS RAMSAY (214)536-5306 2235 RIDGE RD. STE 201 ROCKWALL, TEXAS 75087









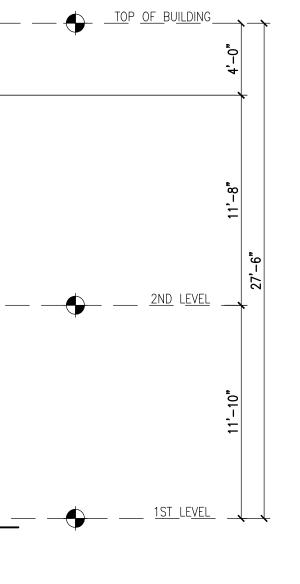
MATERIAL USAGE (%) - WEST						
ITEM BRAND / COLOR AREA S.F. PERCENT						
ELEVATION AREA		1,586				
OORS & WINDOWS (DEDUCTED)		216				
ACCOUNTABLE AREA		1,370	100%			
MASONRY - BRICK		1,176	86%			
CAST STONE		194	14%			

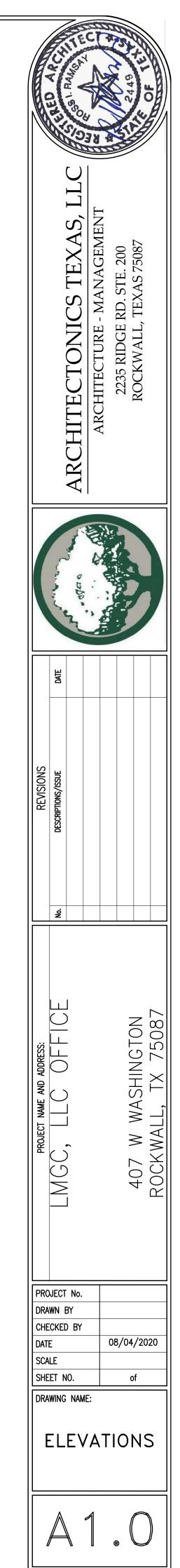
MATERIAL USAGE (%) - EAST								
ITEM BRAND / COLOR AREA S.F. PERCEN								
ELEVATION AREA	DIVAND / COLOIX	1,586	TERCENT					
-		216						
DOORS & WINDOWS (DEDUCTED)			1000					
ACCOUNTABLE AREA		1,370	100%					
MASONRY - BRICK		1,176	86%					
CAST STONE		194	14%					

# MATERIAL USAGE (%) - NORTH (FACING WASHINGTON)

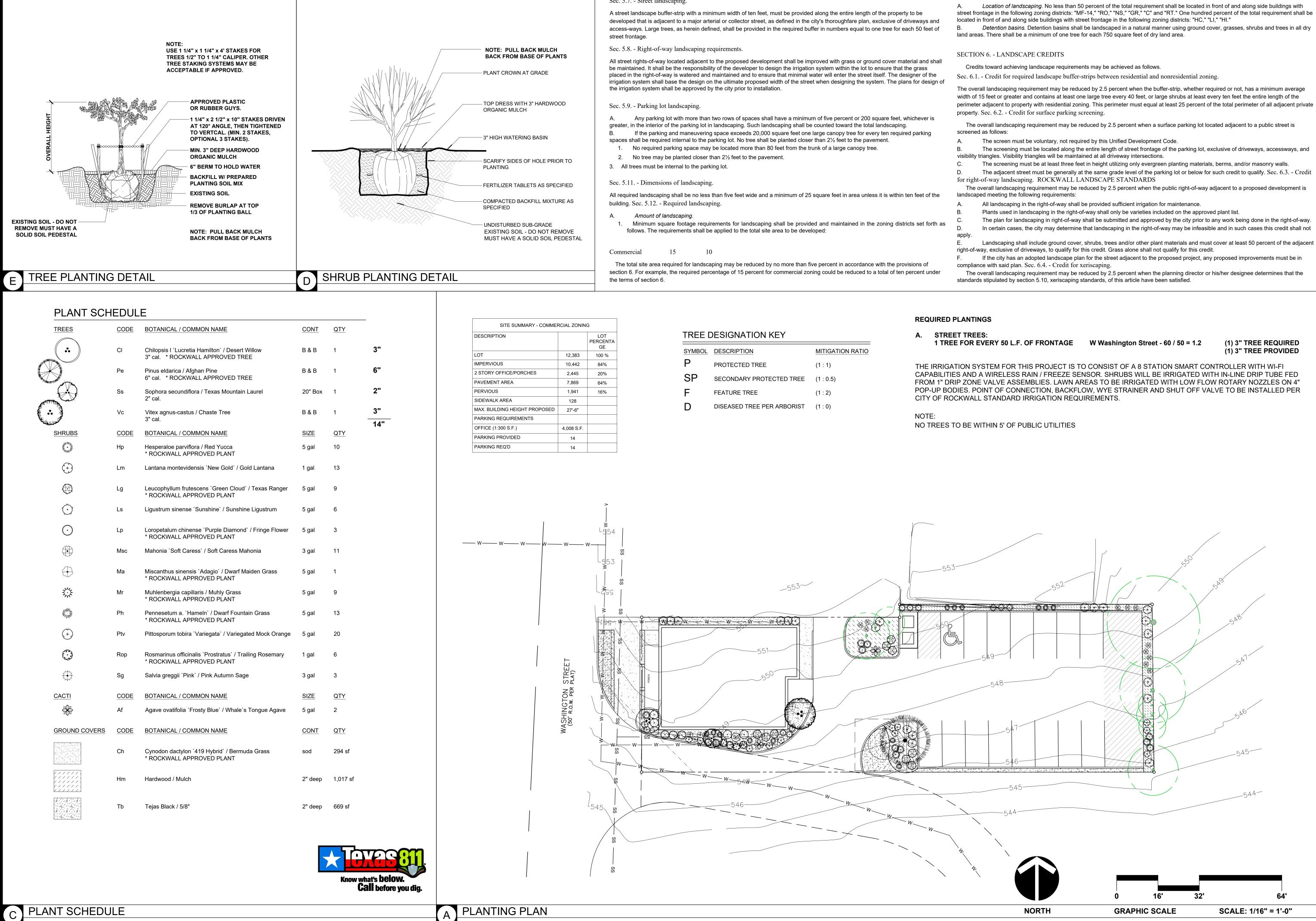
ITEM	BRAND / COLOR	AREA S.F.	PERCENT
ELEVATION AREA		1,127	
DOORS & WINDOWS (DEDUCTED)		264	
ACCOUNTABLE AREA		863	100%
MASONRY - BRICK		621	72%
CAST STONE		242	28%

MATERIAL USAGE (%) - SOUTH								
ITEM	BRAND / COLOR	AREA S.F.	PERCENT					
ELEVATION AREA		1,127						
OORS & WINDOWS (DEDUCTED)		219						
ACCOUNTABLE AREA		908	100%					
MASONRY - BRICK		780	86%					
CAST STONE		128	14%					





SP2020-017





# **EXCERPTS FROM ROCKWALL LANDSCAPE STANDARDS:** Sec. 5.7. - Street landscaping.

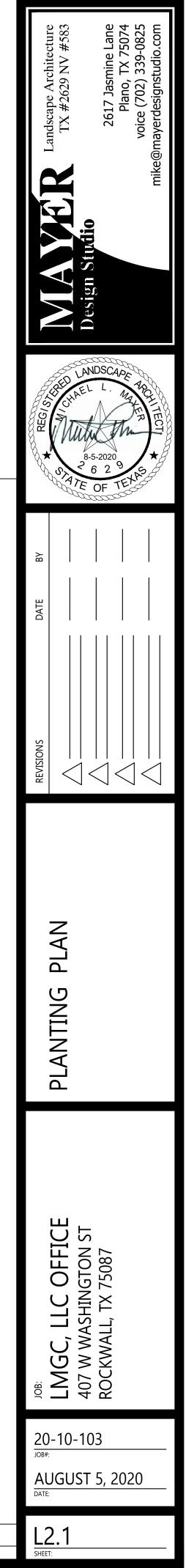
SITE SUMMARY - COMMERCIAL ZONING									
DESCRIPTION		LOT PERCENTA GE							
LOT	12,383	100 %							
IMPERVIOUS	10,442	84%							
2 STORY OFFICE/PORCHES	2,445	20%							
PAVEMENT AREA	7,869	64%							
PERVIOUS	1,941	16%							
SIDEWALK AREA	128								
MAX. BUILDING HEIGHT PROPOSED	27'-6"								
PARKING REQUIREMENTS									
OFFICE (1:300 S.F.)	4,008 S.F.								
PARKING PROVIDED	14								
PARKING REQ'D	14								

SYMBOL	DESCRIPTION	MITIGATION RA
Ρ	PROTECTED TREE	(1 : 1)
SP	SECONDARY PROTECTED TREE	(1:0.5)
F	FEATURE TREE	(1:2)
D	DISEASED TREE PER ARBORIST	(1:0)

The adjacent street must be generally at the same grade level of the parking lot or below for such credit to qualify. Sec. 6.3. - Credit

The plan for landscaping in right-of-way shall be submitted and approved by the city prior to any work being done in the right-of-way. In certain cases, the city may determine that landscaping in the right-of-way may be infeasible and in such cases this credit shall not

Landscaping shall include ground cover, shrubs, trees and/or other plant materials and must cover at least 50 percent of the adjacent



407 W WASHINGTON

LANDSCAPE PLANS

SITE SUMMARY - COMME	RCIAL ZONIN	G
DESCRIPTION		LOT PERCENTA GE
LOT	12,383	100 %
IMPERVIOUS	10,442	84%
2 STORY OFFICE/PORCHES	2,445	20%
PAVEMENT AREA	7,869	64%
PERVIOUS	1,941	16%
SIDEWALK AREA	128	
MAX. BUILDING HEIGHT PROPOSED	27'-6"	
PARKING REQUIREMENTS		
OFFICE (1:300 S.F.)	4,008 S.F.	
PARKING PROVIDED	14	
PARKING REQ'D	14	

The intent of this drawing is to show existing trees to be preserved or removed in order to develop the proposed project. Property owner will be responsible for any fees or penalties owed at the discretion of The City of Rockwall. Demolition contractor is responsible for ensuring all required permits and paperwork from the City of Rockwall are in place before beginning demolition.

Refer to The City of Rockwall - Article IX - TREE PRESERVATION

also The City of Rockwall - Article VIII - LANDSCAPE STANDARDS

THERE IS ONE EXISTING FEATURE TREES ON THIS SITE (ie. 25" caliper or more of the protected species) THAT TREE IS TO BE REMOVED - THE TREE IS DAMAGED AND ROTTING.

# NOTE:

ALL BOUNDARY TREES ALONG THE SOUTH PROPERTY LINE ARE TO REMAIN. PROTECT ANY TREES THAT ARE CLOSE PROXIMITY TO GRADING OR CONSTRUCTION ACTIVITIES.

# SECTION 5. - TREE MITIGATION REQUIREMENTS

The tree mitigation requirements shall apply for all properties that do not fall under the exemptions listed in section 1.3, Exemptions, of this article. In addition, if a treescape plan or tree removal permit allows for the removal of a protected or feature tree(s), the applicant and/or property owner shall account for the number of inches of tree being removed using the following criteria:

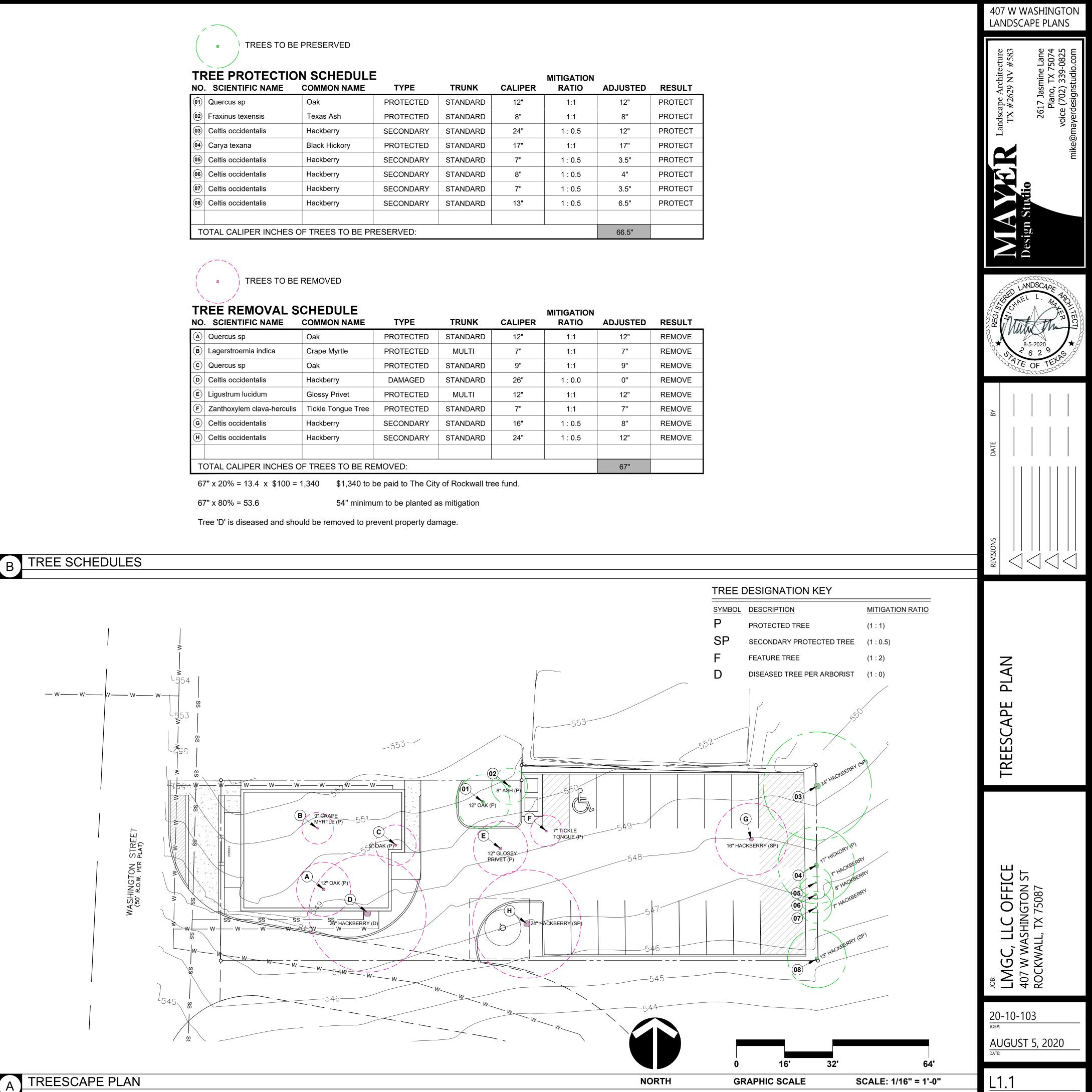
- 1. Primary protected trees. Primary protected trees measuring four inches through 25 inches DBH shall be replaced on an inch-for-inch basis (i.e. the total number of caliper inches of tree being replaced shall equal the total number of caliper inches being removed).
- 2. Secondary protected trees. Hackberry and cedar trees measuring 11 inches through 25 inches DBH shall be replaced with a half-inch for every inch removed (i.e. the total number of caliper inches of tree required to be replaced shall be half (1/2) of the inches being removed).
- 3. *Featured trees.* Featured trees (i.e. all trees greater than 25 inches) shall be replaced with twice the number of inches being removed (i.e. the total number of caliper inches of tree being replaced shall be twice the number of caliper inches being removed).
- 4. Non-protected tree. No mitigation will be required for the removal of any tree that is less than four inches DBH or less than 11 inches DBH for hackberry and cedar trees. In addition, no mitigation shall be required for the removal of Bois d'Arc, willow, cottonwood, locust and Chinaberry trees.
- 5. Tree preservation credits. For each saved oak, pecan or elm tree(s) 25 inches DBH or greater the mitigation balance can be reduced on an inch-for-inch basis for up to 20 percent of the total mitigation balance (i.e. total mitigation balance × 20 percent = Total eligible tree preservation credit).
- 6. *Mitigation balance*. The total mitigation balance (i.e. mitigation balance tree preservation credits = total mitigation balance) may be satisfied through one or a combination of the following:
- (a) The developer/property owner can provide the required number of trees--three-inch caliper DBH minimum--on the subject property to offset the total mitigation balance (e.g. if the total mitigation balance is nine inches then three three-inch caliper trees could be planted on-site to satisfy the mitigation requirements).
- (b) The developer/property owner may petition the parks and recreation department to accept the required number of trees--three-inch caliper DBH minimum--to offset the total mitigation balance (e.g. if the total mitigation balance is nine inches then three three-inch caliper trees could be submitted to the parks and recreation department to satisfy the mitigation requirements). Depending on the number of trees being submitted the director of parks and recreation or his/her designee could require a facilities agreement be approved prior to accepting the trees.
- (c) Tree preservation credits may be purchased at a rate of \$200.00 per inch for up to 20 percent of the total replacement inches (e.g. if total mitigation required was 100 inches the developer/property owner could pay a total of \$4,000.00 (i.e. (20% × 100) × \$200.00 = \$4,000.00) into the city's tree fund; however, the developer/property owner would still be required to satisfy a remaining tree mitigation balance of 80 inches). In addition, if the developer/property owner plants a tree on (i) the property for which the tree preservation credit was assessed or (ii) a location that is mutually agreed upon by the city and the developer/property owner, the developer/property owner shall be eligible for a reduction in the cost of tree preservation credits of up to 50 percent. These funds will be deposited in the city's tree mitigation fund and will be used for planting trees in the city's parks, medians, street rights-of-way, or other similar areas as determined by the parks and recreation department.
- (d) Trees required by article VIII, landscape standards, of this Unified Development Code shall be permitted to be subtracted from the total mitigation balance if provided on site as part of the required landscaping.
- Alternative tree mitigation settlement agreements. In certain cases, the city council--upon recommendation from the planning and zoning commission--may 7. consider an alternative tree mitigation settlement agreement where, due to hardship, the applicant is unable to meet the requirements of this article or where it is determined that adherence to the tree mitigation requirements will create a hardship for an applicant. These funds will be deposited in the city's tree mitigation fund and will be used for planting trees in the city's parks, medians, street rights-of-way, or other similar areas as determined by the parks and recreation department.

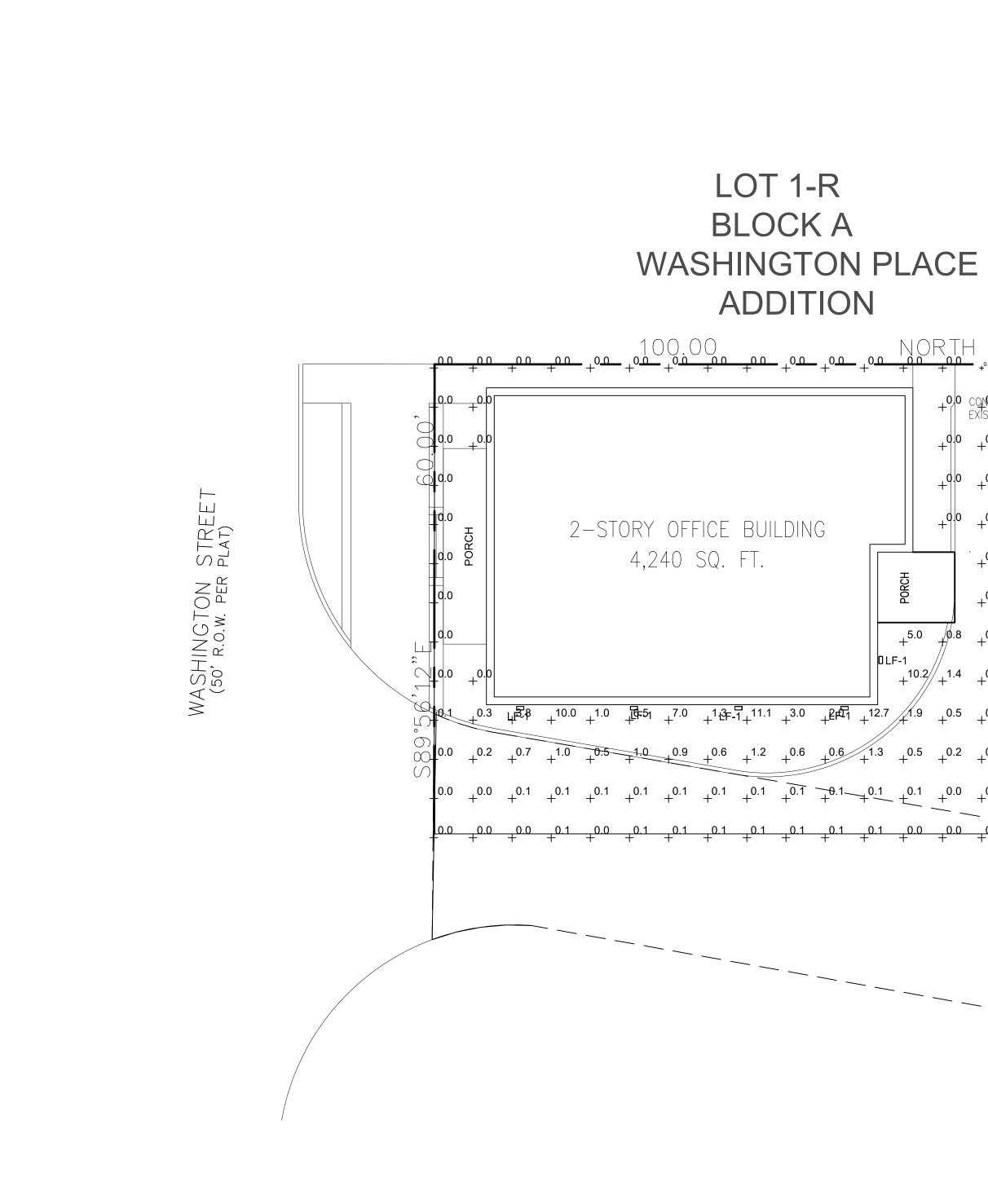
# TREE PRESERVATION NOTES



TF	REE PROTECTIO	ON SCHEDULE	1			MITIGATION		
NO	SCIENTIFIC NAME	COMMON NAME	TYPE	TRUNK	CALIPER	RATIO	ADJUSTED	RESULT
01	Quercus sp	Oak	PROTECTED	STANDARD	12"	1:1	12"	PROTECT
02	Fraxinus texensis	Texas Ash	PROTECTED	STANDARD	8"	1:1	8"	PROTECT
03	Celtis occidentalis	Hackberry	SECONDARY	STANDARD	24"	1 : 0.5	12"	PROTECT
04	Carya texana	Black Hickory	PROTECTED	STANDARD	17"	1:1	17"	PROTECT
05	Celtis occidentalis	Hackberry	SECONDARY	STANDARD	7"	1 : 0.5	3.5"	PROTECT
06	Celtis occidentalis	Hackberry	SECONDARY	STANDARD	8"	1 : 0.5	4"	PROTECT
07)	Celtis occidentalis	Hackberry	SECONDARY	STANDARD	7"	1 : 0.5	3.5"	PROTECT
08	Celtis occidentalis	Hackberry	SECONDARY	STANDARD	13"	1 : 0.5	6.5"	PROTECT
Т	OTAL CALIPER INCHES	OF TREES TO BE PF	RESERVED:				66.5"	

TF	REE REMOVAL S	CHEDULE				MITIGATION		
NO.	SCIENTIFIC NAME	COMMON NAME	TYPE	TRUNK	CALIPER	RATIO	ADJUSTED	RESULT
A	Quercus sp	Oak	PROTECTED	STANDARD	12"	1:1	12"	REMOVE
B	Lagerstroemia indica	Crape Myrtle	PROTECTED	MULTI	7"	1:1	7"	REMOVE
C	Quercus sp	Oak	PROTECTED	STANDARD	9"	1:1	9"	REMOVE
D	Celtis occidentalis	Hackberry	DAMAGED	STANDARD	26"	1:0.0	0"	REMOVE
E	Ligustrum lucidum	Glossy Privet	PROTECTED	MULTI	12"	1:1	12"	REMOVE
F	Zanthoxylem clava-herculis	Tickle Tongue Tree	PROTECTED	STANDARD	7"	1:1	7"	REMOVE
G	Celtis occidentalis	Hackberry	SECONDARY	STANDARD	16"	1 : 0.5	8"	REMOVE
H	Celtis occidentalis	Hackberry	SECONDARY	STANDARD	24"	1 : 0.5	12"	REMOVE
Т	OTAL CALIPER INCHES C	67"						





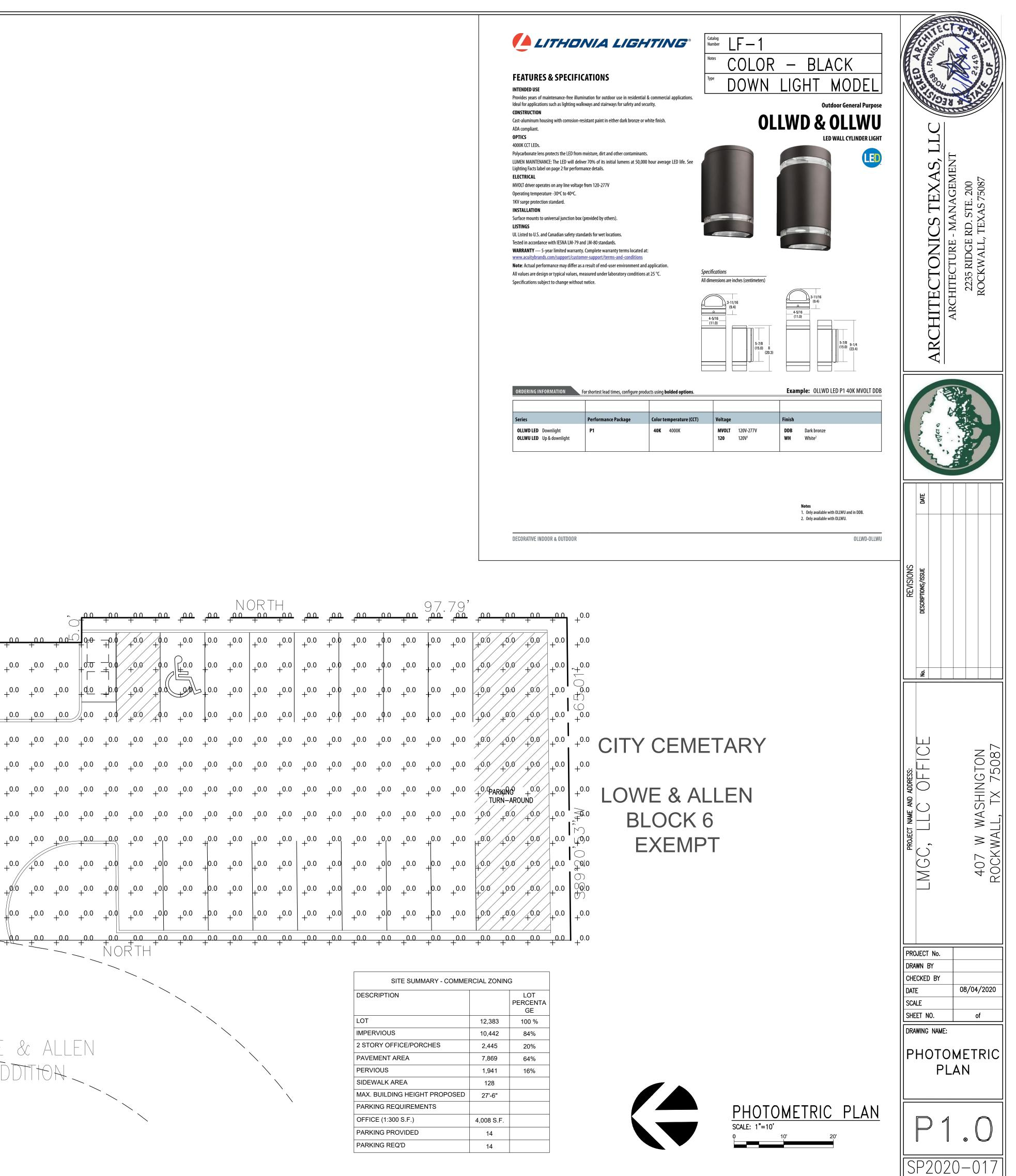
													$\bigcirc$													/ / /
	+	0.0	COMMOC <sup>-</sup> EXISTING	t <b>10.0</b> Drive	+0.0	+0.0	+0.0	+0.0			+0.0	+0.0		0.0	+0.0	+0.0	+0.0	+0.0	+0.0	+ <sup>0.0</sup>	+0.0	+0.0	+0.0	+0.0	+0.0	+0.0 +
	+	0.0	+0.0	+0.0	+0.0	+0.0	+0.0	+0.0	<u>d.o</u>	<sup>0.0</sup>	+0.0	+0.0	0.0	0.0	+0.0	+0.0	+0.0	+0.0	+0.0	+ <sup>0.0</sup>	+0.0	+0.0	0.0	+0.0	+0.0	+ 0.0
	+	0.0	+0.0	+0.0	0.0	0.0	+0.0	+0.0	0.0	+0.0	+ <sup>0.0</sup>	40.0	+0.0	0.0	+0.0	+ <sup>0.0</sup>	+0.0	+0.0	0.0 <sub>+</sub>	+ <sup>0.0</sup>	+ <sup>0.0</sup>	+0.0	0.0	+0.0	+0.0	* <sup>0.0</sup>
	+	0.0	+0.0	+0.0	+0.0	+0.0	+0.0	+0.0	+ <sup>0.0</sup>	+0.0	+0.0	+0.0	+0.0	+0.0	+0.0	+0.0	+0.0	+0.0	+0.0	+0.0	+0.0	_ <sup>0.0</sup>	_ <sup>0.0</sup>	+0.0	+ <sup>0.0</sup>	+0.0 +
			, +0.0	, + <sup>0.0</sup>	, + <sup>0.0</sup>	+ <sup>0.0</sup>	, + <sup>0.0</sup>	, + <sup>0.0</sup>	0.0	, + <sup>0.0</sup>	, + <sup>0.0</sup>	, + <sup>0.0</sup>	+ <sup>0.0</sup>	, + <sup>0.0</sup>	+ <sup>0.0</sup>	, + <sup>0.0</sup>	, + <sup>0.0</sup>	0.0		40.0	+0.0 +					
PORCH									Ŧ														+		4	+ +
DG			+ <sup>0.0</sup>	+ <sup>0.0</sup>	+ <sup>0.0</sup>	+ <sup>0.0</sup>	+ <sup>0.0</sup>	+ <sup>0.0</sup>	+ <sup>0.0</sup>	+ <sup>0.0</sup>	+ <sup>0.0</sup>	+ <sup>0.0</sup>	+ <sup>0.0</sup>	+ <sup>0.0</sup>	+ <sup>0.0</sup>	+ <sup>0.0</sup>	+ <sup>0.0</sup>	+ <sup>0.0</sup>	+ <sup>0.0</sup>	+ <sup>0.0</sup>	+ <sup>0.0</sup>	+ <sup>0.0</sup>	+ <sup>0.0</sup>	+ <sup>0.0</sup>		RIAINO <sup>O</sup> -  RN-AROUN
+ <sup>5.0</sup>	o _#	0.8	+ <sup>0.1</sup>	+0.0	+0.0	+ <sup>0.0</sup>	+0.0	+0.0	+0.0	+0.0	+0.0	+0.0	+ <sup>0.0</sup>	+ <sup>0.0</sup>	+0.0	+0.0	+0.0	+0.0	+ <sup>0.0</sup>	+ <sup>0.0</sup>	+ <sup>0.0</sup>	+0.0	+0.0	+0.0	+0.0	+0.0/4
+-1 + <sup>10</sup>	).2/+	1.4	+0.1	+0.0	+0.0	+0.0	+0.0	0.0	+0.0	+0.0	+0.0	+00	+0.0	+  <sup>0.0</sup>	+0.0	+ <sup>0.0</sup>	+0.0	+0.0	+0.0	+ <sup>0.0</sup>	+0,0	+ <sup>0.0</sup>	+0.0	+0.0	₩0.0	+0.0 +
/1.9	9 +	0.5	+0.1	+0.0	+0.0	+0.0	+0.0	+0.0	+0.0	+0.0	+0.0	+00	+0.0	+0.0	+0.0	+0.0	+0.0	+0.0	+0.0	+ <sup>0.0</sup>	+00	+0.0	+0.0	+0.0	+0.0	+0.0 +
0.:		0.2	+0.0	+0.0	+0.0	+0.0	+0.0	+0.0		+0.0	+ <sup>0.0</sup>	+0.0	+0.0	+0.0	+0.0	0.0	+0.0	+0.0			+0.0	+0.0	0.0	+0.0	+0.0	+0.0
0.		0.0	+0.0	+0.0	+ <sup>0.0</sup>	0.0	+ <sup>0.0</sup>	+ <sup>0.0</sup>		+ <sup>0.0</sup>	+ <sup>0.0</sup>	+0.0		+0.0	+0.0	0.0	+ <sup>0.0</sup>	+0.0			+0.0	+0.0	+0.0	+ <sup>0.0</sup>		, 0.0 1 1
0.(	0	0.0		0.0	+0.0	0.0	0.0	0.0	0.0	0.0	0.0	0.0	0.0	0.0	+0.0		+0.0	0.0 +	 	0.0	0.0	+0.0	0.0	0.0		+0.0 +
			19	99.5	$\supset O$			<u> </u>		_NO 	RIF	-														
											<u> </u>	< .									SI	ITE SUM	MARY - (	COMMER	RCIAL ZO	NING
																				DESC	RIPTION	N				PERC O
														$\overline{\ }$						LOT					12,383	3 100
														Ň						IMPEF	RVIOUS				10,442	2 84
					$ \setminus / F $	- 2	ir A		FN						$\overline{\}$					2 STC	ORY OFF	ICE/POR	RCHES		2,445	20
						_	χ /									$\overline{\ }$				PAVE	MENT A	REA			7,869	64
					DWE A	$\square \square$	174	$\mathcal{A}($								$\backslash$				PERV	IOUS				1,941	16
					/ \			/ 1 -	<u> </u>								$\backslash$			SIDEV	NALK AF	REA			128	
										` <							, V			MAX.	BUILDIN	IG HEIGH	HT PROF	POSED	27'-6"	
										`							Ň			PARK	ING REC	QUIREME	ENTS			
											$\overline{\ }$									OFFIC	CE (1:300	0 S.F.)			4,008 S	.F.
																				PARK	ING PRO	OVIDED			14	
																				PARK	ING REC	ם'D			14	

NORTH

00

 $q77q^{2}$ 

00





CITY OF ROCKWALL PLANNING AND ZONING COMMISSION CASE MEMO

PLANNING AND ZONING DEPARTMENT 385 S. GOLIAD STREET • ROCKWALL, TX 75087 PHONE: (972) 771-7745 • EMAIL: PLANNING@ROCKWALL.COM

TO:	Planning and Zoning Commission
DATE:	August 11, 2020
APPLICANT:	Mark Klecha
CASE NUMBER:	Z2020-030; Specific Use Permit for an Accessory Building at 1748 Lake Breeze Drive

## **SUMMARY**

Hold a public hearing to discuss and consider a request by Mark Klecha for the approval of a <u>Specific Use Permit (SUP)</u> for an *accessory building that exceeds the maximum square footage* on a 0.2297-acre parcel of land identified as Lot 6, Block O, Hillcrest Shores Addition, City of Rockwall, Rockwall County, Texas, zoned Planned Development District 11 (PD-11) for Single-Family 10 (SF-10) District land uses, addressed as 1748 Lake Breeze Drive, and take any action necessary.

# BACKGROUND

The subject property was originally annexed into the City of Rockwall on February 6, 1961 by *Ordinance No. 61-02*. According to the City's historic zoning maps the subject property was zoned Multi-Family 1 (MF-1) District as of January 3, 1972. By May 16, 1983, this designation had changed to Planned Development District 11 (PD-11) [*Ordinance No. 80-13*] for Single-Family 2 (SF-2) District land uses. On June 7, 1993, *Ordinance No. 93-11* change the designation of the subject property within Planned Development District 11 (PD-11) to an area designated for Single-Family 10 (SF-10) District land uses [*Case No. PZ1993-020-01*]. The subject property was platted as Lot 6, Block O, Hillcrest Shores Addition on August 12, 1993 by *Case No. PZ1993-030-01*. According to the Rockwall Central Appraisal District (RCAD), situated on the subject property is a 2,649 SF single-family home that was constructed in 1995.

# <u>PURPOSE</u>

The property owner and applicant -- *Mark Klecha* -- is requesting the approval of a Specific Use Permit (SUP) to permit the construction of an accessory building that exceeds the maximum square footage permitted for accessory buildings as stipulated by Subsection 07.04, *Accessory Structure Development Standards*, of Article 05, *District Development Standards*, of the Unified Development Code (UDC).

## ADJACENT LAND USES AND ACCESS

The subject property is addressed as 1748 Lake Breeze Drive. The land uses adjacent to the subject property are as follows:

- North: Directly north of the subject property is an alleyway followed by the remainder of the Hillcrest Shores Subdivision, which consists of 67 single-family residential homes on 22.17-acres. Beyond this is Bayhill Drive, which is identified as a R2 (*i.e. residential, two [2] lane, roadway*) on the City's Master Thoroughfare Plan contained in the OURHometown 2040 Vision Comprehensive Plan. North of this roadway is the Hillcrest Shores, Phase 2 Subdivision, which consists of 113 single-family residential homes on 53.24-acres. All of these properties are zoned Planned Development District 11 (PD-11) for Single-Family 10 (SF-10) District land uses.
- <u>South</u>: Directly south of the subject property is Lake Breeze Drive, which is identified as a R2 (*i.e. residential, two [2] lane, roadway*) on the City's Master Thoroughfare Plan contained in the OURHometown Vision 2040 Comprehensive Plan. Beyond this is the remainder of the Hillcrest Shores Subdivision. South of this is the Northshore, Phase 2B Subdivision, which consists of 76 single-family residential homes on 25.04-acres. This subdivision is zoned Single-Family 10 (SF-10) District.

- *East*: Directly east of the subject property is the remainder of the Hillcrest Shores Subdivision followed by N. Lakeshore Drive, which is identified as a M4D (*i.e. major collector, four [4] lane, divided roadway*) on the City's Master Thoroughfare Plan contained in the OURHometown Vision 2040 Comprehensive Plan. This area is zoned Planned Development District 11 (PD-11) for Single Family 10 (SF-10) District land uses. Beyond this is the Preserve, Phase 2 Subdivision, which consists of 82 single-family residential lots on 33.02-acres. This property is zoned Planned Development District 41 (PD-41) for Single-Family 10 (SF-10) District land uses.
- <u>West</u>: Directly west of the subject property is the remainder of the Hillcrest Shores Subdivision, which is zoned Planned Development District 11 (PD-11) for Single-Family 10 (SF-10) District. Beyond this is the *Lake Ray Hubbard Takeline* followed by the corporate limits of the City of Rockwall. Beyond this is Lake Ray Hubbard.

# CHARACTERISTICS OF THE REQUEST

The applicant has submitted an application, letter, and drawings requesting to permit a proposed 359 SF accessory building. Per the drawings provided by the applicant the accessory building will have a pitched roof with dormer windows, and stand a total of 15-feet in height. The exterior of the accessory building will be clad in a composite siding (*i.e. smart siding*), and the roof will be constructed with standing seam metal. The proposed building will be situated on the side of the property, adjacent to the western property line, behind an existing eight (8) foot board-on-board wood fence. In addition, the applicant has stated in the provided letter that there is a mature live oak tree situated in front of the fence further impairing the view of the structure.

# CONFORMANCE WITH THE CITY'S CODES

According to Subsection 07.04, Accessory Structure Development Standards, of Article 05, District Development Standards, of the Unified Development Code (UDC), the Single-Family 10 (SF-10) District allows a total of two (2) accessory buildings each being 144 SF in size or one (1) accessory building at 144 SF in size and one (1) detached garage at 625 SF in size. In addition, accessory buildings are limited to a maximum height of 15-feet and a minimum setback of three (3) feet from the rear property line and six (6) feet from the side property line. In addition, accessory buildings are required to have a minimum of six (6) feet of separation from any other primary or accessory structure. This section of the code goes on to state, "(a)ccessory buildings and structures shall be architecturally compatible with the primary structure, and be situated behind the front façade of the primary structure ... [and] (a)ccessory buildings and structures not meeting the size requirements stipulated by this section shall require a Specific Use Permit (SUP)."

# STAFF ANALYSIS

In this case, the applicant's request conforms with the setback and height requirements for accessory buildings; however, the proposed size of the accessory building exceeds the maximum permissible size by 215 SF. Staff did perform a review of the aerial imagery of all of the homes in the Hillcrest Shores Subdivision (*i.e. the 67 single-family homes in the same phase as the subject property*) and determined that there does not appear to be any accessory buildings in this area of a similar size as to what the applicant is proposing. With this being said, there are covered patios and carports that appear to be of a similar size (*i.e. ~400 SF*). With regard to the letter submitted by the applicant, staff should note that a residential garage is clearly defined by Subsection 02.02(7) of Article 13, *Definitions*, of the Unified Development Code (UDC) as:

<u>Residential Garage</u>. A residential accessory building used for the storage of motor vehicles. These structures are typically attached to the primary structure; however, they may also be a detached structure.

In the applicant's case, the roll up garage door will face toward the primary structure, and be six (6) feet away from the western wall of the primary structure. This would not make it possible to pull a standard size vehicle into the structure. In addition, the structure is completely enclosed behind an eight (8) foot fence and the applicant is not providing a driveway to the structure (*which is characteristic of a detached garage*). Based on this staff was required to designate this structure as an accessory building, and not as a detached garage as the applicant has requested.

Staff should note that the structure will only be slightly visible from Lake Breeze Drive and that an existing tree and eight (8) foot fence will impair the view of the structure from right-of-way. With this being said, approval of a Specific Use Permit (SUP) request is a discretionary decision for the City Council pending a recommendation from the Planning and Zoning Commission.

# NOTIFICATIONS

On July 23, 2020, staff mailed 100 notices to property owners and occupants within 500-feet of the subject property. Staff also notified the Hillcrest at the Shores and the Preserve Homeowner's Associations (HOA's), which are the only HOA/Neighborhood Organizations that are within 1,500-feet of the subject property participating in the Neighborhood Notification Program. Additionally, staff posted a sign on the subject property, and advertised the public hearings in the Rockwall Herald Banner as required by the Unified Development Code (UDC). At the time this report was drafted staff had received one (1) notice in favor of the applicant's request.

## **CONDITIONS OF APPROVAL**

If the Planning and Zoning Commission chooses to recommend approval of the applicant's request for a Specific Use Permit (SUP) for an accessory building that exceeds the maximum permissible size, then staff would propose the following conditions of approval:

- (1) The applicant shall be responsible for maintaining compliance with the operational conditions contained in the SUP ordinance and which are detailed as follows:
  - (a) The Accessory Building shall generally conform to the concept plan and the conceptual building elevations depicted in *Exhibits 'B'* & 'C' of the Specific Use Permit (SUP) ordinance; and
  - (b) The Accessory Building shall not exceed a maximum size of 360 SF; and
  - (c) The subject property shall not have more than one (1) accessory building.
- (2) The applicant will need to submit a letter from a structural engineer certifying that the recently built retaining wall was built to hold the weight of the proposed accessory structure, and that the retaining wall poses no structural risk to the existing three (3) foot retaining wall on the adjacent property; and
- (3) The applicant will need to apply for a building permit from the Building Inspections Department; and
- (4) Any construction resulting from the approval of this zoning change shall conform to the requirements set forth by the Unified Development Code (UDC), the International Building Code (IBC), the Rockwall Municipal Code of Ordinances, city adopted engineering and fire codes and with all other applicable regulatory requirements administered and/or enforced by the state and federal government.

	DEVELOPMER APPLICA City of Rockwall Planning and Zoning Departmen 385 S. Goliad Street Rockwall, Texas 75087		PLANNII <u>NOTE:</u> TI CITY UN SIGNED	TIL THE PLAN BELOW. DR OF PLANN	CASE NO. Z	IDERED ACCEPT	TED BY THE
Please check the ap	ppropriate box below to indicate the type of deve	lopment req	uest [SEL	ECT ONLY	ONE BOX]:		
<ul> <li>Preliminary Pla</li> <li>Final Plat (\$30)</li> <li>Replat (\$300.0)</li> <li>Amending or N</li> <li>Plat Reinstates</li> <li>Site Plan Applicat</li> <li>Site Plan (\$250)</li> </ul>	100.00 + \$15.00 Acre) <sup>1</sup> at (\$200.00 + \$15.00 Acre) <sup>1</sup> 0.00 + \$20.00 Acre) <sup>1</sup> 00 + \$20.00 Acre) <sup>1</sup> Minor Plat (\$150.00) ment Request (\$100.00)	[ ] Zor [X] Spe [ ] PD Other / [ ] Tre [ ] Var <i>Notes:</i> <sup>1</sup> : In dete	cific Use F Developm Applicatio e Remova iance Req ermining the	e (\$200.00 Permit (\$200 eent Plans (\$ <b>n Fees:</b> I (\$75.00) uest (\$100. e fee, please u	+ \$15.00 Acre) 0.00 + \$15.00 A \$200.00 + \$15.0 00) use the exact acre less than one acre	cre) <sup>1</sup> 00 Acre) <sup>1</sup> age when multip	
PROPERTY INFO	RMATION [PLEASE PRINT]						
Address	1748 LAKE BREEZE DR	2. Roc	KWAL	LIX	75087	7-	
Subdivision	HILLCREST SHORES			Lot	6	Block	Φ
General Location							
ZONING, SITE P	LAN AND PLATTING INFORMATION [PLEA:	SE PRINT]					
Current Zoning	PD-11	Currei	nt Use	RESI	DENTIAL		
Proposed Zoning	PP-11	Propose	d Use	RESI	DENTAL		
Acreage	Ø.23 Lots [Current]			Lo	ots [Proposed]	1	
	<b>PLATS</b> : By checking this box you acknowledge that due to the to address any of staff's comments by the date provided c						to its approval
OWNER/APPLIC	CANT/AGENT INFORMATION [PLEASE PRINT/O	CHECK THE PRI	MARY CON	TACT/ORIGI	NAL SIGNATURES	5 ARE REQUIRE	D]
$[\chi]$ Owner	MARK KLECHA	[ ] App	licant				
Contact Person		Contact P	erson				
Address	1748 LAKE BREEZE DR.	Ad	dress				
City, State & Zip	ROCKWALL, TX 75087	City, State	& Zip				
Phone	402-315-8387	F	hone				
E-Mail	markklecha@hotmail.com	E	-Mail				
Before me, the undersig	CATION [REQUIRED] gned authority, on this day personally appeared MARK- ue and certified the following:	KLEGHA		<i>Owner</i> ] the	undersigned, wł	no stated the	information on
"I hereby certify that I a cover the cost of this ap that the City of Rockwa permitted to reproduce information."	m the owner for the purpose of this application; all informati- plication, has been paid to the City of Rockwall on this the $\downarrow$ Ill (i.e. "City") is authorized and permitted to provide inform any copyrighted information submitted in conjunction with t	on submitted h L Tay of _ ation containe his application	erein is tru	e and correct is application production is	; and the application $20 \ B \ O$ . By some $100 \ C$ , $100 \ C$	tion fee of \$ <u>2</u> signing this app The City is also <u>esponse to a re</u> PAULA THIBC	quest for public

information."	<u>B</u>
11th The	PAULA THIBODEAUX
Given under my hand and seal of office on this the $10^{\circ}$ day of $\sqrt{10}$ $4^{\circ}$ , 20 $20^{\circ}$ .	NOTARY PUBLIC STATE OF TEXAS
	MY COMM. EXP. 08/28/2023
Owner's Signature Much Illuha	NOTARY ID 13035125-1
Owner's signature Muth Mucha	
Notary Public in and for the State of Texas Javla Thubs dear N	Ay Commission Expires





# City of Rockwall Planning & Zoning Department 385 S. Goliad Street

Planning & Zoning Departme 385 S. Goliad Street Rockwall, Texas 75032 (P): (972) 771-7745 (W): www.rockwall.com The City of Rockwall GIS maps are continually under development and therefore subject to change without notice. While we endeavor to provide timely and accurate information, we make no guarantees. The City of Rockwall makes no warranty, express or implied, including warranties of merchantability and fitness for a particular purpose. Use of the information is the sole responsibility of the user.

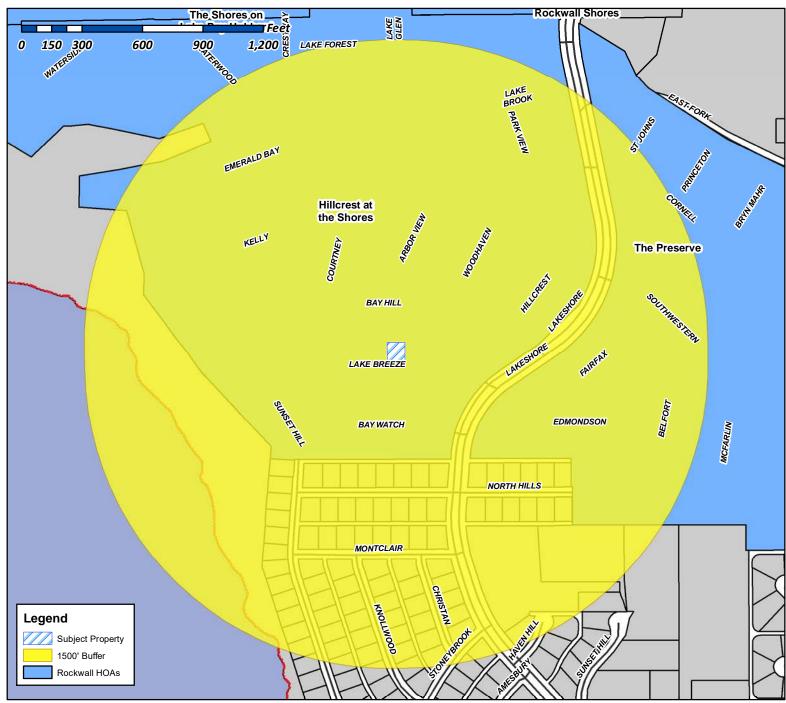


**City of Rockwall** 



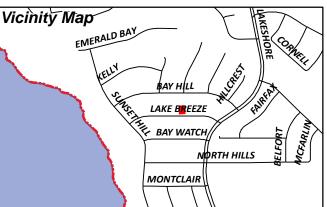
Planning & Zoning Department 385 S. Goliad Street Rockwall, Texas 75087 (P): (972) 771-7745 (W): www.rockwall.com The City of Rockwall GIS maps are continually under development and therefore subject to change without notice. While we endeavor to provide timely and accurate information, we make no guarantees. The City of Rockwall makes no warranty, express or implied, including warranties of merchantability and fitness for a particular purpose. Use of the information is the sole responsibility of the user.





Case Number:Z2020-030Case Name:SUP for 1748 Lake Breeze DriveCase Type:Specific Use PermitZoning:Planned Development District 11<br/>(PD-11)Case Address:1748 Lake Breeze Drive

**Date Created:** 7/17/2020 For Questions on this Case Call (972) 771-7745



From:	Gamez, Angelica
Cc:	Miller, Ryan; Gonzales, David; Henry Lee
Subject:	Neighborhood Notification Program
Date:	Tuesday, July 21, 2020 10:14:35 AM
Attachments:	HOA Map (07.17.2020).pdf Public Notice (07.20.2020).pdf

HOA/Neighborhood Association Representative:

Per your participation in the <u>Neighborhood Notification Program</u>, you are receiving this notice to inform your organization that a zoning case has been filed with the City of Rockwall that is located within 1,500-feet of the boundaries of your neighborhood. As the contact listed for your organization, you are encouraged to share this information with the residents of your subdivision. Please find the attached map detailing the property requesting to be rezoned in relation to your subdivision boundaries. Additionally, below is the summary of the zoning case that will be published in the Rockwall Herald Banner on <u>Friday</u>, July 31, 2020. The Planning and Zoning Commission will hold a public hearing on <u>Tuesday</u>, August 11, 2020 at 6:00 PM, and the City Council will hold a public hearing on <u>Monday</u>, August 17, 2020 at 6:00 PM. Both hearings will take place at 6:00 PM at City Hall, 385 S. Goliad, Rockwall, TX 75087.

All interested parties are encouraged to submit public comments via email to <u>Planning@rockwall.com</u> at least 30 minutes in advance of the meeting. Please include your name, address, and the case number your comments are referring to. These comments will be read into the record during each of the public hearings. Additional information on all current development cases can be found on the City's website:

https://sites.google.com/site/rockwallplanning/development/development-cases.

Z2020-030: SUP for an Accessory Building at 1748 Lake Breeze Drive

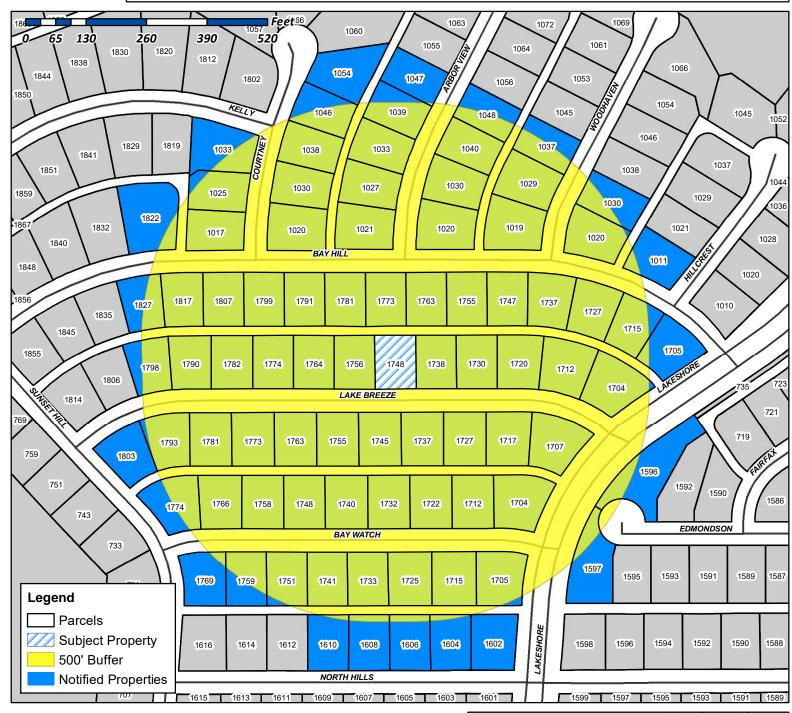
Hold a public hearing to discuss and consider a request by Mark Klecha for the approval of a <u>Specific</u> <u>Use Permit (SUP)</u> for an accessory building that exceeds the maximum square footage on a 0.2297acre parcel of land identified as Lot 6, Block O, Hillcrest Shores Addition, City of Rockwall, Rockwall County, Texas, zoned Planned Development District 11 (PD-11) for Single-Family 10 (SF-10) District land uses, addressed as 1748 Lake Breeze Drive, and take any action necessary.

Thank you,

# Angelíca Gamez

Planning & Zoning Coordinator City of Rockwall 972.771.7745 Office 972.772.6438 Direct http://www.rockwall.com/planning/ City of Rockwall Planning & Zoning Department

Planning & Zoning Department 385 S. Goliad Street Rockwall, Texas 75087 (P): (972) 771-7745 (W): www.rockwall.com The City of Rockwall GIS maps are continually under development and therefore subject to change without notice. While we endeavor to provide timely and accurate information, we make no guarantees. The City of Rockwall makes no warranty, express or implied, including warranties of merchantability and fitness for a particular purpose. Use of the information is the sole responsibility of the user.



Case Number:Z2020-030Case Name:SUP for 1748 Lake Breeze DriveCase Type:Specific Use PermitZoning:Planned Development District 11<br/>(PD-11)Case Address:1748 Lake Breeze Drive

Date Created: 7/22/2020 For Questions on this Case Call (972) 771-7745



CURRENT RESIDENT 1011 HILLCREST ROCKWALL, TX 75087

DORN KEITH 1020 ARBOR VIEW PL ROCKWALL, TX 75087

LOGAN WINFRED BART & TRACEY 1021 ARBOR VIEW PL ROCKWALL, TX 75087

BEUSELING JOHN MARTIN & GLORIA LYNN 1029 WOODHAVEN CIR ROCKWALL, TX 75087

> CORRIGAN DERRICK & STEFANIE 1030 WOODHAVEN CIRCLE ROCKWALL, TX 75087

WARD PATRICK C 1037 WOODHAVEN CIRCLE ROCKWALL, TX 75087

MAY RICHARD A & LISA A 1040 ARBOR VIEW PL ROCKWALL, TX 75087

PETTIT PAUL & PAMELA 1048 ARBOR VIEW PL ROCKWALL, TX 75087

SUCHAND HAROLD A AND SUSAN W 1596 EDMONDSON TR ROCKWALL, TX 75087

> KLUTTS BEN A JR & JULIE C 1604 N HILLS DR ROCKWALL, TX 75087

ANDERSON SALLY LESIL & STEVE 1017 COURTNEY CIRCLE ROCKWALL, TX 75087

SANDMAN DAVID & VALERIE 1020 COURTNEY CIR ROCKWALL, TX 75087

MAURHOFF MARGARET L AND MICHAEL J VEREB 1025 COURTNEY CIRCLE ROCKWALL, TX 75087

BENAVIDES RAPHAEL G & MARY A 1030 ARBOR VIEW PL ROCKWALL, TX 75087

ABRAMSKY SAMUEL & CHRISTI 1033 ARBOR VIEW PL ROCKWALL, TX 75087

> BEATY SUSAN J 1038 COURTNEY CR ROCKWALL, TX 75087

SMETANA JOSEPH JR & ANGEL P 1046 COURTNEY CIR ROCKWALL, TX 75087

WRIGHT LARRY G & JENNIFER 1054 COURTNEY CIRCLE ROCKWALL, TX 75087

JONES LALANII 1597 EDMONDSON TRAIL ROCKWALL, TX 75087

CURRENT RESIDENT 1604 NORTH HILLS ROCKWALL, TX 75087 CURRENT RESIDENT 1019 WOODHAVEN ROCKWALL, TX 75087

HAUER MELVIN C & VIRGINIA L 1020 WOODHAVEN CIRCLE ROCKWALL, TX 75087

WEBER MATTHEW J AND THERESA M 1027 ARBOR VIEW PL ROCKWALL, TX 75087

MULLINAX STEVE WAYNE & DEBBIE S 1030 COURTNEY CIR ROCKWALL, TX 75087

> FLEMING ERIC AND DEIDRE 1033 COURTNEY CIR ROCKWALL, TX 75087

> > CURRENT RESIDENT 1039 ARBOR VIEW ROCKWALL, TX 75087

RESTER J TREVER & MICHELLE 1047 ARBOR VIEW PL ROCKWALL, TX 75087

MATHIAS ERIC J & ROBIN A 1514 MALLARD HVN SAN ANTONIO, TX 78260

> CURRENT RESIDENT 1602 NORTH HILLS ROCKWALL, TX 75087

WATSON MATTHEW W & JAMIE D 1606 NORTH HILLS DRIVE ROCKWALL, TX 75087 **CONNALLY DAVID & VICKIE** 1608 N HILLS DR ROCKWALL, TX 75087

JOHNSON CLARENCE R & CASANDRA L 1704 BAY WATCH DR ROCKWALL, TX 75087

> **RYAN JEFFREY & DARLA** 1705 BAYHILL DR ROCKWALL, TX 75087

VAUGHN STEPHEN MICHAEL 1712 LAKE BREEZE DR ROCKWALL, TX 75087

SIMPSON RODNEY KEITH 1717 LAKE BREEZE DR ROCKWALL, TX 75087

**HIETBRINK BERNARD D & MELISSA L** 1725 BAY WATCH DR ROCKWALL, TX 75087

HIGGINS BRADLEY STEPHEN AND AMANDA JO BURT HIGGINS 1730 LAKE BREEZE DR ROCKWALL, TX 75087

LOCKWOOD CHARLES DOUGLAS 1737 BAYHILL DR ROCKWALL, TX 75087

> TUBBS LAJUAN C 1740 BAY WATCH DR ROCKWALL, TX 75087

**BRADLEY TAMMY JEAN** 1747 BAY HILL DR ROCKWALL, TX 75087

CONFIDENTIAL **1610 NORTH HILLS DRIVE** ROCKWALL, TX 75087

CURRENT RESIDENT 1704 LAKE BREEZE ROCKWALL, TX 75087

CONFIDENTIAL **1707 LAKE BREEZE DRIVE** ROCKWALL, TX 75087

WHITAKER MARTIN & DORIS 1715 BAY WATCH DR ROCKWALL, TX 75087

**1720 LAKE BREEZE DRIVE** ROCKWALL, TX 75087

CURRENT RESIDENT 1727 BAY HILL ROCKWALL, TX 75087

1732 BAY WATCH

BOWEN RONALD L & DEANNA K 1737 LAKE BREEZE DR ROCKWALL, TX 75087

LANZONE FAMILY LIVING TRUST CHRIS A LANZONE AND DIANE M LANZONE-TRUSTEES 1741 BAY WATCH DRIVE ROCKWALL, TX 75087

> SISKA JAMES W & RITA F 1748 BAY WATCH DR ROCKWALL, TX 75087

**BAUCHMAN NANCY** 16631 MALCOLM LN YORBA LINDA, CA 92886

LYNCH CHRISTOPHER J 1705 BAY WATCH DRIVE ROCKWALL, TX 75087

PAULSEN LOGAN & BRANDI A 1712 BAY WATCH DRIVE ROCKWALL, TX 75087

> **REPMAN MARK &** MICHELLE BASTIDAS 1715 BAYHILL DR ROCKWALL, TX 75087

**KEETON KENNETH W & REBECCA** 1722 BAY WATCH DR ROCKWALL, TX 75087

**KETON JAMES H & JEANNETTE S** 1727 LAKE BREEZE DR ROCKWALL, TX 75087

WHALIN GREGORY L & TERRI B 1733 BAY WATCH DR ROCKWALL, TX 75087

**BYROM JOHNNY R & LYNETTE** 1738 LAKE BREEZE DR ROCKWALL, TX 75087

> **GEHRING CAROLYN S** 1745 LAKE BREEZE DR ROCKWALL, TX 75087

KLECHA MARK AND ANGELA 1748 LAKE BREEZE DR ROCKWALL, TX 75087

ROCKWALL, TX 75087

CURRENT RESIDENT

PEDDIE STACIE

AKARD ARTHUR F & DANA D 1751 BAY WATCH DR ROCKWALL, TX 75087

BOONE WILLIAM R JR & KYOKO N 1756 LAKE BREEZE DR ROCKWALL, TX 75087

> LOWNDES ROBERT 1763 BAYHILL DR ROCKWALL, TX 75087

> CURRENT RESIDENT 1766 BAY WATCH ROCKWALL, TX 75087

**MEYN RICHARD B & CATHERINE** MEYN FAMILY TRUST 1773 LAKE BREEZE DR ROCKWALL, TX 75087

MOORE KERMIT T & GWENDOLYN R 1781 BAYHILL DR ROCKWALL, TX 75087

> CURRENT RESIDENT 1790 LAKE BREEZE ROCKWALL, TX 75087

**DAVENPORT JAMES & MARYBETH** 1798 LAKE BREEZE DR ROCKWALL, TX 75087

> CURRENT RESIDENT 1807 BAY HILL ROCKWALL, TX 75087

KHABAZ ALLEN BLEEDO 1827 BAYHILL DR ROCKWALL, TX 75087

THOMPSON RONALD G & CAROLYN E 1755 BAYHILL DR ROCKWALL, TX 75087

> CURRENT RESIDENT 1758 BAY WATCH ROCKWALL, TX 75087

> LONDON REV TR 1763 LAKE BREEZE DR ROCKWALL, TX 75087

**JACOBSON BRUCE ALLEN & MARGARET** 1769 BAY WATCH DR ROCKWALL, TX 75087

HAMILTON DOUGLAS C & JANET K 1774 BAY WATCH DR ROCKWALL, TX 75087

> PERALES LIVING TRUST **1781 LAKE BREEZE DRIVE** ROCKWALL, TX 75087

**BARBER TRUMAN JOSEPH & BARBARA** 1791 BAYHILL DR ROCKWALL, TX 75087

DAVIS JIMMY GOLAN AND TATIANA **KAPOUSTINA-DAVIS 1817 BAYHILL DRIVE** ROCKWALL, TX 75087

REED LARRY K 18333 ROE HAMPTON #323 DALLAS, TX 75252

BARKER MARK A 1755 LAKE BREEZE DR ROCKWALL, TX 75087

WITTIG MILTON G & CYNTHIA J 1759 BAY WATCH DR ROCKWALL, TX 75087

> CURRENT RESIDENT 1764 LAKE BREEZE ROCKWALL, TX 75087

**SMITH JAMES & JULIE** 1773 BAYHILL DR ROCKWALL, TX 75087

**GUZMAN PATRICIA MARGARITA & THANH** NGUYEN HOANG **1774 LAKE BREEZE DRIVE** ROCKWALL, TX 75087

> HOLCOMB RICHARD & KATHY 1782 LAKE BREEZE DR ROCKWALL, TX 75087

KING DOROTHY 1793 LAKE BREEZE DRIVE ROCKWALL, TX 75087

CURRENT RESIDENT 1803 LAKE BREEZE ROCKWALL, TX 75087

CURRENT RESIDENT 1822 BAY HILL ROCKWALL, TX 75087

LAZY DALE PARTNERS LP 202 N SAN JACINTO ST ROCKWALL, TX 75087

**VESTAL JEANETTE & ALSON** 1799 BAYHILL DR ROCKWALL, TX 75087

AMERICAN HOMES 4 RENT PROPERTIES TWO LLC 30601 AGOURA ROAD SUITE 200 AGOURA HILLS, CA 91301

> OH SINEUI 5050 QUORUM DRIVE SUITE 610 DALLAS, TX 75254

CRETTI DANIEL AND MARTHA TRUST 550 S SILVERADO WAY ANAHEIM, CA 92807 CUTLER ELDON GEORGE & THALIA LONE 40161 E 179TH STREET KINGSVILLE, MO 64061

MATSUMOTO SHINTARO C/O OPEN HOUSE CO. LTD 5050 QUORUM DRIVE SUITE 610 DALLAS, TX 75254

> WILLIS RUTH HAYNES 6168 PRESTONDELL DR DALLAS, TX 75240

VILLARREAL GLORIA M & JOSE C 4914 W 106TH ST OAK LAWN, IL 60453

OPEN HOUSE TEXAS REALTY & INVESTMENTS LLC 5050 QUORUM DRIVE SUITE 120 DALLAS, TX 75254

> BREEN ROBERT AND LAURA 661 JUSTIN RD ROCKWALL, TX 75087

TOM MANLEY PROPERTIES INC 915 SUNSET HILL DRIVE ROCKWALL, TX 75087 PUBLIC NOTICE

CITY OF ROCKWALL PLANNING AND ZONING DEPARTMENT PHONE: (972) 771-7745 EMAIL: PLANNING@ROCKWALL.COM

Property Owner and/or Resident of the City of Rockwall:

You are hereby notified that the City of Rockwall Planning and Zoning Commission and City Council will consider the following application:

#### Case No. Z2020-030: SUP for an Accessory Building at 1748 Lake Breeze Drive

Hold a public hearing to discuss and consider a request by Mark Klecha for the approval of a Specific Use Permit (SUP) for an accessory building that exceeds the maximum square footage on a 0.2297-acre parcel of land identified as Lot 6, Block O, Hillcrest Shores Addition, City of Rockwall, Rockwall County, Texas, zoned Planned Development District 11 (PD-11) for Single-Family 10 (SF-10) District land uses, addressed as 1748 Lake Breezy Drive, and take any action necessary.

For the purpose of considering the effects of such a request, the Planning and Zoning Commission will hold a public hearing on <u>Tuesday, August 11,</u> <u>2020 at 6:00 PM</u>, and the City Council will hold a public hearing on <u>Monday, August 17, 2020 at 6:00 PM</u>. These hearings will be held in the City Council Chambers at City Hall, 385 S. Goliad Street.

As an interested property owner, you are invited to attend these meetings. If you prefer to express your thoughts in writing please return the form to:

Ryan Miller Rockwall Planning and Zoning Dept. 385 S. Goliad Street Rockwall, TX 75087

You may also email your comments to the Planning Department at planning@rockwall.com. If you choose to email the Planning Department please include your name and address for identification purposes.

Your comments must be received by <u>Monday, August 17, 2020 at 4:00 PM</u> to ensure they are included in the information provided to the City Council.

Sincerely,

Ryan Miller, AICP

Director of Planning & Zoning

MORE INFORMATION ON THIS CASE CAN BE FOUND AT: https://sites.google.com/site/rockwallplanning/development/development-cases

 PLEASE RETURN THE BELOW FORM

#### Case No. Z2020-030: SUP for an Accessory Building at 1748 Lake Breeze Drive

#### Please place a check mark on the appropriate line below:

□ I am in favor of the request for the reasons listed below.

□ I am opposed to the request for the reasons listed below.

V	a	r	ľ	l	e	

Address:

Tex. Loc. Gov. Code, Sec. 211.006 (d) If a proposed change to a regulation or boundary is protested in accordance with this subsection, the proposed change must receive, in order to take effect, the affirmative vote of at least three-fourths of all members of the governing body. The protest must be written and signed by the owners of at least 20 percent of either: (1) the area of the lots or land covered by the proposed change; or (2) the area of the lots or land immediately adjoining the area covered by the proposed change; or (2) the area of the lots or land immediately adjoining the area covered by the proposed change and extending 200 feet from that area.

PLEASE SEE LOCATION MAP OF SUBJECT PROPERTY ON THE BACK OF THIS NOTICE





# Zoning & Specific Use Permit Input Form

#### Case Number \*

Please provide the Case Reference Number of the Zoning or Specific Use Permit (SUP) request that you are providing input on (Example: Z2019-001).

Z2020\_030

Please place a check mark on the appropriate line below: \*

I am in favor of the request.

I am in opposition to the request.

Please provide any additional information concerning your support or opposition to the request.

It does not cause any problems in our neighborhood.

**Respondent Information** 

Please provide your information.

First Name \*

William and Kyoko

Last Name \*

Boone

## Address \*

1756 Lake Breeze Dr
City *
Rockwall
State *
ТХ
Zip Code *
75087
Email Address *
wrboone@hotmail.com
Phone Number
214-641-2988

Please check all that apply: *
I live nearby the proposed Zoning or Specific Use Permit (SUP) request.
I work nearby the proposed Zoning or Specific Use Permit (SUP) request.
I own property nearby the proposed Zoning or Specific Use Permit (SUP) request.
I own a business nearby the proposed Zoning or Specific Use Permit (SUP) request.
Other:

How did you hear about this Zoning or Specific Use Permit (SUP) request? \*

I received a property owner notification in the mail.

- I read about the request on the City's website.
- I saw a zoning sign on the property.
- I read about the request in the Rockwall Herald Banner.
- My neighbors told me about the request.
  - Other:

This content is neither created nor endorsed by Google.



Mark Klecha 1748 Lake Breeze Drive Rockwall, TX 75087

To the Committee Board,

Thank You for taking the time to consider my special use permit application. I wanted to write to the board to explain my situation in hopes that it will answer any questions you may have on my project.

A quick background on what I am trying to do. I have been completing multiple home improvement projects around my home while I have the down time with the current pandemic situation; a new fence and an added driveway to be exact. During a pre-pour concrete inspection, I asked the Rockwall City Inspector to take a look at a potential location in my yard for a detached garage/workshop to get his inputs on what the requirements would be to build it. Because my yard has a drastic slope to it, he said this location would require an addition of a retaining wall and a concrete slab. He explained the property line set backs and how far the structure would need to be from our home. As well as all the precautions for underground water, sewer, gas and electric, which I had the city come out and inspect before I began the project. The inspector also showed me where to find additional information for specific permit requirements on the Rockwall website, which is what I have used as a template to start my project.

Armed with this knowledge I pulled permits for the retaining wall and concrete slab, all of which were approved by the city. That work is now complete and can be seen in the attached photos. I am finishing up the stone veneer around my concrete retaining wall and plan to have the final inspection done upon completion of the stonework. The concrete slab is also complete and has been finalized by the city. I have been fully transparent about my intentions to build this structure and have asked many questions along the way to ensure I was doing it according to city requirements. It wasn't until now that anyone mentioned the square footage limitations I was going to run into.

Fast forward to now. I applied for the permit to begin building the structure and this is where things took a surprise turn for my project. This is technically a detached garage, which affords me up to a 625 sq/ft structure per the city permit requirements. However, I was told in order to permit it as a detached garage, I would need a 12' wide driveway poured to the garage door (which is not mentioned anywhere on the "City of Rockwall Permit Requirements for Residential Portable, Accessory Buildings, Detached Garages and Carports" page). Due to the location of the structure on my property (see attached site plot), it would not be feasible or aesthetically pleasing to pour that much concrete through my backyard. So because of that one requirement, I must permit this

structure as an accessory building, which now forces me to limit the size of the building to 144 sq/ft. My structure will be approximately 360 sq/ft (see attached plan drawings). So I find myself in a sort of play on words where one allows me to build the structure while also requiring a lot of concrete and the other limits the square footage of the structure. This is why my application is in front of you today. If I wanted to pour a driveway through my backyard, I could technically get a detached garage permit and be able to build the structure without a special use permit. However, that would be cost prohibitive and quite frankly, not at all appealing for my back yard. I would think we can all agree on that?

Having said all of that, please allow me to explain how this structure will be an improvement to my property and all of the precautions I have taken to ensure my neighbors and the location of the structure have been taken into account. I have spoken to my neighbor on that side of my property about my plans and what I am doing. They fully support it and are even willing to sign a letter, if needed, to help this process along. My property also has two large oak trees located in front of and behind where this structure will be built (see attached photos) and they will block the majority of the structure from both the street and alley view. I also have a brand new 8' fence to block it from view as much as it can. I designed the structure to tie in with the architectural elements of our home so that it will not be an eyesore to the neighborhood.

I am asking for your consideration and approval of this permit. I began this project based on the information given to me by the Rockwall City Inspector and the information presented on the Rockwall website for permit requirements. I made large financial decisions based on that information and now find myself in this conundrum of what appears to be, in my opinion, a technicality on words vaguely defining what a structure is and the subsequent surrounding requirements that aren't completely defined on the permit requirements page (i.e. detached garage vs accessory building). At this point I have invested over \$7,000 dollars to build the retaining wall and the concrete slab for this structure. To be denied this special use permit at this point would be very unfortunate and put me in a tough situation.

I am hopeful that you will see my due diligence in using the city professionals and resources prior to beginning this project. I am asking for your help to see this project to its completion.

Again, Thank You for your time and consideration on this matter. If you have any questions or need more information, please contact me at (402) 315-8387 or markklecha@hotmail.com.

Warm Regards,

May Muchy

## CITY OF ROCKWALL PERMIT REQUIREMENTS FOR RESIDENTIAL PORTABLE, ACCESSORY BUILDINGS, DETACHED GARAGES & CARPORTS.

#### A permit is required to erect portable or accessory buildings, detached garages and carports. Requirements are as follows:

- 1. Permit application
- 2. Site plan or property Survey showing the location, size of the building (length, width, height), and the setbacks (distance) from the property line(s) and other structures on the property.
- 3. Buildings with concrete slabs will require two inspections & should not be located over a gas line. Buildings with electrical, Plumbing or mechanical need to be inspected before covered, such as with sheet-rock.
- 4. The permit fee is based on the square footage. .

#### SUBSECTION 7.04: ACCESSORY STRUCTURE DEVELOPMENT STANDARDS

		Accessory Structures & Accessory Buildings						10	
Accessory Structure Development Standards Zoning Districts or Accessory Structure Type		Single Family Estate 1.5 (SFE-1.5) District	Single Family Estate 2.0 (SFE-2.0) District	Single Family Estate 4.0 (SFE-4.0) District	All Other Single Family Zoning Districts (i.e. SF-7, SF-8.4, SF-10, SF-16 &	Two Family (2F) District	Portable Accessory Building 0 SF – 120 SF <sup>8</sup>	Detached Garage	Carports 7 <sup>&amp; 8</sup>
Development Standards  Number of Accessory Structures or		2 <sup>2</sup>	2 <sup>2</sup>	2 <sup>2</sup>	2	1	1	4	
	Specific Accessory Structure	2-	2-	2-	2	1		1	
Maximum SF of Accessory Structure		1,000 <sup>2</sup>	1,000 <sup>2</sup>	1250 <sup>2</sup>	146	100	120	625	500
Rear (Feet)		10	10	10	3	3	3	10	10
Minimum Setbacks	Rear w/ Alleyway (Feet)		204	20 <sup>4</sup>	3	3	3	20	20
Side (Feet)		See Zoning District	See Zoning District	See Zoning District	See Zoning District	3	3	See Zoning District	See Zoning District
Between Buildings (Feet)		10	10	10	6	3	3	10	10
Building Height (Feet)		15	15	15	15	10	10	15	15

#### ADDITIONAL REQUIREMENTS:

Accessory buildings and accessory structures shall be accessory to a residential use and located on the same lot. Unless stipulated above, only two (2) accessory structures are permitted per single-family lot; excluding carports that are integrated into the main accessory structure.

2: If more than one (1) accessory building is proposed or if an accessory building, 625 SF or less, is existing then the maximum accessory building that can be constructed is 400 SF. If there is an existing accessory building greater than 625 SF no additional accessory buildings or structures are permitted.

Accessory buildings and structures shall be architecturally compatible with the primary structure, and be situated behind the front façade of the primary structure.

4. If the accessory building does not have garage doors facing the alleyway the setback is the same as the base zoning district.

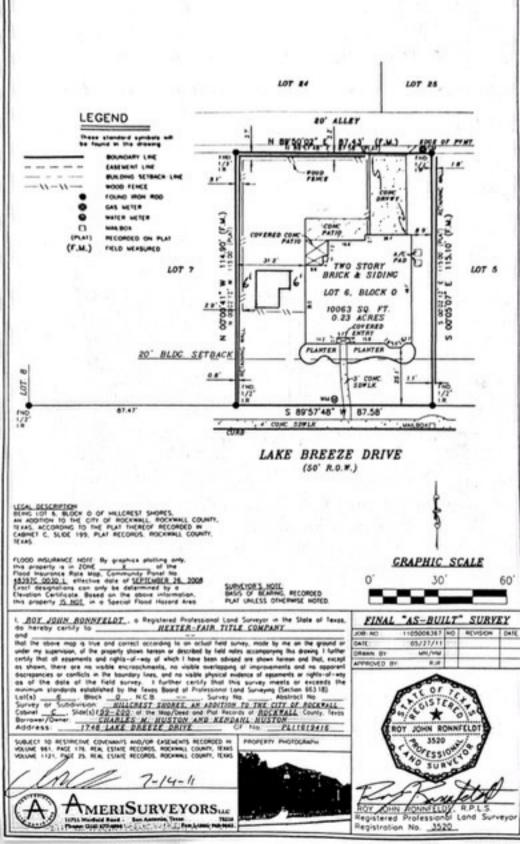
\* 5. Accessory buildings and structures not meeting the size requirements stipulated by the section shall require a Specific Use Permit (SUP).

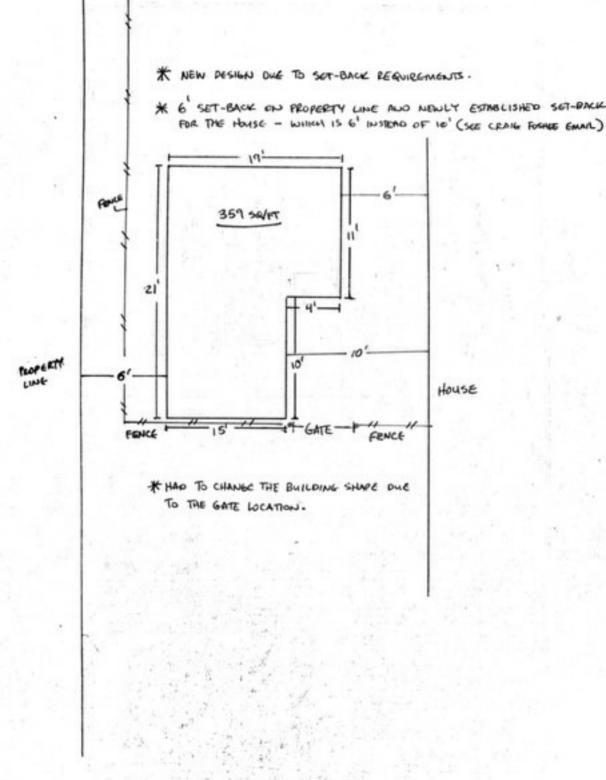
★ 6: Each property shall be permitted one (1) detached garage up to 625 SF and one (1) accessory building up to 144 SF.

7: In residential districts, carports must be open on at least two (2) sides, architecturally integrated into the primary structure, and be located 20-feet behind the corner of the front façade and meet the garage setback adjacent to an alley. Porte-cocheres are not considered carports, and are allowed, if they are attached and integral with the design of the house.

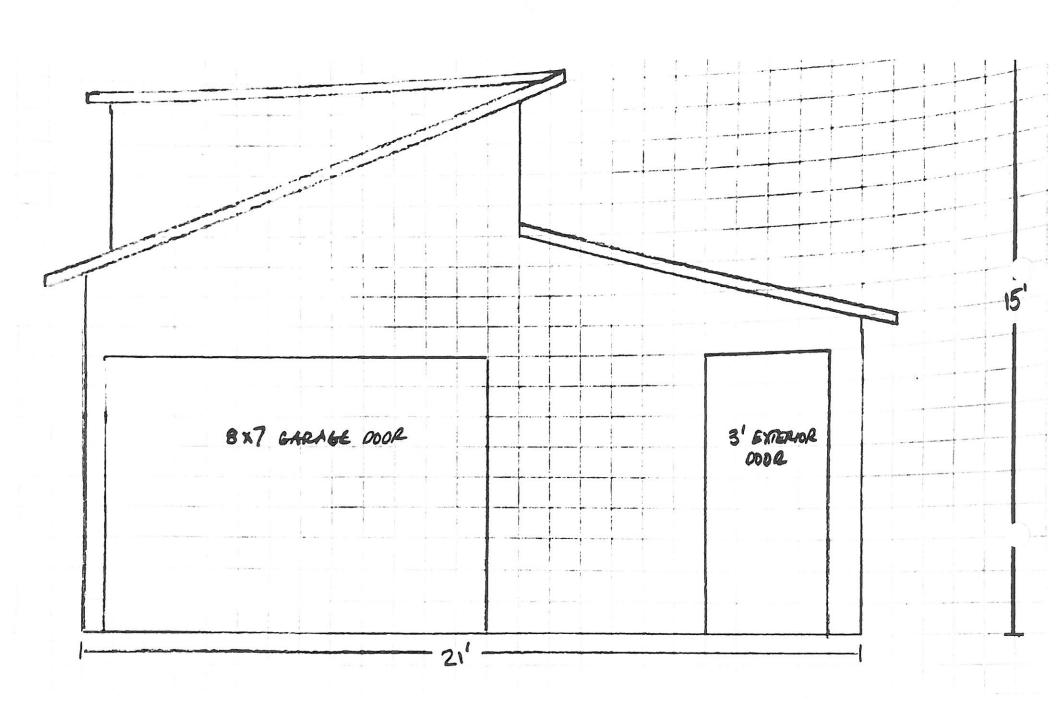
- <sup>7</sup><sup>8</sup>: Two (2) story accessory buildings or structures shall be prohibited.
- <sup>9</sup>: Shall include a minimum of one (1) garage bay door large enough to pull a standard size motor vehicle through.

\* NO MENTION OF REQUIRED 12 FOOT DRIVEWAY TO QUALIFY AS A "DETACHED GARAGE" \* NOTE 5 IS SORT OF HIDDEN AND NOTE & MAKES IT ARGEAR THAT I WAS MEETING THE INTENT WITH MY STRUCTURE.

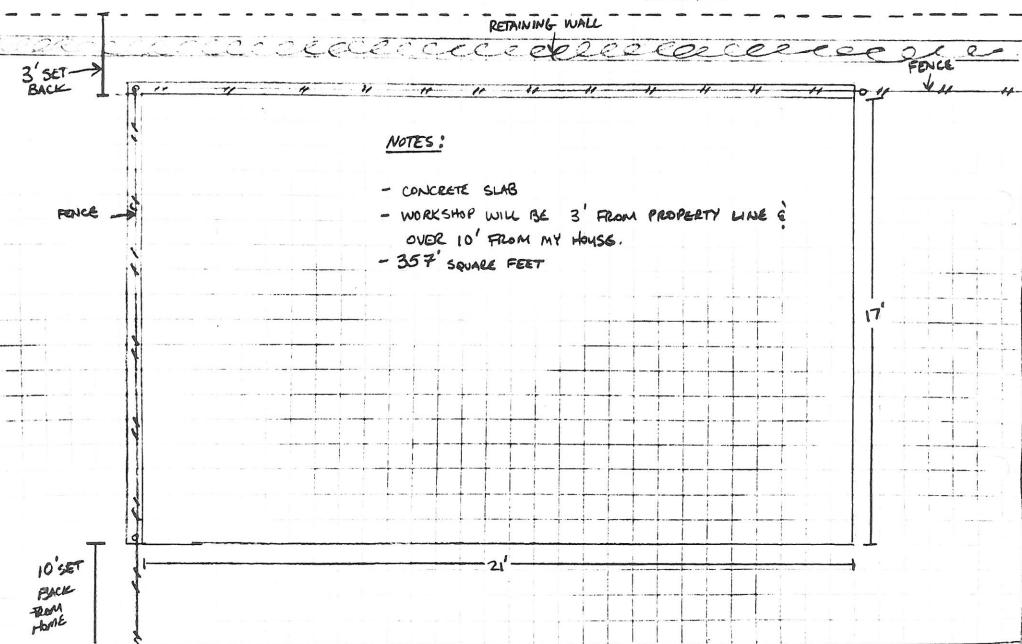




E EXPOOR DESCRIPTION 21x17x15' WORKSHOP W/ SPLIT ROOF & ß GAPNIE DORMER FOR ADDITIONAL ATTIC STORAGE . - SMART SIDING - METAL ROOF - 274 CONSTRUCTION FOR WALLS - SPRAY FORMED INSULATION 16" ON CENTER. - 2×6 FOR ROOF RAFTERS (16" ON CENTER) - BUILT ON A CONCRETE SLAB - 2X12 LVL BEAMS FOR ROOF RIDGE BEAM ( 2 SANDWICHED TO MAKE A YYR BEAM) 17




PROPERTY LINE



\* STRUCTURE WILL BE MOSTLY COUERED WITH FENCE AND OAK TREES FROM THE FRONT AND BACK.

Yau in



### **CITY OF ROCKWALL**

## ORDINANCE NO. 20-XX

#### SPECIFIC USE PERMIT NO. S-XXX

AN ORDINANCE OF THE CITY COUNCIL OF THE CITY OF ROCKWALL, TEXAS, AMENDING THE UNIFIED DEVELOPMENT CODE (UDC) [ORDINANCE NO. 20-02] OF THE CITY OF ROCKWALL AND PLANNED DEVELOPMENT DISTRICT 11 (PD 11), ROCKWALL COUNTY, TEXAS, AS PREVIOUSLY AMENDED, SO AS TO GRANT A SPECIFIC USE PERMIT (SUP) TO ALLOW AN ACCESSORY BUILDING THAT EXCEEDS THE MAXIMUM ALLOWABLE SIZE ON A 0.2297-ACRE PARCEL OF LAND, IDENTIFIED AS LOT 6, BLOCK O, HILLCREST SHORES ADDITION, CITY OF ROCKWALL, ROCKWALL COUNTY, TEXAS; AND MORE SPECIFICALLY DEPICTED AND DESCRIBED IN EXHIBIT 'A' OF THIS ORDINANCE: PROVIDING FOR SPECIAL CONDITIONS: PROVIDING FOR A PENALTY OF FINE NOT TO EXCEED THE SUM OF TWO THOUSAND DOLLARS (\$2,000.00) FOR EACH OFFENSE: PROVIDING FOR A SEVERABILITY CLAUSE: PROVIDING FOR A REPEALER CLAUSE; PROVIDING FOR AN EFFECTIVE DATE.

**WHEREAS**, the City has received a request from Mark Klecha for the approval of a Specific Use Permit (SUP) to allow an Accessory Building that exceeds the maximum allowable size on a 0.2297-acre parcel of land being described as Lot 6, Block O, Hillcrest Shores Addition, City of Rockwall, Rockwall County, Texas, zoned Planned Development District 11 (PD-11) for Single-Family 10 (SF-10) District land uses, addressed as 1748 Lake Breeze Drive, and being more specifically depicted and described in *Exhibit 'A'* of this ordinance, which herein after shall be referred to as the *Subject Property* and incorporated by reference herein; and

**WHEREAS**, the Planning and Zoning Commission of the City of Rockwall and the governing body of the City of Rockwall, in compliance with the laws of the State of Texas and the ordinances of the City of Rockwall, have given the requisite notices by publication and otherwise, and have held public hearings and afforded a full and fair hearing to all property owners generally, and to all persons interested in and situated in the affected area and in the vicinity thereof, the governing body in the exercise of its legislative discretion has concluded that the Unified Development Code (UDC) [Ordinance No. 20-02] and Planned Development District 11 (PD-11) of the City of Rockwall should be amended as follows:

**NOW, THEREFORE, BE IT ORDAINED** by the City Council of the City of Rockwall, Texas;

**SECTION 1.** That the Unified Development Code (UDC) [Ordinance No. 20-02] of the City of Rockwall, as heretofore amended, be and the same is hereby amended so as to grant a Specific Use Permit (SUP) allowing an Accessory Building as stipulated by Subsection 07.04, Accessory Structure Development Standards, of Article 05, District Development Standards, of the Unified Development Code (UDC) [Ordinance No. 20-02] on the Subject Property, and,

**SECTION 2.** That the Specific Use Permit (SUP) shall be subject to the requirements set forth

in Subsection 07.04, Accessory Structure Development Standards, of Article 05, District Development Standards, of the Unified Development Code (UDC) [Ordinance No. 20-20] -- as heretofore amended and as may be amended in the future --, and with the following conditions:

## 2.1. OPERATIONAL CONDITIONS

The following conditions pertain to the operation of an *Accessory Building* on the *Subject Property* and conformance to these conditions are required for continued operations:

- (1) The Accessory Building shall generally conform to the concept plan and the conceptual building elevations depicted in *Exhibits 'B'* & 'C' of this ordinance.
- (2) The Accessory Building shall not exceed a maximum size of 360 SF.
- (3) The subject property shall not have more than two (2) accessory building.

## 2.2. COMPLIANCE

Approval of this ordinance in accordance with Subsection 02.02, *Specific Use Permits (SUP)*, of Article 11, *Development Applications and Review Procedures*, of the Unified Development Code (UDC) will require compliance to the following:

(1) Upon obtaining a Building Permit, should the homeowner fail to meet the minimum operational requirements set forth herein and outline in the Unified Development Code (UDC), the City Council may (after proper notice) initiate proceedings to revoke the Specific Use Permit (SUP) in accordance with Section 2.02(F), Revocation, of Article 11, Development Applications and Review Procedures, of the Unified Development Code (UDC).

**SECTION 3.** That the official zoning map of the City be corrected to reflect the changes in zoning described herein.

**SECTION 4.** That all ordinances of the City of Rockwall in conflict with the provisions of this ordinance be, and the same are hereby repealed to the extent of that conflict.

**SECTION 5.** Any person, firm, or corporation violating any of the provisions of this ordinance shall be deemed guilty of a misdemeanor and upon conviction shall be punished by a penalty of fine not to exceed the sum of *TWO THOUSAND DOLLARS (\$2,000.00)* for each offence and each and every day such offense shall continue shall be deemed to constitute a separate offense.

**SECTION 6.** If any section or provision of this ordinance or the application of that section or provision to any person, firm, corporation, situation or circumstance is for any reason judged invalid, the adjudication shall not affect any other section or provision of this ordinance or the application of any other section or provision to any other person, firm, corporation, situation or circumstance, and the City Council declares that it would have adopted the valid portions and applications of the ordinance without the invalid parts and to this end the provisions of this ordinance shall remain in full force and effect.

**SECTION 7.** That this ordinance shall take effect immediately from and after its passage.

PASSED AND APPROVED BY THE CITY COUNCIL OF THE CITY OF ROCKWALL, TEXAS, THIS THE  $8^{TH}$  DAY OF SEPTEMBER, 2020.


ATTERT.	Jim Pr	uitt, <i>Mayor</i>	
ATTEST:			
Kristy Cole, <i>City Secretary</i>			
APPROVED AS TO FORM:			
Frank J. Garza, <i>City Attorney</i>			
1 <sup>st</sup> Reading: <u>August 17, 2020</u>			
2 <sup>nd</sup> Reading: <u>September 8, 2020</u>			
	6		
Z2020-030: SUP for Accessory Building Ordinance No. 20- <mark>XX</mark> ; SUP # S-2 <mark>XX</mark>	Page   3		City of Rockwall, Texas

#### Exhibit 'A' Zoning Exhibit

<u>Address:</u> 1748 Lake Breezy Drive <u>Legal Description:</u> Lot 6, Block O, Hillcrest Shores Addition

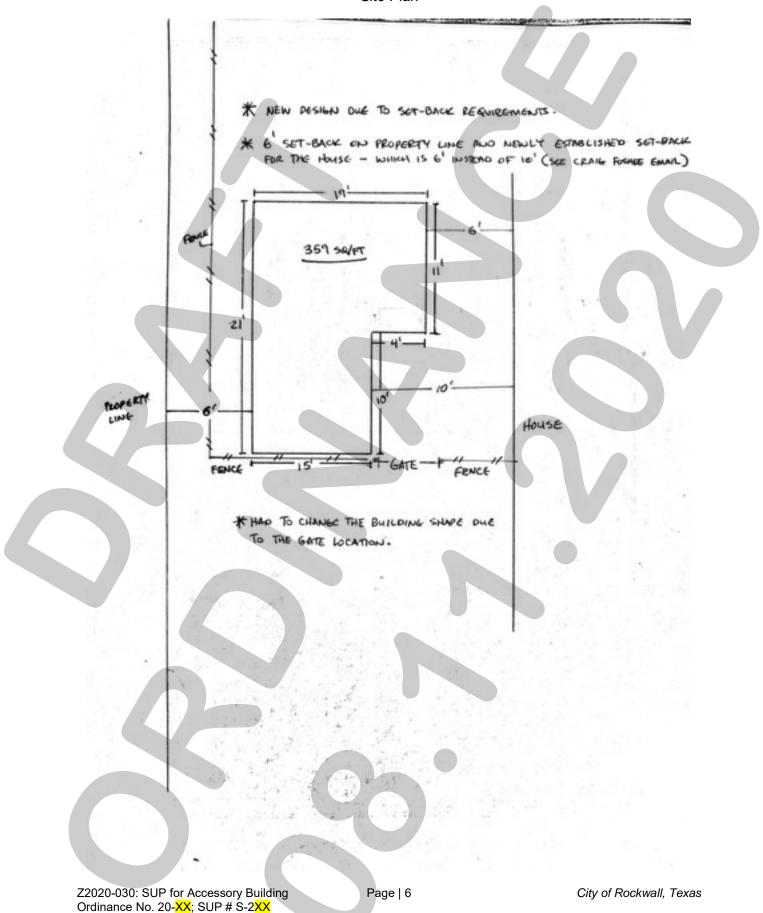


Exhibit 'B': Site Plan



Z2020-030: SUP for Accessory Building Ordinance No. 20-XX; SUP # S-2XX City of Rockwall, Texas

Exhibit 'B': Site Plan



### Exhibit 'C': Conceptual Building Elevations


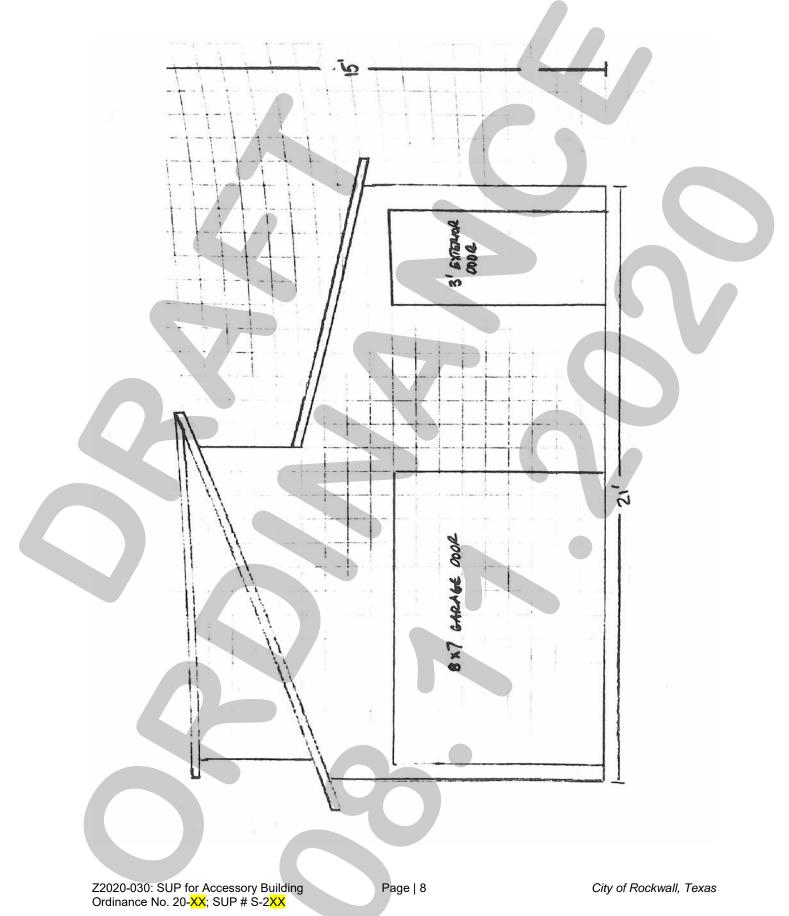


Exhibit 'C': Conceptual Building Elevations





## CITY OF ROCKWALL PLANNING AND ZONING COMMISSION MEMORANDUM

PLANNING AND ZONING DEPARTMENT 385 S. GOLIAD STREET • ROCKWALL, TX 75087 PHONE: (972) 771-7745 • EMAIL: PLANNING@ROCKWALL.COM

TO:	Planning and Zoning Commission
FROM:	Ryan Miller, Director of Planning and Zoning
DATE:	August 11, 2020
SUBJECT:	Z2020-031; Amendment to Planned Development District 79 (PD-79) [the Saddle Star South Subdivision]

On January 4, 2016, the City Council adopted *Ordinance No. 16-07* establishing Planned Development District 79 (PD-79), which is also known as the Saddle Star South Subdivision [*Case No. Z2016-015*]. This subdivision is generally located east of the intersection of Hays Lane and John King Boulevard. At the time of approval, the Saddle Star South Subdivision allowed 113, 70' x 125' lots. The garage orientation for these lots was to be either a *traditional swing* (*or 'j' swing*) or *recessed front entry* (*i.e. 20-feet behind the front façade of the primary structure*). Both of these garage configurations adhered to the requirements of the Unified Development Code (UDC).

On October 14, 2016, the applicant -- *Pat Atkins of KPA Consulting, Inc.* -- submitted a request to amend Planned Development District 79 (PD-79) [*Ordinance No. 16-07*] to add an additional 25, 70' x 125' lots, increasing the total number of lots to 138 lots [*Case No. Z2016-036*]. In addition, the applicant also requested to allow 80% of the lots to have a *flat front entry* (*i.e. where the front of the garage is flush with the front of the house*) garage orientation, with the remaining 20% of the lots retaining the *traditional swing* or '*j*' swing garage orientation. On June 6, 2016, the City Council approved *Ordinance No. 16-39*, which granted the additional lots; however, only allowed 50% of the lots the *flat front entry* garage orientation in lieu of the 80% that was requested. Staff should note that at the time this was approved (*and currently*), no other developments north of IH-30 have received approval for more than 20% *flat front entry* garage orientation.

On September 13, 2020, the applicant submitted a subsequent request to amend Planned Development District 79 (PD-79) to add an additional 38 lots (*i.e. 33, 80' x 125' and five [5], 70' x 125*), increasing the total number of lots to 176 lots [*Case No. Z2019-021*]. All of the proposed 80' x 125' lots (*i.e. the Type 'B'*) were to have a *traditional swing* or 'j' swing garage orientation. This request was approved by the City Council on November 4, 2019 by *Ordinance No. 19-40*.

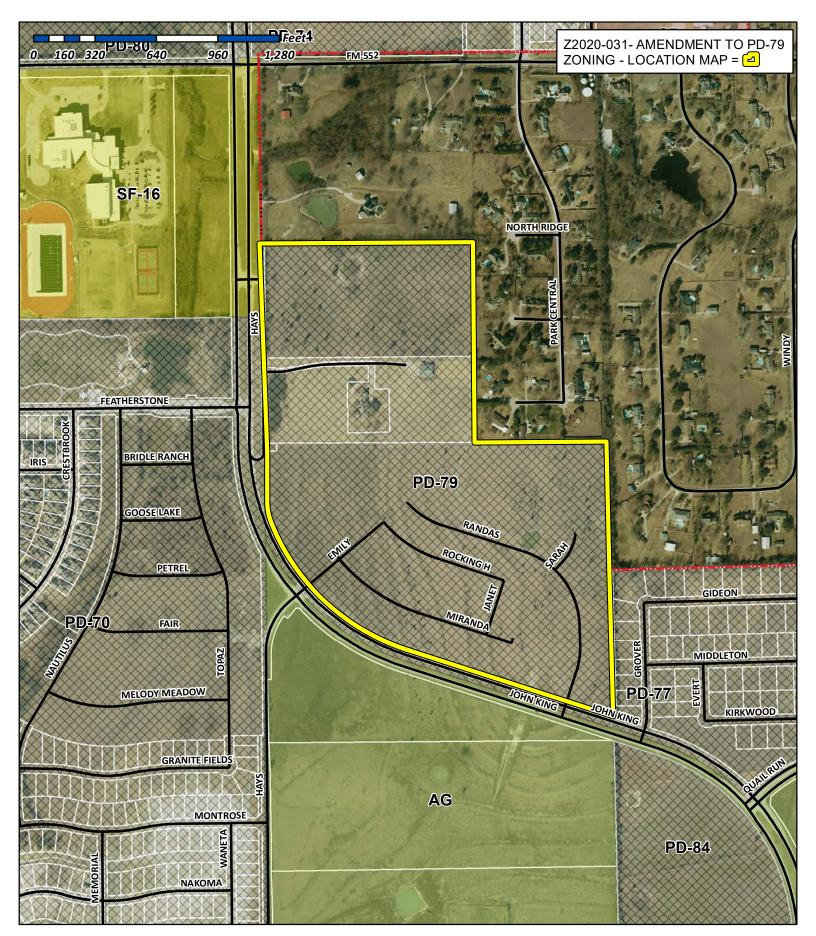
On July 17, 2020, the applicant submitted another request to amend Planned Development District 79 (PD-79) for the purpose of changing the garage orientation of the *Type 'B'* lots. Specifically, the applicant would like the ability to have 30% of the lots in a *flat front entry* garage format and the remaining 70% to be in either a *traditional swing* or *modified swing* (*i.e. where a one* [1] car garage is situated in a traditional swing format and a two [2] car garage is setback behind the one [1] car garage). The *modified swing* currently is not a permitted garage orientation by the Unified Development Code (UDC), which only allows *traditional swing* (or 'j' swing) or recessed front entry garages. The reason the *modified swing* is not permitted is that the garage doors are typically setback less than 20-feet behind the front façade of the single-family home. If this amendment is approved, the subdivision would have between 50% - 54% lots with garages that do not conform to the Unified Development Code (UDC). Staff should note that as a compensatory measure the applicant is proposing to set the front building line on lots with a *flat front entry* garage orientation back to 25-feet, which is in compliance with the OURHometown Vision 2040 Comprehensive Plan; however, the number lots with *flat front entry* garage orientations already exceeds the recommend 20% for residential subdivisions suggested by the Comprehensive Plan.

With this request, the applicant has submitted a letter outlining the request and provided examples of elevations and floorplans showing the proposed garage orientations. In addition, staff has prepared an amendment to the Planned Development District ordinance facilitating the applicant's request. On July 23, 2020, staff sent 32 notices to property owners and residents within 500-feet of the subject property (*note: staff should note that all but one [1] of the property owners within 500-feet are either builders, the City of Rockwall, or people associated with this request*). In addition, staff a notice to the Stone Creek Homeowner's Association, which is the only Homeowner's Association (HOA)/Neighborhood Organization within 1,500-feet of the subject property participating in the Neighborhood Notification Program. At this time this memorandum was

drafted, staff had received two (2) notices from one (1) property owner in favor of the applicant's request; however, staff should note that the property owner is one (1) of the current owners of the subject property. As with all zoning cases, this request is a discretionary decision for the City Council pending a recommendation from the Planning and Zoning Commission. Should the Planning and Zoning Commission have any questions, staff will be available at the meeting on <u>August 11, 2020</u>.

Please check the app	DEVELOPMENT APPLICA City of Rockwall Planning and Zoning Departmen 385 S. Goliad Street Rockwall, Texas 75087	t	CITY UNTIL THE PLANNING DIR SIGNED BELOW. DIRECTOR OF PLANNING: CITY ENGINEER:	T CONSIDERED ACCEPTED BY THE ECTOR AND CITY ENGINEER HAVE	
Platting Applicatio	1	·		/^j.	
<ul> <li>[ ] Master Plat (\$1</li> <li>[ ] Preliminary Plat</li> <li>[ ] Final Plat (\$300)</li> <li>[ ] Replat (\$300.00)</li> <li>[ ] Amending or M</li> <li>[ ] Plat Reinstatem</li> <li>Site Plan Application</li> </ul>	.00.00 + \$15.00 Acre) <sup>1</sup> t (\$200.00 + \$15.00 Acre) <sup>1</sup> 0.00 + \$20.00 Acre) <sup>1</sup> 0 + \$20.00 Acre) <sup>1</sup> 1inor Plat (\$150.00) nent Request (\$100.00) <b>on Fees:</b>	Zoning Application Fees:         [] Zoning Change (\$200.00 + \$15.00 Acre) 1         [] Specific Use Permit (\$200.00 + \$15.00 Acre) 1         [] PD Development Plans (\$200.00 + \$15.00 Acre) 1         Other Application Fees:         [] Tree Removal (\$75.00)         [] Variance Request (\$100.00)         Notes:			
	.00 + \$20.00 Acre) <sup>1</sup> Plan/Elevations/Landscaping Plan (\$100.00)			act acreage when multiplying by the one acre, round up to one (1) acre.	
	RMATION [PLEASE PRINT]				
	3076 Hays LN. Saddle Star South		Lot	Block	
		<i>a</i> 1.		DIOCK	
	East of John Kills and AN AND PLATTING INFORMATION [PLEAS		0+ + 952		
Current Zoning	Planned Des PD.79	Current	Use Qanida L	ial - 70 - 79	
Proposed Zoning	Planned Dev. District	Proposed	ICC BIGGAT		
		33	And the second se	Distances of the second second	
Acreage 14, 995 Lots [Current] 33 Lots [Proposed] 33 [] SITE PLANS AND PLATS: By checking this box you acknowledge that due to the passage of HB3167 the City no longer has flexibility with regard to its approv					
process, and failur	e to address any of staff's comments by the date provided of	n the Developme	ent Calendar will result in the de	nial of your case.	
[ ] Owner	C.D.T. Rock wall 2017	[ ] Applic		And the second	
	PAT ATKINS	Contact Per	FAI Alle		
Address	3076 Housen.	Addr	ress 3076 Har	to Ln.	
City, State & Zip	Rackwall, Texas 73087	City, State &	Zip Raleun	1 Tx 75087	
Phone	972-388-6383	Pho	one 972-388-6	383	
E-Mail	KOAT ATTICING & YOUND. COUN	E-N	Mail K PM ATK	he trenes. com	
this application to be true	ned authority, on this day personally appeared $\int \frac{\partial f}{\partial f} df$	Atkins		ned, who stated the information on	
that the City of Rockwal	n the owner for the purpose of this application; all informatic lication, has been paid to the City of Rockwall on this the I (i.e. "City") is authorized and permitted to provide informa- iny copyrighted information submitted in conjunction with th	ation contained	within this application to the p	ublic. The City is also authorized and	
	d seal of office on this the 17th day of Auly Owner's Signature	, 20 <u>20</u>		TANYA BUEHLER Notary Public, State of Texas Comm. Expires 02-02-2021	
Notary Public in a	nd for the State of Texas Jany Blell		Land Collimnissi	Notary ID 130991925	
DEVELOPME	AT ADDUCATION & CITY OF DOCKMALL & 285 SOUTH COLLAR	O STREET & ROCI	/14/ALL TV 75097 . [D] (073) 77	1 7745 - [5] (073) 771 7737	

DEVELOPMENT APPLICATION © CITY OF ROCKWALL © 385 SOUTH GOLIAD STREET © ROCKWALL, TX 75087 © [P] (972) 771-7745 © [F] (972) 771-7727





## City of Rockwall Planning & Zoning Department 385 S. Goliad Street

Rockwall, Texas 75032

(W): www.rockwall.com

(P): (972) 771-7745

The City of Rockwall GIS maps are continually under development and therefore subject to change without notice. While we endeavor to provide timely and accurate information, we make no guarantees. The City of Rockwall makes no warranty, express or implied, including warranties of merchantability and fitness for a particular purpose. Use of the information is the sole responsibility of the user.

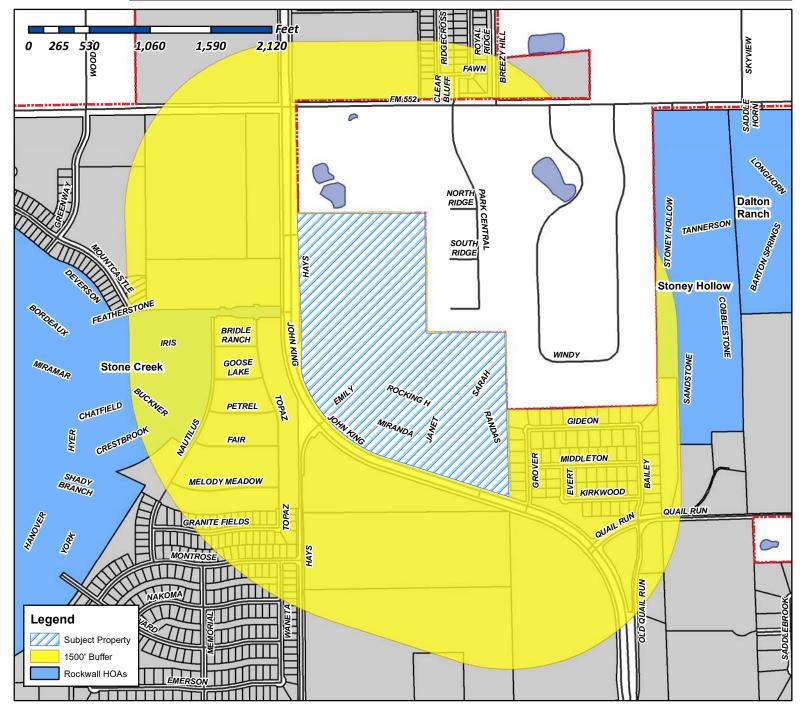


**City of Rockwall** 



Planning & Zoning Department 385 S. Goliad Street Rockwall, Texas 75087 (P): (972) 771-7745 (W): www.rockwall.com The City of Rockwall GIS maps are continually under development and therefore subject to change without notice. While we endeavor to provide timely and accurate information, we make no guarantees. The City of Rockwall makes no warranty, express or implied, including warranties of merchantability and fitness for a particular purpose. Use of the information is the sole responsibility of the user.

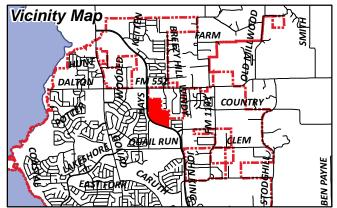




Case Number: Z2020-031 Case Name: PD Amendment to PD-79 Case Type: Zoning Zoning: Planned Development District 79 (PD-79)

Case Location: John King Blvd. & Featherstone Dr.

Date Created: 7/29/2020 For Questions on this Case Call (972) 771-7745



From:	<u>Gamez, Angelica</u>
Cc:	Miller, Ryan; Gonzales, David; Henry Lee
Subject:	Neighborhood Notification Program
Date:	Wednesday, July 29, 2020 10:54:39 AM
Attachments:	Public Notice (07.29.2020).pdf HOA Map (07.29.2020).pdf

HOA/Neighborhood Association Representative:

Per your participation in the <u>Neighborhood Notification Program</u>, you are receiving this notice to inform your organization that a zoning case has been filed with the City of Rockwall that is located within 1,500-feet of the boundaries of your neighborhood. As the contact listed for your organization, you are encouraged to share this information with the residents of your subdivision. Please find the attached map detailing the property requesting to be rezoned in relation to your subdivision boundaries. Additionally, below is the summary of the zoning case that will be published in the Rockwall Herald Banner on <u>Friday</u>, July 31, 2020. The Planning and Zoning Commission will hold a public hearing on <u>Tuesday</u>, August 11, 2020 at 6:00 PM, and the City Council will hold a public hearing on <u>Monday</u>, August 17, 2020 at 6:00 PM. Both hearings will take place at 6:00 PM at City Hall, 385 S. Goliad, Rockwall, TX 75087.

All interested parties are encouraged to submit public comments via email to <u>Planning@rockwall.com</u> at least 30 minutes in advance of the meeting. Please include your name, address, and the case number your comments are referring to. These comments will be read into the record during each of the public hearings. Additional information on all current development cases can be found on the City's website:

https://sites.google.com/site/rockwallplanning/development/development-cases.

#### Z2020-031: Zoning Amendment to Planned Development District 79 (PD-79)

Hold a public hearing to discuss and consider a request by Pat Atkins of KPA Consulting, Inc. on behalf of the owners C. D. T. Rockwall 2017, LLC for the approval of a *Zoning Amendment* to Planned Development District 79 (PD-79) [*Ordinance No. 16-39*] for the purpose of amending the development standards contained in *Ordinance No. 16-39* for a 70.408-acre tract of land identified as Tracts 1, 1-03, 1-5 & 2-03 of the P. B. Harrison Survey, Abstract No. 97, City of Rockwall, Rockwall County, Texas, zoned Planned Development District 79 (PD-79) for Single-Family 8.4 (SF-8.4) District land uses, situated within the SH-205 By-Pass Overlay (SH-205 BY-OV) District, located on the north side of John King Boulevard east of the intersection of John King Boulevard and Featherstone Drive, and take any action necessary.

Thank you,

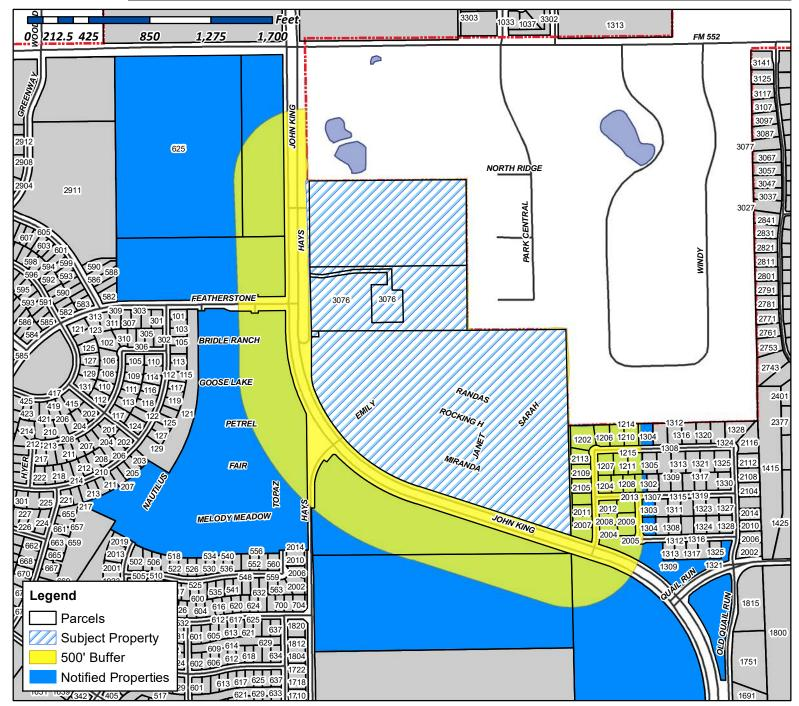
## Angelica Gamez

Planning & Zoning Coordinator City of Rockwall 972.771.7745 Office 972.772.6438 Direct http://www.rockwall.com/planning/ **City of Rockwall** 



Planning & Zoning Department 385 S. Goliad Street Rockwall, Texas 75087 (P): (972) 771-7745 (W): www.rockwall.com The City of Rockwall GIS maps are continually under development and therefore subject to change without notice. While we endeavor to provide timely and accurate information, we make no guarantees. The City of Rockwall makes no warranty, express or implied, including warranties of merchantability and fitness for a particular purpose. Use of the information is the sole responsibility of the user.

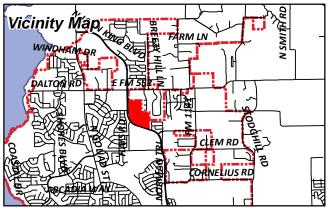




Case Number: Z2020-031 Case Name: PD Amendment to PD-79 Case Type: Zoning Zoning: Planned Development District 79 (PD-79)

Case Location: John King Blvd. & Featherstone Dr.

Date Created: 7/29/2020 For Questions on this Case Call (972) 771-7745



CURRENT RESIDENT 1202 GIDEONWAY ROCKWALL, TX 75087

CURRENT RESIDENT 1207 GIDEONWAY ROCKWALL, TX 75087

CURRENT RESIDENT 1211 GIDEONWAY ROCKWALL, TX 75087

CURRENT RESIDENT 1215 GIDEONWAY ROCKWALL, TX 75087

CURRENT RESIDENT 1304 GIDEONWAY ROCKWALL, TX 75087

CURRENT RESIDENT 2004 GROVERLANE ROCKWALL, TX 75087

CURRENT RESIDENT 2008 GROVERLANE ROCKWALL, TX 75087

CURRENT RESIDENT 2012 GROVERLANE ROCKWALL, TX 75087

CURRENT RESIDENT 2105 GROVERLANE ROCKWALL, TX 75087

REED GWENDOLYN 3076 HAYS LN ROCKWALL, TX 0 CURRENT RESIDENT 1204 MIDDLETONDRIVE ROCKWALL, TX 75087

CURRENT RESIDENT 1208 MIDDLETONDRIVE ROCKWALL, TX 75087

CURRENT RESIDENT 1212 MIDDLETONDRIVE ROCKWALL, TX 75087

CURRENT RESIDENT 1302 MIDDLETONDRIVE ROCKWALL, TX 75087

CURRENT RESIDENT 1304 KIRKWOODROAD ROCKWALL, TX 75087

CURRENT RESIDENT 2005 EVERTWAY ROCKWALL, TX 75087

CURRENT RESIDENT 2009 EVERTWAY ROCKWALL, TX 75087

CURRENT RESIDENT 2013 EVERTWAY ROCKWALL, TX 75087

CURRENT RESIDENT 2109 GROVERLANE ROCKWALL, TX 75087

CURRENT RESIDENT 625 FM552 ROCKWALL, TX 75087 CURRENT RESIDENT 1206 GIDEONWAY ROCKWALL, TX 75087

CURRENT RESIDENT 1210 GIDEONWAY ROCKWALL, TX 75087

CURRENT RESIDENT 1214 GIDEONWAY ROCKWALL, TX 75087

CURRENT RESIDENT 1303 MIDDLETONDRIVE ROCKWALL, TX 75087

PACESETTER HOMES LLC 14400 THE LAKES BLVD BUILDING C SUITE 200 AUSTIN, TX 0

> CURRENT RESIDENT 2007 GROVERLANE ROCKWALL, TX 75087

> CURRENT RESIDENT 2011 GROVERLANE ROCKWALL, TX 75087

> CURRENT RESIDENT 2015 GROVERLANE ROCKWALL, TX 75087

> CURRENT RESIDENT 2113 GROVERLANE ROCKWALL, TX 75087

CDT ROCKWALL/2017 LLC 6925 FM 2515 KAUFMAN, TX 0 GIDEON GROVE ADDITION 2 LTD 8214 WESTCHESTER DR SUITE 710 DALLAS, TX 0 R & R HANCE INVESTMENTS LP 963 W YELLOW JACKET LN ROCKWALL, TX 0

PUBLIC NOTICE 🥰

CITY OF ROCKWALL PLANNING AND ZONING DEPARTMENT PHONE: (972) 771-7745 EMAIL: PLANNING@ROCKWALL.COM

Property Owner and/or Resident of the City of Rockwall:

You are hereby notified that the City of Rockwall Planning and Zoning Commission and City Council will consider the following application:

#### Case No. Z2020-031: Zoning Amendment for Planned Development District 79 (PD-79)

Hold a public hearing to discuss and consider a request by Pat Atkins of KPA Consulting, Inc. on behalf of the owners C. D. T. Rockwall 2017, LLC for the approval of a Zoning Amendment to Planned Development District 79 (PD-79) [Ordinance No. 16-39] for the purpose of amending the development standards contained in Ordinance No. 16-39 for a 70.408-acre tract of land identified as Tracts 1, 1-03, 1-5 & 2-03 of the P. B. Harrison Survey, Abstract No. 97, City of Rockwall, Rockwall County, Texas, zoned Planned Development District 79 (PD-79) for Single-Family 8.4 (SF-8.4) District land uses, situated within the SH-205 By-Pass Overlay (SH-205 BY-OV) District, located on the north side of John King Boulevard south of Featherstone Drive, and take any action necessary.

For the purpose of considering the effects of such a request, the Planning and Zoning Commission will hold a public hearing on Tuesday, August 11, 2020 at 6:00 PM, and the City Council will hold a public hearing on Monday, August 17, 2020 at 6:00 PM. These hearings will be held in the City Council Chambers at City Hall, 385 S. Goliad Street.

As an interested property owner, you are invited to attend these meetings. If you prefer to express your thoughts in writing please return the form to:

Ryan Miller Rockwall Planning and Zoning Dept. 385 S. Goliad Street Rockwall, TX 75087

You may also email your comments to the Planning Department at planning@rockwall.com. If you choose to email the Planning Department please include your name and address for identification purposes.

Your comments must be received by Monday, August 17, 2020 at 4:00 PM to ensure they are included in the information provided to the City Council.

Sincerely,

Rvan Miller, AICP

Director of Planning & Zoning

MORE INFORMATION ON THIS CASE CAN BE FOUND AT: https://sites.google.com/site/rockwallplanning/development/development-cases

PLEASE RETURN THE BELOW FORM

Case No. Z2020-031: Zoning Amendment for Planned Development District 79 (PD-79)

Please place a check mark on the appropriate line below:

I am in favor of the request for the reasons listed below.

I am opposed to the request for the reasons listed below.

1 Xm In Foll Support of Taylor Manipar 5 toDury Name:

Address:

Tex. Loc. Gov. Code, Sec. 211.006 (d) If a proposed change to a regulation or boundary is protested in accordance with this subsection, the proposed change must receive, in order to take effect, the affirmative vote of at least three-fourths of all members of the governing body. The protest must be written and signed by the owners of at least 20 percent of either: (1) the area of the lots or land covered by the proposed change; or (2) the area of the lots or land immediately adjoining the area covered by the proposed change and extending 200 feet from that area.

PLEASE SEE LOCATION MAP OF SUBJECT PROPERTY ON THE BACK OF THIS NOTICE



PUBLIC NOTICE OF ROCKWALL PLANNING AND ZONING DEPARTMENT PHONE: (972) 771-7745 EMAIL: PLANNING@ROCKWALL.COM

#### \*\* THIS IS AN UPDATED PUBLIC NOTICE. PLEASE DISREGARD ANY PAST MAILINGS REGARDING THIS CASE\*\*

Property Owner and/or Resident of the City of Rockwall:

You are hereby notified that the City of Rockwall Planning and Zoning Commission and City Council will consider the following application:

#### Case No. Z2020-031: Zoning Amendment for Planned Development District 79 (PD-79)

Hold a public hearing to discuss and consider a request by Pat Atkins of KPA Consulting, Inc. on behalf of the owners C. D. T. Rockwall 2017, LLC for the approval of a Zoning Amendment to Planned Development District 79 (PD-79) [Ordinance No. 16-39] for the purpose of amending the development standards contained in Ordinance No. 16-39 for a 70.408-acre tract of land identified as Tracts 1, 1-03, 1-5 & 2-03 of the P. B. Harrison Survey, Abstract No. 97, City of Rockwall, Rockwall County, Texas, zoned Planned Development District 79 (PD-79) for Single-Family 8.4 (SF-8.4) District land uses, situated within the SH-205 By-Pass Overlay (SH-205 BY-OV) District, located on the north side of John King Boulevard east of the intersection of John King Boulevard and Featherstone Drive, and take any action necessary.

For the purpose of considering the effects of such a request, the Planning and Zoning Commission will hold a public hearing on <u>Tuesday, August 11,</u> <u>2020 at 6:00 PM</u>, and the City Council will hold a public hearing on <u>Monday, August 17, 2020 at 6:00 PM</u>. These hearings will be held in the City Council Chambers at City Hall, 385 S. Goliad Street.

As an interested property owner, you are invited to attend these meetings. If you prefer to express your thoughts in writing please return the form to:

Ryan Miller Rockwall Planning and Zoning Dept. 385 S. Goliad Street Rockwall, TX 75087

You may also email your comments to the Planning Department at planning@rockwall.com. If you choose to email the Planning Department please include your name and address for identification purposes.

Your comments must be received by Monday, August 17, 2020 at 4:00 PM to ensure they are included in the information provided to the City Council.

Sincerely,

Ryan Miller, AICP Director of Planning & Zoning USE THIS OR CODE TO GO DIRECTLY TO THE WEBSITE



MORE INFORMATION ON THIS CASE CAN BE FOUND AT: https://sites.google.com/site/rockwallplanning/development/development-cases

- - PLEASE RETURN THE BELOW FORM

Case No, Z2020-031: Zoning Amendment for Planned Development District 79 (PD-79)

Please place a check mark on the appropriate line below:

I am in favor of the request for the reasons listed below.

I am opposed to the request for the reasons listed below.

Taylor Monsison / Danling GREAT PR H's GREAT TO Have Teren Here ON We wele Name: Address:

Tex. Loc. Gov. Code, Sec. 211.006 (d) If a proposed change to a regulation or boundary is protested in accordance with this subsection, the proposed change must receive, in order to take effect, the affirmative vote of at least three-fourths of all members of the governing body. The protest must be written and signed by the owners of at least 20 percent of either: (1) the area of the lots or land covered by the proposed change; or (2) the area of the lots or land immediately adjoining the area covered by the proposed change; or (2) the area of the lots or land immediately adjoining the area covered by the proposed change; or (2) the area of the lots or land immediately adjoining the area covered by the proposed change and extending 200 feet from that area.

PLEASE SEE LOCATION MAP OF SUBJECT PROPERTY ON THE BACK OF THIS NOTICE

CITY OF ROCKWALL • PLANNING AND ZONING DEPARTMENT • 385 S. GOLIAD STREET • ROCKWALL, TEXAS 75087 • P: (972) 771-7745 • E: PLANNING@ROCKWALL.COM

# PUBLIC NOTICE 🕰

CITY OF ROCKWALL PLANNING AND ZONING DEPARTMENT PHONE: (972) 771-7745 EMAIL: PLANNING@ROCKWALL.COM

Property Owner and/or Resident of the City of Rockwall:

You are hereby notified that the City of Rockwall Planning and Zoning Commission and City Council will consider the following application:

#### Case No. Z2020-031: Zoning Amendment for Planned Development District 79 (PD-79)

Hold a public hearing to discuss and consider a request by Pat Atkins of KPA Consulting, Inc. on behalf of the owners C. D. T. Rockwall 2017, LLC for the approval of a Zoning Amendment to Planned Development District 79 (PD-79) [Ordinance No. 16-39] for the purpose of amending the development standards contained in Ordinance No. 16-39 for a 70.408-acre tract of land identified as Tracts 1, 1-03, 1-5 & 2-03 of the P. B. Harrison Survey, Abstract No. 97, City of Rockwall, Rockwall County, Texas, zoned Planned Development District 79 (PD-79) for Single-Family 8.4 (SF-8.4) District land uses, situated within the SH-205 By-Pass Overlay (SH-205 BY-OV) District, located on the north side of John King Boulevard south of Featherstone Drive, and take any action necessary.

For the purpose of considering the effects of such a request, the Planning and Zoning Commission will hold a public hearing on <u>Tuesday, August 11</u>, 2020 at 6:00 PM, and the City Council will hold a public hearing on Monday, August 17, 2020 at 6:00 PM. These hearings will be held in the City Council Chambers at City Hall, 385 S. Goliad Street.

As an interested property owner, you are invited to attend these meetings. If you prefer to express your thoughts in writing please return the form to:

Ryan Miller Rockwall Planning and Zoning Dept. 385 S. Goliad Street Rockwall, TX 75087

You may also email your comments to the Planning Department at planning@rockwall.com. If you choose to email the Planning Department please include your name and address for identification purposes.

Your comments must be received by Monday, August 17, 2020 at 4:00 PM to ensure they are included in the information provided to the City Council.

Sincerely,

Ryan Miller, AICP Director of Planning & Zoning







MORE INFORMATION ON THIS CASE CAN BE FOUND AT: https://sites.google.com/site/rockwallplanning/development/development-cases

PLEASE RETURN THE BELOW FORM

#### Case No. Z2020-031: Zoning Amendment for Planned Development District 79 (PD-79)

Please place a check mark on the appropriate line below:

□ I am in favor of the request for the reasons listed below.

I am opposed to the request for the reasons listed below.

Name:	
Address:	

Tex. Loc. Gov. Code, Sec. 211.006 (d) If a proposed change to a regulation or boundary is protested in accordance with this subsection, the proposed change must receive, in order to take effect, the affirmative vote of at least three fourths of all members of the governing body. The protest must be written and signed by the owners of at least 20 percent of either: (1) the area of the lots or land covered by the proposed change; or (2) the area of the lots or land immediately adjoining the area covered by the proposed change and extending 200 feet from that area.

PLEASE SEE LOCATION MAP OF SUBJECT PROPERTY ON THE BACK OF THIS NOTICE

# K.P.A.CONSULTING INC.

# 3076 HAYS LN.-ROCKWALL, TEXAS 75087-PAT ATKINS-PRESIDENT

7-17-20

RYAN C. MILLER AICP , DAVID GONZALES AICP

DIRECTOR OF PLANNING /CITY OF ROCKWALL

385 S. GOLIAD STREET

ROCKWALL, TEXAS 75087

### LETTER OF EXPLANATION

RE: SADDLE STAR SOUTH-14.995 ACRES -OWNER - C.D.T-2017 L.L.C.

**ROCKWALL , ROCKWALL COUNTY , TEXAS** 

DEAR MR. MILLER ,GONZALES

WE ARE THE SAID AUTHORIZED REPRESENATIVES AND THE OWNER OF THE 70.14.995 ACRE TRACT IN ROCKWALL, ROCKWALL COUNTY.

WE HEREBY AS AUTHORIZED AGENT, PAT ATKINS PRESIDENT K.P.A. CONSULTING INC., TO PURSUE APPROVAL OF OUR PLANNED DEVELOMENT REQUEST . OUR REQUEST IS AMENDING THE ADDITIONAL 14.995 ACRES GARAGE ORIENTATION STANDARDS .

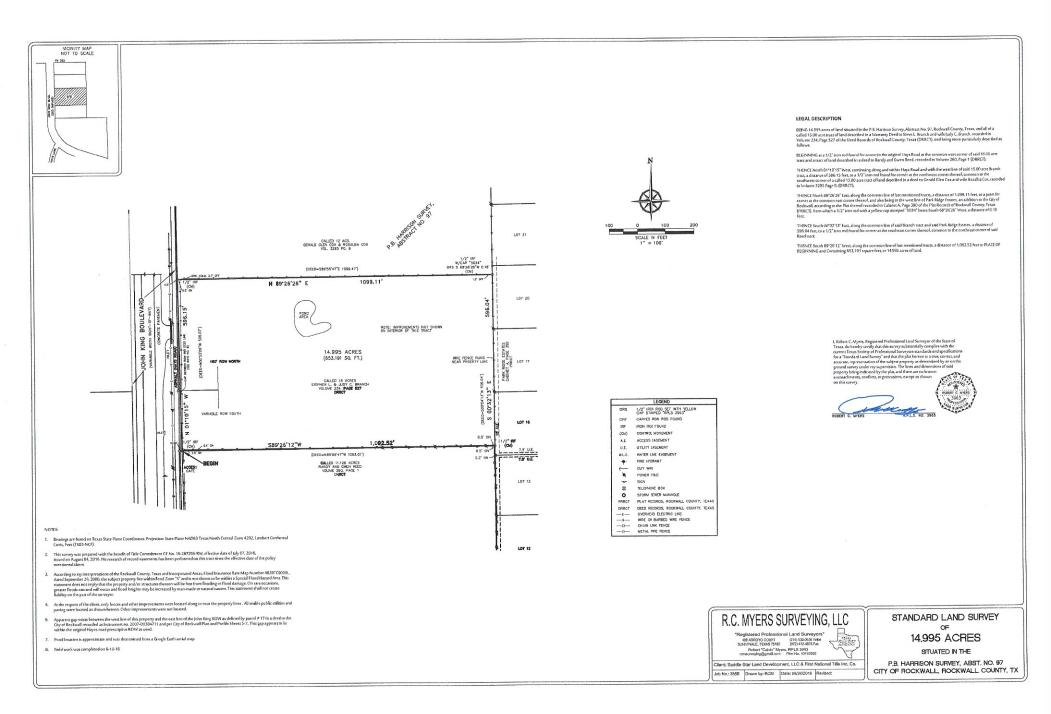
THIS ADDITION WILL REPRESENT THE 80'X125' PRODUCT ALL OTHER REQUIREMENTS WITHIN THE ORIGINAL PLANNED DEVELOPMENT WILL REMAIN THE SAME.

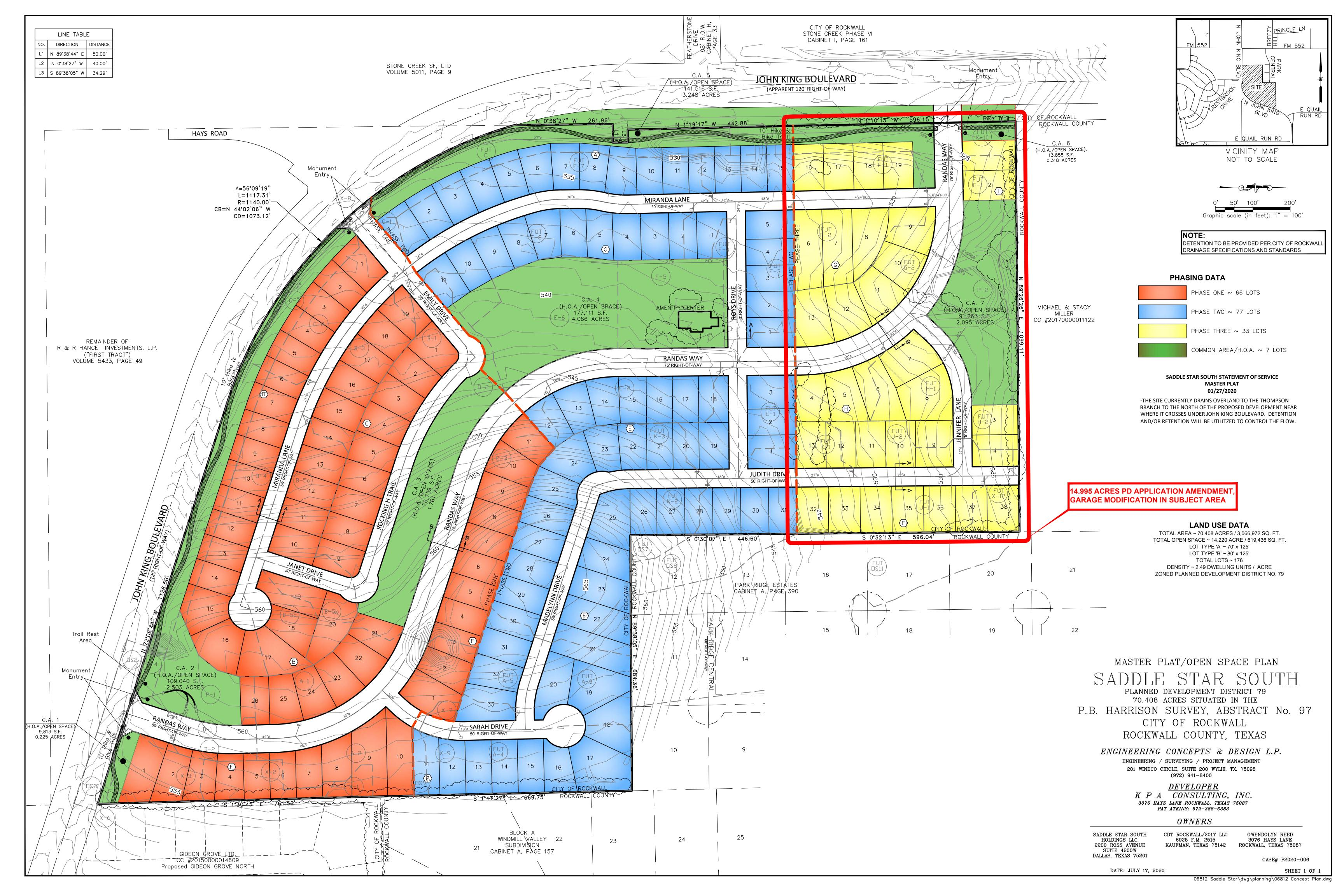
GARAGES IN PD-79 TRACT B -80'S, MININIMUM FRONT YARD SETBACK SHALL BE 25', A MINIMUM OF 30% OF THE GARAGES MAYBE CONFIGURED IN A FRONT ENTRY CONFIGURATION (i.e. allowing the garages to be flush with the front façade of the primary structure). A MININMUM OF70% OF THE LOTS SHALL BE ORIENTED IN TRADITIONAL ONE(1)-CAR AND OR TWO(2) CAR ORIENTED IN ATRADITIONAL SWING(OR J-SWING) CONFIGURATION

SINCERELY

Pat Atkins

PAT ATKINS-PRESIDENT-KPA







# Example Elevations



# Example Elevations











FIRST FLOOR/OPTIONS

OPTIONS

01/30/2

# Example Floorplan (2 Car Swing w/ 1 Car Front Facing)

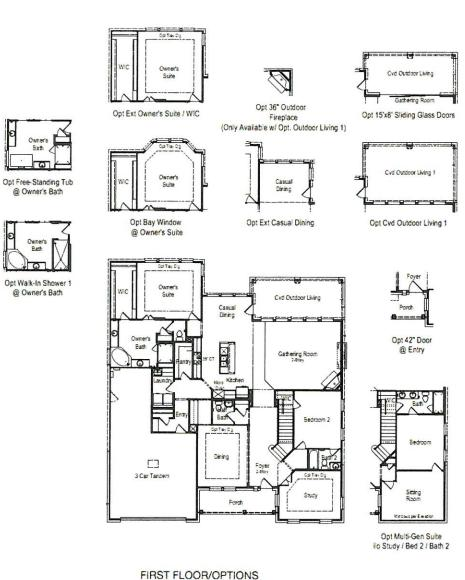


FIRST FLOOR/OPTIONS

SECOND FLOOR/OPTIONS

07/09/1

# Example Floorplan (Flush 3 Car Tandem w/ Front Porch)



Bath

Ostern Bath



Opt Gourmet Kitchen 3



Opt 2nd Island @ Kitchen





Opt Bed 5 / Bath 4 ilo Storage

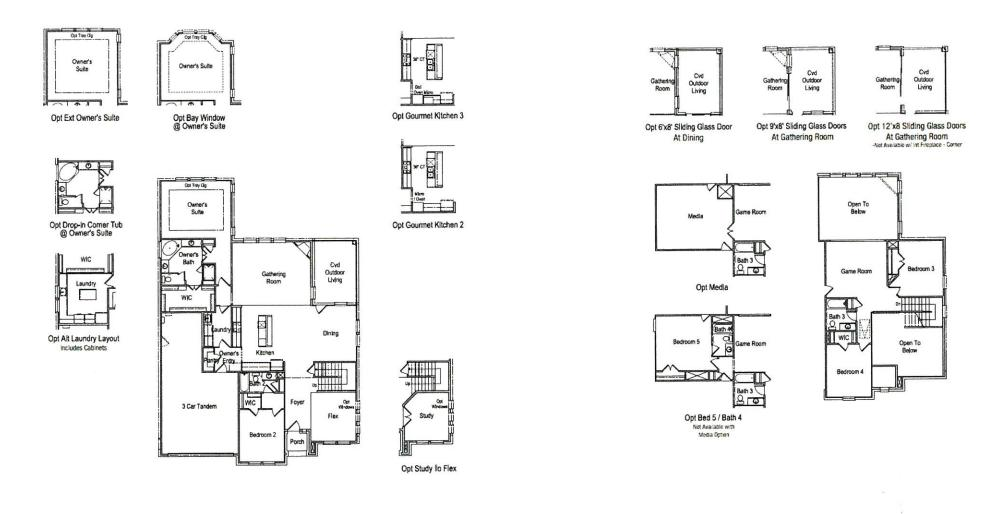




SECOND FLOOR/OPTIONS

07/09/1

# Example Floorplan (Slight Recess Front Facing 3-Car Tandem)



FIRST FLOOR/OPTIONS

SECOND FLOOR/OPTIONS

11

#### **CITY OF ROCKWALL**

#### ORDINANCE NO. 19-40

AN ORDINANCE OF THE CITY COUNCIL OF THE CITY OF ROCKWALL, TEXAS, AMENDING THE UNIFIED DEVELOPMENT CODE [ORDINANCE NO. 04-38] OF THE CITY OF ROCKWALL, AS HERETOFORE AMENDED, SO AS TO FURTHER AMEND PLANNED DEVELOPMENT DISTRICT 79 (PD-79) [ORDINANCE NO. 16-39] FOR THE PURPOSE OF AMENDING THE DEVELOPMENT STANDARDS AND CONCEPT PLAN ON A 70.408-ACRE TRACT OF LAND, ZONED PLANNED DEVELOPMENT DISTRICT 79 (PD-79) FOR SINGLE FAMILY 8.4 (SF-8.4) DISTRICT LAND USES, BEING IDENTIFIED AS TRACTS 1, 1-03, 1-5 & 2-03 OF THE P. B. HARRISON SURVEY. ABSTRACT NO. 97, CITY OF ROCKWALL, ROCKWALL COUNTY, TEXAS AND MORE FULLY DESCRIBED HEREIN BY EXHIBIT 'A': PROVIDING FOR SPECIAL CONDITIONS; PROVIDING FOR A PENALTY OF FINE NOT TO EXCEED THE SUM OF TWO THOUSAND DOLLARS (\$2,000.00) FOR EACH OFFENSE; PROVIDING FOR A SEVERABILITY CLAUSE: PROVIDING FOR A REPEALER CLAUSE: PROVIDING FOR AN EFFECTIVE DATE.

WHEREAS, the City has received a request by Pat Atkins of KPA Consulting, Inc. on behalf of the owners Gwen Reed, Saddle Star South Holdings, LLC, and CDT Rockwall/2017, LLC for the purpose of amending Planned Development District 79 (PD-79) [*Ordinance No. 16-39*] in order to change the development standards and concept plan for a 70.408-acre tract of land identified as Tracts 1, 1-03, 1-5 & 2-03 of the P. B. Harrison Survey, Abstract No. 97, City of Rockwall, Rockwall County, Texas, zoned Planned Development District 79 (PD-79) for Single Family 8.4 (SF-8.4) District land uses, situated within the SH-205 By-Pass Overlay (SH-205 BY OV) District, generally located east of the intersection of Featherstone Drive and John King Boulevard, and more fully described in *Exhibit 'A'* of this ordinance, which hereinafter shall be referred to as the *Subject Property* and incorporated by reference herein; and

**WHEREAS**, the Planning and Zoning Commission of the City of Rockwall and the governing body of the City of Rockwall in compliance with the laws of the State of Texas and the ordinances of the City of Rockwall have given the requisite notices by publication and otherwise, and have held public hearings and afforded a full and fair hearing to all property owners generally and to all persons interested in and situated in the affected area, and in the vicinity thereof, and the governing body in the exercise of its legislative discretion, has concluded that Planned Development District 79 [*Ordinance No. 16-39*] and the Unified Development Code [*Ordinance No. 04-38*] should be amended as follows:

NOW, THEREFORE, BE IT ORDAINED BY THE CITY COUNCIL OF THE CITY OF ROCKWALL, TEXAS:

**Section 1.** That the approval of this ordinance shall supersede all requirements stipulated in *Ordinance No. 16-39*;

**Section 2.** That the *Subject Property* shall be used only in the manner and for the purposes authorized by this Planned Development District Ordinance and the Unified Development Code [*Ordinance No. 04-38*] of the City of Rockwall as heretofore amended, as amended herein by granting this zoning change, and as maybe amended in the future;

**Section 3.** That development of the *Subject Property* shall generally be in accordance with the *Planned Development Concept Plan*, described in *Exhibit 'B'* of this ordinance, attached hereto and incorporated herein by reference as *Exhibit 'B'*, which is deemed hereby to be a condition of approval of the amended zoning classification for the *Subject Property*;

**Section 4.** That development of the *Subject Property* shall generally be in accordance with the *Development Standards*, described in *Exhibit 'C'* of this ordinance, attached hereto and incorporated herein by reference as *Exhibit 'C'*, which is deemed hereby to be a condition of approval of the amended zoning classification for the *Subject Property*;

**Section 5.** That development of the *Subject Property* shall be in conformance with the schedule listed below (*except as set forth below with regard to simultaneous processing and approvals*).

- (a) The procedures set forth in the City's subdivision regulations on the date this ordinance is approved by the City, as amended by this ordinance (*including Subsections 5(b*) *through 5(g) below*), shall be the exclusive procedures applicable to the subdivision and platting of the *Subject Property*.
- (b) The following plans and plats shall be required in the order listed below (*except as set forth below with regard to simultaneous processing and approvals*). The City Council shall act on an application for an *Open Space Master Plan* in accordance with the time period specified in *Section 212.009* of the *Texas Local Government Code*.
  - (1) Open Space Master Plan
  - (2) Master Plat
  - (3) PD Site Plan
  - (4) Preliminary Plat
  - (5) Final Plat
- (c) Open Space Master Plan. An Open Space Master Plan for the Subject Property, prepared in accordance with this ordinance and consistent with the Planned Development Concept Plan, and shall be considered for approval by the City Council following recommendation of the Parks and Recreation Board.
- (d) Master Plat. A Master Plat for the Subject Property shall be submitted and shall identify the proposed timing of each phase of the proposed development. A Master Plat application may be processed by the City concurrently with a Open Space Master Plan for the development.
- (e) PD Site Plan. A PD Site Plan covering all of the Subject Property shall be submitted and shall identify all site/landscape/hardscape plan(s) for all open space, neighborhood parks, trail systems, street buffers and entry features. A PD Site Plan application may be processed by the City concurrently with a Preliminary Plat application for the development.
- (f) *Preliminary Plat.* A *Preliminary Plat* covering all of the *Subject Property* shall be submitted and shall include a *Treescape Plan.* A *Preliminary Plat* application may be processed by the City concurrently with a *PD Site Plan* application for the development.
- (g) *Final Plat.* Prior to the issuance of any building permits, a *Final Plat*, conforming to the *Preliminary Plat*, for all of the *Subject Property* shall be submitted for approval.

**Section 6.** That any person, firm, or corporation violating any of the provisions of this ordinance shall be deemed guilty of a misdemeanor and upon conviction shall be punished by a penalty of fine not to exceed the sum of *Two Thousand Dollars* (\$2,000.00) for each offense and each and every day such offense shall continue shall be deemed to constitute a separate offense;

**Section 7.** That if any section, paragraph, or provision of this ordinance or the application of that section, paragraph, or provision to any person, firm, corporation or situation is for any reason judged invalid, the adjudication shall not affect any other section, paragraph, or provision of this ordinance or the application of any other section, paragraph or provision to any other person, firm, corporation or situation, nor shall adjudication affect any other section, paragraph, or provision of the Unified Development Code, and the City Council declares that it would have adopted the valid portions and applications of the ordinance without the invalid parts and to this end the provisions for this ordinance are declared to be severable;

**Section 8.** The standards in this ordinance shall control in the event of a conflict between this ordinance and any provision of the Unified Development Code or any provision of the City Code, ordinance, resolution, rule, regulation, or procedure that provides a specific standard that is different from and inconsistent with this ordinance. References to zoning district regulations or other standards in the Unified Development Code (including references to the *Unified Development Code*), and references to overlay districts, in this ordinance or any of the Exhibits hereto are those in effect on the date this ordinance was passed and approved by the City Council of the City of Rockwall, Texas;

**Section 9.** That this ordinance shall take effect immediately from and after its passage and the publication of the caption of said ordinance as the law in such cases provides;

PASSED AND APPROVED BY THE CITY COUNCIL O	F/TH∕I	E CITY C	D∳ RO	ÇKWALL,	TEXAS,
THIS THE <u>4<sup>TH</sup></u> DAY OF <u>NOVEMBER</u> , <u>2019</u> .	$\mathbf{V}$		1.1	/	


ATTEST:

Cole, City Secretary

APPROVED AS TO FORM: fank J. Garz a. City Attorney

1st Reading: <u>10-21-2019</u>

2<sup>nd</sup> Reading: <u>11-04-2019</u>





#### Legal Description and Survey

#### TRACT 1:

*BEING* 44.292 acres of land situated in the P. B. Harrison Survey, Abstract No. 97, Rockwall County, Texas, and being part of two tracts of land, the "*First Tract*" being a called 32.5 acres and the "*Second Tract*" being a called 32 acres, described in a Special Warranty Deed to R & R Hance Investments, LP., recorded as Instrument No. 2008-00396963 and in Volume 5433, Page 49 of the Deed Records of Rockwall County, Texas (DRRCT), SAVE AND EXCEPT the called "Parcel 16 (Parts 1 and 2)" conveyed to the City of Rockwall, recorded as Instrument No. 2007-00380919 and in Volume 5124, Page 210 (DRRCT), and being more particularly described as follows:

*BEGINNING* at a 1/2" capped iron rod stamped, "6081," found for corner in the northeasterly right-of-way line of John King Boulevard (120' right-of-way) at the com mon north corner of said "Part 1" of Parcel 16 and called "Parcel 15" conveyed to the City of Rockwall, recorded as Instrument No. 2009-00424601 and in Volume 5951, Page 84 (DRRCT), said point also being in the common line of said "First Tract" and a called 29.185 acre tract of land conveyed to Gideon Grove Ltd., recorded as Instrument No. 20150000014609 of the Official Public Records of Rockwall County, Texas;

THENCE North 72°06'44" West along the common northeasterly line of said John King Boulevard and said Part 1, a distance of 1,126.56 feet to a point for corner at the beginning of a tangent curve to the right, having a radius of 1,140.00 feet and a chord which bears North 44° 02' 06" West, a distance of 1,073.12-feet;

*THENCE* in the northwesterly direction along said curve to the right, and last mentioned common line, through a central angle of 56°09'19", an arc distance of 1,117.31-feet to a 1/2" iron rod with a yellow cap stamped, "RPLS 3963," set for corner at the end of said curve and at the most northerly corner of said Part 1;

*THENCE* North 00°38'27" West continuing along the east right-of-way line of said John King Boulevard, a distance of 261.96 feet to a "PK" nail set for corner at the southwest corner of said Part 2;

*THENCE* North 89°38'44" East along the south line of said Part 2, a distance of 50.00 feet to a 1/2" iron rod with a yellow cap found for the southeast corner thereof;

THENCE North 00°38'27" West along the east line of said Part 2, a distance of 40.00 feet to a 1/2" iron rod with a yellow cap found for the northeast corner thereof in the north line of said Second Tract and being in the south line of a tract of land conveyed to Randy and Gwen Reed, recorded in Volume 260, Page 1 (DRRCT);

THENCE North 89°38'05" East along the common line of last mentioned tracts, at 1,051.89 feet passing a 1/2" iron rod found for the southeast corner of said Reed tract com mon to the southwest corner of Park Ridge Estates, an addition to the City of Rockwall, according to the Plat thereof recorded in Cabinet A, Page 390 of the Plat Records of Rockwall County, Texas (PRRCT), and continuing along the north line of said Second Tract and the south line of said Park Ridge Estates, a total distance of 1,736.25 feet to a 3/8" iron rod found for the com mon east corner thereof, and being in the west line of Block A of Windmill Valley Subdivision, an addition to the City of Rockwall, according to the Plat thereof recorded in Cabinet A, Page 157 (PRRCT);

THENCE South 01°17'27" East along the common line of said Second Tract and said Block A, a distance of 669.75 feet to a 1/2" iron rod found for the southwest corner of said Block A, and being the northwest corner of said 29.185 acre tract;

THENCE South 01°30'45" East along the west line of said 29.185-acre tract and partially along the east lines of said First Tract and said Second Tract, a distance of 761.52 feet to the PLACE OF BEGINNING and Containing 44.292 acres, or 1,929,345 square feet, of land.

#### Legal Description and Survey

#### TRACT 2:

*BEING* 11.121 acres of land situated in the P. B. Harrison Survey, Abstract No. 97, Rockwall County, Texas, and being all of a called 11.126 acre tract of land described in a Warranty Deed with Vendor's Lien to Randy Reed and wife, Gwen Reed, recorded in Volume 260, Page 1 of the Deed Records of Rockwall County, Texas (DRRCT), and being more particularly described as follows:

*BEGINNING* at a 1/2" iron rod found for corner near the edge of an asphalt surface in the east margin of Hays Road, said point being the common west corner of said Reed tract and a tract of land conveyed to Stephen L. Branch and Judy C. Branch, recorded in Volume 234, Page 527 (DRRCT);

THENCE North 89°26'12" East along the common line of last mentioned tracts, a distance of 1,092.52-feet to a 1/2" iron rod found for the common east corner thereof, and being in the west line of Park Ridge Estates, an addition to the City of Rockwall, according to the Plat thereof recorded in Cabinet A, Page 390 of the Plat Records of Rockwall County, Texas (PRRCT);

*THENCE* South 00°30'07" East along the common line of said Reed tract and said Park Ridge Estates, a distance of 446.60 feet to a 1/2" iron rod found for the common south corner thereof, and being in the north line of a called 32 acre tract described, in a Special Warranty Deed to R & R Hance Investments, L.P., as "*Second Tract*," recorded as Instrument No. 2008-00396963 and in Volume 5433, Page 49 (DRRCT);

*THENCE* South 89°38'05" West along the common line of said Second Tract and said Reed tract, a distance of 1,086.19-feet to a 1/2" iron rod found at the southwest corner of said Reed tract and being in the east margin of said Hays Road;

*THENCE* North 01°19'17" West along the west line of said Reed tract and the east line of said Hays Road, a distance of 442.88-feet to the PLACE OF BEGINNING and Containing 11.121-acres, or 484,450 square feet, of land.

#### TRACT 3:

*BEING* 14.955 acres of land situated in the P.B. Harrison Survey, Abstract No. 97, Rockwall County, Texas, and all of a called 15.00 acre tract of land described in a Warranty Deed to Steve L. Branch and wife Judy C. Branch, recorded in Volume 234, Page 527 of the Deed Records of Rockwall County, Texas (DRRCT), and being more particularly described as follows:

*BEGINNING* at a 1/2" iron rod found for corner in the original Hays Road at the common west corner of said 15.00 acre tract and a tract of land described in a deed to Randy and Gwen Reed, recorded in Volume 260, Page 1 (DRRCT);

*THENCE* North 01°10'15" West, continuing along and within Hays Road and with the west line of said 15.00 acre Branch tract, a distance of 596.15 feet, to a 1/2" iron rod found for corner at the northwest corner thereof, common to the southwest corner of a called 15.00 acre tract of land described in a deed to Gerald Glen Cox and wife Rosalba Cox, recorded in Volume 3295 Page 9, (DRRCT);

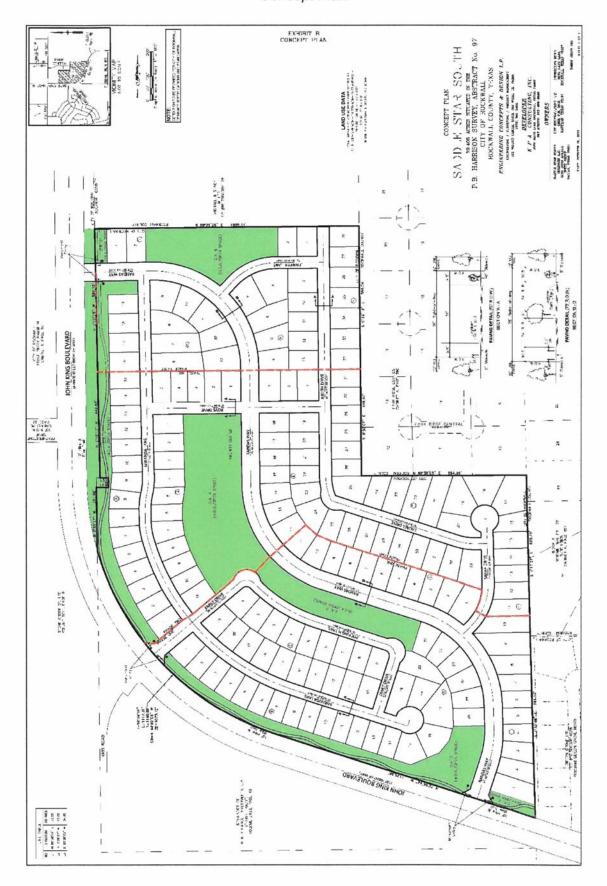
*THENCE* North 89°26'26" East, along the common line of last mentioned tracts, a distance of 1,099.11 feet, to a point for corner at the common east corner thereof, and also being in the west line of Park Ridge Estates, an addition to the City of Rockwall, according to the Plat thereof recorded in Cabinet A, Page 390 of the Plat Records of Rockwall County, Texas (PRRCT), from which a 1/2" iron rod with a yellow cap stamped "5034" bears South 68°26'26" West, a distance of 0.18 feet;

#### Legal Description and Survey

THENCE South 00°32'13" East, along the common line of said Branch tract and said Park Ridge Estates, a distance of 596.04 feet, to a 1/2" iron rod found for corner at the southeast corner thereof, common to the northeast corner of said Reed tract;

*THENCE* South 89°26'12" West, along the common line of last mentioned tracts, a distance of 1,092.52 feet to PLACE OF BEGINNING and Containing 653,191 square feet, or 14.995 acres of land.

Exhibit 'B': Concept Plan



#### Development Standards

#### Development Standards.

- 1. Permitted Uses. Unless specifically provided by this Planned Development ordinance, only those uses permitted within the Single Family 8.4 (SF-8.4) District, as stipulated by the *Permissible Use Charts* contained in Article IV, *Permissible Uses*, of the Unified Development Code (UDC), are allowed on the *Subject Property*.
- 2. Lot Composition and Layout. The lot layout and composition shall generally conform to the Concept Plan depicted in Exhibit 'B' and stated in Table 1, which is as follows:

Table 1: Lot Composition

Lot Type	Minimum Lot Size (FT)	Minimum Lot Size (SF)	Dwelling Units (#)	Dwelling Units (%)
A	70' x 125'	8,750 SF	143	78.41%
В	80' x 125'	10,000 SF	33	21.59%
	Ма	ximum Permitted Units:	176	100.00%

3. Density and Dimensional Requirements. Unless specifically provided by this Planned Development ordinance, the development standards stipulated by the Single Family 8.4 (SF-8.4) District, as specified by Article V, District Development Standards, of the Unified Development Code are applicable to all development on the Subject Property. The maximum permissible density for the Subject Property shall not exceed 2.50 dwelling units per gross acre of land; however, in no case should the proposed development exceed <u>176</u> units. All lots shall conform to the standards depicted in Table 2, which is as follows:

Table 2: Lot Dimensional Requirements

	ot Type >	A	В
Minimum Lot Width (1)	5.	70'	80'
Minimum Lot Depth		125'	125'
Minimum Lot Area		8,750 SF	10,000 SF
Minimum Front Yard Setback (2) & (5)		20'	20'
Minimum Side Yard Setback		5'	5'
Minimum Side Yard Setback (Adjacent to a Street)	(2) & (5)	10'	10'
Minimum Length of Driveway Pavement		25'	25'
Maximum Height <sup>(3)</sup>		30'	30'
Minimum Rear Yard Setback (4)		20'	20'
Minimum Area/Dwelling Unit (SF)		2,700 SF	2,700 SF
Maximum Lot Coverage		65%	65%
Permitted Encroachment into Required Setbacks (	5)	Allowed	Allowed

General Notes:

- 1: The minimum lot width shall be measured at the Front Yard Building Setback.
- <sup>2</sup>: The location of the *Front Yard Building Setback* as measured from the front property line.
- <sup>3</sup>: The *Maximum Height* shall be measured to the eave or top plate (whichever is greater) of the single-family home.
- 4: As measured from the rear yard property line.
- <sup>5</sup>: Sunrooms, porches, stoops, bay windows, balconies, masonry clad chimneys, eaves and similar architectural features may encroach beyond the *Front Yard Building Setback* by up to ten (10) feet for any property; however, the encroachment shall not exceed five (5) feet on *Side Yard Setbacks (Adjacent to a Street)* and shall not encroach into public right-of-way [a *Sunroom* is an enclosed room no more than 15-feet in width that has glass on at least 50% of each of the encroaching faces].
- 4. Building Standards. All development shall adhere to the following building standards:

#### Development Standards

- (a) Masonry Requirement. The minimum masonry requirement for the exterior façades of all buildings shall be 90%. For the purposes of this ordinance, the masonry requirement shall be limited to full width brick, natural stone, and cast stone. Cementaceous fiberboard horizontal lap-siding (e.g. HardiBoard or Hardy Plank) and, stucco (i.e. three [3] part stucco or a comparable -- to be determined by staff) may be used for up to 50% of the masonry requirement; however, stucco (i.e. three [3] part stucco or a comparable -- to be determined by staff) shall be permitted through a Specific Use Permit (SUP) only.
- (b) Roof Pitch. A minimum of an 8:12 roof pitch is required on all structures with the exception of sunrooms and porches, which shall have a minimum of a 4:12 roof pitch.
- (c) Garage Orientation. A minimum of 50% of the garages for the Type A lots and 100% of the Type B lots shall be oriented in a traditional swing (or j-swing) configuration. The remainder of garages maybe configured in a front entry configuration with a minimum setback of 20-feet (*i.e. allowing the garage to be flush with the front façade of the primary structure*). In this case the front façade of the primary structure does not include a permitted encroachment (*e.g. a porch, sunroom, etcetera*) allowed in Table 2 above. All garage configurations that are not front entry shall meet the requirements of Article VI, Parking and Loading, of the Unified Development Code.
- 5. Anti-Monotony Restrictions. The development shall adhere to the Anti-Monotony Matrix depicted in Table 3 below (for spacing requirements see the illustration below).

#### Table 3 : Anti-Monotony Matrix

Lot Type	Minimum Lot Size	Elevation Features
A	70' x 125'	(1), (2), (3), (4)
В	80' x 125'	(1), (2), (3), (4)

- Identical brick blends or paint colors may not occur on adjacent (*side-by-side*) properties along any block face without at least five (5) intervening homes of differing materials on the same side of the street beginning with the adjacent property and six (6) intervening homes of differing materials on the opposite side of the street.
- (2) Front building elevations shall not repeat along any block face without at least five (5) intervening homes of differing appearance on the same side of the street and six (6) intervening homes of differing appearance on the opposite side of the street. The rear elevation of homes backing to open spaces or on John King Boulevard shall not repeat without at least five (5) intervening homes of differing appearance. Homes are considered to have a differing appearance if any of the following two (2) items deviate:
  - (a) Number of Stories
  - (b) Permitted Encroachment Type and Layout
  - (c) Roof Type and Layout
  - (d) Articulation of the Front Façade
- (3) Permitted encroachments (*i.e. porch and sunroom*) elevations shall not repeat or be the same along any block face without at least five (5) intervening homes of sufficient dissimilarity on the same side of the street beginning with the home adjacent to the subject property and six (6) intervening homes beginning with the home on the opposite side of the street.


#### Development Standards

(4) Each phase of the subdivision will allow for a maximum of four (4) compatible roof colors, and all roof shingles shall be an architectural or dimensional shingle (*3-Tab Roofing Shingles are prohibited*).



Illustration 1: Properties line up on the opposite side of the street. Where RED is the subject property.

Illustration 2: Properties do not line up on opposite side of the street. Where RED is the subject property.



- 6. *Fencing Standards.* All individual residential fencing and walls shall be architecturally compatible with the design, materials and colors of the primary structure on the same lot, and meet the following standards:
  - (a) Wood Fences. All wood fences shall be constructed of a standard fencing material (minimum of ½" thickness or better; spruce fencing will not be allowed), and use fasteners that are hot dipped galvanized or stainless steel. Wood fences facing onto a street shall be painted and/or stained and sealed with all pickets being placed on the public side facing the street. All wood fences shall be smooth-finished, free of burs and splinters, and be a maximum of six (6) feet in height.
  - (b) Wrought Iron/Tubular Steel. Lots located along the perimeter of roadways, abutting open spaces, greenbelts and parks shall be required to install a wrought iron or tubular steel fence. Wrought iron/tubular steel fences can be a maximum of six (6) feet in height.
  - (c) Corner Lots. Corner lots fences (i.e. adjacent to the street) shall provide masonry columns at 45-feet off center spacing that begins at the rear of the property line. A maximum of six (6) foot solid board-on-board panel fence constructed utilizing cedar

#### Development Standards

fencing shall be allowed between the masonry columns along the side and/or rear lot adjacent to a street. In addition, the fencing shall be setback from the side property line adjacent to a street a minimum of five (5) feet. The property owner shall be required to maintain both sides of the fence.

(d) Solid Fences (including Wood Fences). All solid fences shall incorporate a decorative top rail or cap detailing into the design of the fence.

#### 7. Landscape and Hardscape Standards.

- (1) Landscape. Landscaping shall be reviewed and approved with the PD Site Plan. All Canopy/Shade Trees planted within this development shall be a minimum of four (4) caliper inches in size and all Accent/Ornamental/Under-Story Trees shall be a minimum of four (4) feet in total height. The following tree species are approved for planting within this subdivision:
  - (a) Canopy/Shade Trees. Bald Cyprus, Cedar Elm, Texas Red Oak, Homestead Elm, Lace Bark Elm, Alle Elm, Chinese Pistachio, Shumard Oak, Sycamore, and Burr Oak.
  - (b) Accent/Ornamental/Under-Story Trees. Texas Redbud, Eve's Necklace, Mexican Plum, Downy Hawthorn, Crepe Myrtle, Texas Mountain Laurel, Vitex, and Desert Willow.
- (2) *Landscape Buffers.* All landscape buffers and plantings located within the buffers shall be maintained by the Homeowner's Association (HOA).
  - (a) Landscape Buffer and Sidewalks (John King Boulevard). A minimum of a 50-foot landscape buffer shall be provided along the frontage of John King Boulevard (outside of and beyond any required right-of-way dedication), and shall incorporate ground cover, a built-up berm and shrubbery along the entire length of the frontage. Berms and shrubbery shall have a minimum height of 30-inches and a maximum height of 48-inches. In addition, three (3) canopy trees and four (4) accent trees shall be planted per 100-feet of linear frontage. The developer shall also be responsible for the construction of a ten (10) foot curvilinear sidewalk situated within the 50-foot landscape buffer adjacent to John King Boulevard.
- (3) Streetscape Landscaping. Prior to the issuance of a Certificate of Occupancy (CO), all residential, single family lots situated within the proposed subdivision shall be landscaped with canopy trees from the list stipulated by Section 7(1) of this ordinance in the following sizes and proportions:
  - (i) Two (2), three (3) inch trees measured six (6) inches above the root ball shall be planted in the front yard of an interior lot.
  - (ii) Two (2), three (3) inch trees measured six (6) inches above the root ball shall be planted in the front yard of a corner lot and two (2), three (3) inch caliper trees shall be planted in the side yard facing the street.

#### Development Standards

Note: For the purposes of this section only [i.e. Section 7(3)], the term "front yard" includes the area within the dedicated right-of-way for a parkway immediately adjoining the front yard of the lot.

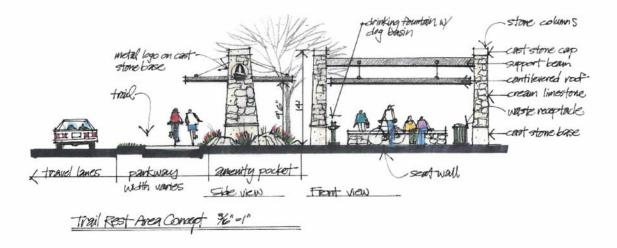
- (4) *Irrigation Requirements*. Irrigation shall be installed for all required landscaping located within common areas, landscape buffers and/or open space. Irrigation installed in these areas shall be designed by a Texas licensed irrigator or landscape architect and shall be maintained by the Homeowner's Association.
- (5) *Hardscape*. Hardscape plans indicating the location of all sidewalks and trails shall be reviewed and approved with the PD Site Plan.
- 8. Street. All streets (excluding drives, fire lanes and private parking areas) shall be built according to City street standards.
- 9. Lighting. Light poles shall not exceed 20-feet in total height (*i.e. base and lighting standard*). All fixtures shall be directed downward and be positioned to contain all light within the development area.
- 10. Sidewalks. At a maximum, all sidewalks adjacent to a street shall begin two (2) feet behind the right-of-way line and be five (5) feet in overall width.
- 11. Buried Utilities. New distribution power-lines required to serve the Subject Property shall be placed underground, whether such lines are located internally or along the perimeter of the Subject Property, unless otherwise authorized by the City Council. Temporary power-lines constructed across undeveloped portions of the Subject Property to facilitate development phasing and looping may be allowed above ground, but shall not be considered existing lines at the time the area is developed, and if they are to become permanent facilities, such lines shall be placed underground pursuant to this paragraph. Franchise utilities shall be placed within a ten (10) foot public utility easement behind the sidewalk, between the home and the property line.
- 12. Open Space. The development shall consist of a minimum of 20% open space (or 14.082acres), and generally conform to the *Concept Plan* contained in *Exhibit* 'B' of this ordinance. All open space areas shall be maintained by the Homeowner's Association (HOA).

Continued on Next Page ...

13. Trail Rest Area. The developer shall be responsible for the construction of a *Trail Rest* Area that generally conforms to the rest area depicted in *Figure 1* (below).

Figure 1: Trail Rest Area Concept

#### Exhibit 'C': Development Standards



- 14. Neighborhood Signage. Permanent subdivision identification signage shall be permitted at all major entry points for the proposed subdivision. Final design and location of any entry features shall be reviewed and approved with the *PD Site Plan*.
- 15. Homeowner's Association (HOA). A Homeowner's Association shall be created to enforce the restrictions established in accordance with the requirements of Section 38-15 of the Subdivision Regulations contained within the Municipal Code of Ordinances of the City of Rockwall. The HOA shall also maintain all neighborhood parks, trails, open space and common areas, irrigation, landscaping, screening fences associated with this development.
- 16. Variances. The variance procedures and standards for approval that are set forth in the Unified Development Code shall apply to any application for variances to this ordinance.

#### Exhibit 'C': Development Standards

- 4. Building Standards. All development shall adhere to the following building standards:
  - a. *Masonry Requirement*. The minimum masonry requirement for the exterior façades of all buildings shall be 90%. For the purposes of this ordinance, the masonry requirement shall be limited to full width brick, natural stone, and cast stone. Cementaceous fiberboard horizontal lap-siding (e.g. HardiBoard or Hardy Plank) and, stucco (*i.e. three [3] part stucco or a comparable -- to be determined by staff*) may be used for up to 50% of the masonry requirement; however, stucco (*i.e. three [3] part stucco or a comparable -- to be determined by staff*) shall be permitted through a Specific Use Permit (SUP) only.
  - b. *Roof Pitch.* A minimum of an 8:12 roof pitch is required on all structures with the exception of sunrooms and porches, which shall have a minimum of a 4:12 roof pitch.
  - c. Garage Orientation. A minimum of 50% of the garages for the Type A lots and 100% of the Type B lots shall be oriented in a traditional swing (or j-swing) configuration. The remainder of garages maybe configured in a front entry configuration with a minimum setback of 20-feet (*i.e. allowing the garage to be flush with the front façade of the primary structure*). In this case the front façade of the primary structure does not include a permitted encroachment (*e.g. a porch, sunroom, etcetera*) allowed in Table 2 above. All garage configurations that are not front entry shall meet the requirements of Article VI, Parking and Loading, of the Unified Development Code. This development shall adhere to the following garage orientation requirements:
    - 1. Type A Lots. 50% of the Type A lots shall be oriented in a traditional swing or j-swing garage orientation (i.e. where the two [2] car garage is situated facing the side property line and the driveway swings into the garage in a 'j' configuration). These garages will be permitted to have a one (1) car garage facing the street if it is setback a minimum of 20-feet from the front façade of the single-family home. The remaining 50% of the Type A lots may be configured in a flat front entry configuration with a minimum setback of 25-feet (i.e. allowing the garage to be flush with the front façade of the primary structure). In this case the front façade of the primary structure does not include the permitted encroachments outline in Table 2 above.
    - 2. Type B Lots. The Type B lots (*i.e. the yellow lots depicted in Exhibit 'B'*) shall adhere to the following garage configurations:
      - a. 30% of the *Type B* lots may be oriented in a flat front entry configuration with a minimum setback of 25-feet (*i.e. allowing the garage to be flush with the front façade of the primary structure*).
      - b. 70% of the Type B lots may be configured in a traditional swing or modified swing (i.e. where a one [1] or two [2] car garage is situated facing the side property line and the driveway swings into the garage in a 'j' configuration). On lots with a one (1) car garage configured in the modified swing a two (2) car garage will be required to be setback behind the one (1) car garage. Garages with a traditional swing will be permitted to have a one (1) car

#### Development Standards

garage facing the street if it is setback a minimum of 20-feet from the front façade of the single-family home.

5. Anti-Monotony Restrictions. The development shall adhere to the Anti-Monotony Matrix depicted in Table 3 below (for spacing requirements see the illustration below).

Lot Type	Minimum Lot Size	Elevation Features
A	70' x 125'	(1), (2), (3), (4)
В	80' x 125'	(1), (2), (3), (4)

- Identical brick blends or paint colors may not occur on adjacent (*side-by-side*) properties along any block face without at least five (5) intervening homes of differing materials on the same side of the street beginning with the adjacent property and six (6) intervening homes of differing materials on the opposite side of the street.
- 2. Front building elevations shall not repeat along any block face without at least five (5) intervening homes of differing appearance on the same side of the street and six (6) intervening homes of differing appearance on the opposite side of the street. The rear elevation of homes backing to open spaces or on John King Boulevard shall not repeat without at least five (5) intervening homes of differing appearance. Homes are considered to have a differing appearance if any of the following two (2) items deviate:
  - (a) Number of Stories
  - *(b)* Permitted Encroachment Type and Layout
  - (c) Roof Type and Layout
  - (d) Articulation of the Front Façade
- 3. Permitted encroachments (*i.e. porch and sunroom*) elevations shall not repeat or be the same along any block face without at least five (5) intervening homes of sufficient dissimilarity on the same side of the street beginning with the home adjacent to the subject property and six (6) intervening homes beginning with the home on the opposite side of the street.
- 4. Each phase of the subdivision will allow for a maximum of four (4) compatible roof colors, and all roof shingles shall be an architectural or dimensional shingle (*3-Tab Roofing Shingles are prohibited*).

Continued on Next Page ...

#### **CITY OF ROCKWALL**

#### ORDINANCE NO. <u>20-XX</u>

AN ORDINANCE OF THE CITY COUNCIL OF THE CITY OF ROCKWALL. TEXAS, AMENDING PLANNED DEVELOPMENT DISTRICT 79 (PD-79) [ORDINANCE NO. 19-40] THE UNIFIED DEVELOPMENT CODE [ORDINANCE NO. 20-02] OF THE CITY OF ROCKWALL, AS HERETOFORE AMENDED, FOR THE PURPOSE OF AMENDING PLANNED DEVELOPMENT DISTRICT 79 (PD-79) FOR THE PURPOSE OF AMENDING THE DEVELOPMENT STANDARDS ON A 70.408-ACRE TRACT OF LAND, ZONED PLANNED DEVELOPMENT DISTRICT 79 (PD-79) FOR SINGLE FAMILY 8.4 (SF-8.4) DISTRICT LAND USES, BEING IDENTIFIED AS TRACTS 1, 1-03, 1-5 & 2-03 OF THE P. B. HARRISON SURVEY. ABSTRACT NO. 97, CITY OF ROCKWALL, ROCKWALL COUNTY, TEXAS AND MORE FULLY DESCRIBED HEREIN BY EXHIBIT 'A': PROVIDING FOR SPECIAL CONDITIONS; PROVIDING FOR A PENALTY OF FINE NOT TO EXCEED THE SUM OF TWO THOUSAND DOLLARS (\$2,000.00) FOR EACH **OFFENSE:** PROVIDING FOR A SEVERABILITY CLAUSE; PROVIDING FOR A **REPEALER CLAUSE; PROVIDING FOR AN EFFECTIVE DATE.** 

**WHEREAS**, the City has received a request by Pat Atkins of KPA Consulting, Inc. on behalf of the owners CDT Rockwall/2017, LLC for the purpose of amending Planned Development District 79 (PD-79) [*Ordinance No. 19-40*] in order to change the development standards for a 70.408-acre tract of land identified as Tracts 1, 1-03, 1-5 & 2-03 of the P. B. Harrison Survey, Abstract No. 97, City of Rockwall, Rockwall County, Texas, zoned Planned Development District 79 (PD-79) for Single Family 8.4 (SF-8.4) District land uses, situated within the SH-205 By-Pass Overlay (SH-205 BY OV) District, generally located east of the intersection of Featherstone Drive and John King Boulevard, and more fully described in *Exhibit 'A'* of this ordinance, which hereinafter shall be referred to as the *Subject Property* and incorporated by reference herein; and

**WHEREAS**, the Planning and Zoning Commission of the City of Rockwall and the governing body of the City of Rockwall in compliance with the laws of the State of Texas and the ordinances of the City of Rockwall have given the requisite notices by publication and otherwise, and have held public hearings and afforded a full and fair hearing to all property owners generally and to all persons interested in and situated in the affected area, and in the vicinity thereof, and the governing body in the exercise of its legislative discretion, has concluded that Planned Development District 79 [*Ordinance No. 19-40*] and the Unified Development Code [*Ordinance No. 20-02*] should be amended as follows:

NOW, THEREFORE, BE IT ORDAINED BY THE CITY COUNCIL OF THE CITY OF ROCKWALL, TEXAS:

**SECTION 1.** That the approval of this ordinance shall supersede all requirements stipulated in *Ordinance No. 19-40*;

**SECTION 2.** That the *Subject Property* shall be used only in the manner and for the purposes authorized by this Planned Development District Ordinance and the Unified Development Code [*Ordinance No. 20-02*] of the City of Rockwall as heretofore amended, as amended herein by granting this zoning change, and as maybe amended in the future;

**SECTION 3.** That development of the *Subject Property* shall generally be in accordance with the *Planned Development Concept Plan*, described in *Exhibit 'B'* of this ordinance, attached hereto and incorporated herein by reference as *Exhibit 'B'*, which is deemed hereby to be a condition of approval of the amended zoning classification for the *Subject Property*;

**SECTION 4.** That development of the *Subject Property* shall generally be in accordance with the *Development Standards*, described in *Exhibit 'C'* of this ordinance, attached hereto and incorporated herein by reference as *Exhibit 'C'*, which is deemed hereby to be a condition of approval of the amended zoning classification for the *Subject Property*;

**SECTION 5.** That development of the *Subject Property* shall be in conformance with the schedule listed below (*except as set forth below with regard to simultaneous processing and approvals*).

- (a) The procedures set forth in the City's subdivision regulations on the date this ordinance is approved by the City, as amended by this ordinance (*including Subsections 5(b) through 5(g) below*), shall be the exclusive procedures applicable to the subdivision and platting of the *Subject Property*.
- (b) The following plans and plats shall be required in the order listed below (*except as set* forth below with regard to simultaneous processing and approvals). The City Council shall act on an application for an *Open Space Master Plan* in accordance with the time period specified in *Section 212.009* of the *Texas Local Government Code*.
  - (1) Open Space Master Plan
  - (2) Master Plat
  - (3) PD Site Plan
  - (4) Preliminary Plat
  - (5) Final Plat
- (c) Open Space Master Plan. An Open Space Master Plan for the Subject Property, prepared in accordance with this ordinance and consistent with the Planned Development Concept Plan, and shall be considered for approval by the City Council following recommendation of the Parks and Recreation Board.
- (d) *Master Plat.* A *Master Plat* for the *Subject Property* shall be submitted and shall identify the proposed timing of each phase of the proposed development. A *Master Plat* application may be processed by the City concurrently with a *Open Space Master Plan* for the development.
- (e) *PD Site Plan.* A *PD Site Plan* covering all of the *Subject Property* shall be submitted and shall identify all site/landscape/hardscape plan(s) for all open space, neighborhood parks, trail systems, street buffers and entry features. A *PD Site Plan* application may be processed by the City concurrently with a *Preliminary Plat* application for the development.
- (f) *Preliminary Plat.* A *Preliminary Plat* covering all of the *Subject Property* shall be submitted and shall include a *Treescape Plan.* A *Preliminary Plat* application may be processed by the City concurrently with a *PD Site Plan* application for the development.

(g) *Final Plat.* Prior to the issuance of any building permits, a *Final Plat*, conforming to the *Preliminary Plat*, for all of the *Subject Property* shall be submitted for approval.

**SECTION 6.** That any person, firm, or corporation violating any of the provisions of this ordinance shall be deemed guilty of a misdemeanor and upon conviction shall be punished by a penalty of fine not to exceed the sum of *Two Thousand Dollars* (\$2,000.00) for each offense and each and every day such offense shall continue shall be deemed to constitute a separate offense;

**SECTION 7.** That if any section, paragraph, or provision of this ordinance or the application of that section, paragraph, or provision to any person, firm, corporation or situation is for any reason judged invalid, the adjudication shall not affect any other section, paragraph, or provision of this ordinance or the application of any other section, paragraph or provision to any other person, firm, corporation or situation, nor shall adjudication affect any other section, paragraph, or provision of the Unified Development Code, and the City Council declares that it would have adopted the valid portions and applications of the ordinance without the invalid parts and to this end the provisions for this ordinance are declared to be severable;

**SECTION 8.** The standards in this ordinance shall control in the event of a conflict between this ordinance and any provision of the Unified Development Code or any provision of the City Code, ordinance, resolution, rule, regulation, or procedure that provides a specific standard that is different from and inconsistent with this ordinance. References to zoning district regulations or other standards in the Unified Development Code (including references to the *Unified Development Code*), and references to overlay districts, in this ordinance or any of the Exhibits hereto are those in effect on the date this ordinance was passed and approved by the City Council of the City of Rockwall, Texas;

SECTION 9. That this ordinance shall take effect immediately from and after its passage;

PASSED AND APPROVED BY THE CITY COUNCIL OF THE CITY OF ROCKWALL, TEXAS, THIS THE 8<sup>TH</sup> DAY OF SEPTEMBER, 2020.

 ATTEST:
 Jim Pruitt, Mayor

 Kristy Cole, City Secretary
 APPROVED AS TO FORM:

 Frank J. Garza, City Attorney
 Ist Reading: August 17, 2020

 1st Reading: August 17, 2020
 Page 3

 Z2020-031: South Saddle Star Estates
 Page 3

Ordinance No. 20-XX; PD-79

#### Legal Description and Survey

#### <u>TRACT 1:</u>

*BEING* 44.292 acres of land situated in the P. B. Harrison Survey, Abstract No. 97, Rockwall County, Texas, and being part of two tracts of land, the "*First Tract*" being a called 32.5 acres and the "*Second Tract*" being a called 32 acres, described in a Special Warranty Deed to R & R Hance Investments, LP., recorded as Instrument No. 2008-00396963 and in Volume 5433, Page 49 of the Deed Records of Rockwall County, Texas (DRRCT), SAVE AND EXCEPT the called "Parcel 16 (Parts 1 and 2)" conveyed to the City of Rockwall, recorded as Instrument No. 2007-00380919 and in Vol u me 5124, Page 210 (DRRCT), and being more particularly described as follows:

*BEGINNING* at a 1/2" capped iron rod stamped, "6081," found for corner in the northeasterly right-of-way line of John King Boulevard (120' right-of-way) at the com mon north corner of said "Part 1" of Parcel 16 and called "Parcel 15" conveyed to the City of Rockwall, recorded as Instrument No. 2009-00424601 and in Volume 5951, Page 84 (DRRCT), said point also being in the common line of said "First Tract" and a called 29.185 acre tract of land conveyed to Gideon Grove Ltd., recorded as Instrument No. 20150000014609 of the Official Public Records of Rockwall County, Texas;

*THENCE* North 72°06'44" West along the common northeasterly line of said John King Boulevard and said Part 1, a distance of 1,126.56 feet to a point for corner at the beginning of a tangent curve to the right, having a radius of 1,140.00 feet and a chord which bears North 44° 02' 06" West, a distance of 1,073.12-feet;

*THENCE* in the northwesterly direction along said curve to the right, and last mentioned common line, through a central angle of 56°09'19", an arc distance of 1,117.31-feet to a 1/2" iron rod with a yellow cap stamped, "RPLS 3963," set for corner at the end of said curve and at the most northerly corner of said Part 1;

*THENCE* North 00°38'27" West continuing along the east right-of-way line of said John King Boulevard, a distance of 261.96 feet to a "PK" nail set for corner at the southwest corner of said Part 2;

*THENCE* North 89°38'44" East along the south line of said Part 2, a distance of 50.00 feet to a 1/2" iron rod with a yellow cap found for the southeast corner thereof;

*THENCE* North 00°38'27" West along the east line of said Part 2, a distance of 40.00 feet to a 1/2" iron rod with a yellow cap found for the northeast corner thereof in the north line of said Second Tract and being in the south line of a tract of land conveyed to Randy and Gwen Reed, recorded in Volume 260, Page 1 (DRRCT);

*THENCE* North 89°38'05" East along the common line of last mentioned tracts, at 1,051.89 feet passing a 1/2" iron rod found for the southeast corner of said Reed tract com mon to the southwest corner of Park Ridge Estates, an addition to the City of Rockwall, according to the Plat thereof recorded in Cabinet A, Page 390 of the Plat Records of Rockwall County, Texas (PRRCT), and continuing along the north line of said Second Tract and the south line of said Park Ridge Estates, a total distance of 1,736.25 feet to a 3/8" iron rod found for the com mon east corner thereof, and being in the west line of Block A of Windmill Valley Subdivision, an addition to the City of Rockwall, according to the Plat thereof recorded in Cabinet A, Page 157 (PRRCT);

*THENCE* South 01°17'27" East along the common line of said Second Tract and said Block A, a distance of 669.75 feet to a 1/2" iron rod found for the southwest corner of said Block A, and being the northwest corner of said 29.185 acre tract;

*THENCE* South 01°30'45" East along the west line of said 29.185-acre tract and partially along the east lines of said First Tract and said Second Tract, a distance of 761.52 feet to the PLACE OF BEGINNING and Containing 44.292 acres, or 1,929,345 square feet, of land.

#### Legal Description and Survey

#### TRACT 2:

*BEING* 11.121 acres of land situated in the P. B. Harrison Survey, Abstract No. 97, Rockwall County, Texas, and being all of a called 11.126 acre tract of land described in a Warranty Deed with Vendor's Lien to Randy Reed and wife, Gwen Reed, recorded in Volume 260, Page 1 of the Deed Records of Rockwall County, Texas (DRRCT), and being more particularly described as follows:

*BEGINNING* at a 1/2" iron rod found for corner near the edge of an asphalt surface in the east margin of Hays Road, said point being the common west corner of said Reed tract and a tract of land conveyed to Stephen L. Branch and Judy C. Branch, recorded in Volume 234, Page 527 (DRRCT);

*THENCE* North 89°26'12" East along the common line of last mentioned tracts, a distance of 1,092.52feet to a 1/2" iron rod found for the common east corner thereof, and being in the west line of Park Ridge Estates, an addition to the City of Rockwall, according to the Plat thereof recorded in Cabinet A, Page 390 of the Plat Records of Rockwall County, Texas (PRRCT);

*THENCE* South 00°30'07" East along the common line of said Reed tract and said Park Ridge Estates, a distance of 446.60 feet to a 1/2" iron rod found for the common south corner thereof, and being in the north line of a called 32 acre tract described, in a Special Warranty Deed to R & R Hance Investments, L.P., as "*Second Tract*," recorded as Instrument No. 2008-00396963 and in Volume 5433, Page 49 (DRRCT);

*THENCE* South 89°38'05" West along the common line of said Second Tract and said Reed tract, a distance of 1,086.19-feet to a 1/2" iron rod found at the southwest corner of said Reed tract and being in the east margin of said Hays Road;

*THENCE* North 01°19'17" West along the west line of said Reed tract and the east line of said Hays Road, a distance of 442.88-feet to the PLACE OF BEGINNING and Containing 11.121-acres, or 484,450 square feet, of land.

#### TRACT 3:

*BEING* 14.955 acres of land situated in the P.B. Harrison Survey, Abstract No. 97, Rockwall County, Texas, and all of a called 15.00 acre tract of land described in a Warranty Deed to Steve L. Branch and wife Judy C. Branch, recorded in Volume 234, Page 527 of the Deed Records of Rockwall County, Texas (DRRCT), and being more particularly described as follows:

*BEGINNING* at a 1/2" iron rod found for corner in the original Hays Road at the common west corner of said 15.00 acre tract and a tract of land described in a deed to Randy and Gwen Reed, recorded in Volume 260, Page 1 (DRRCT);

*THENCE* North 01°10'15" West, continuing along and within Hays Road and with the west line of said 15.00 acre Branch tract, a distance of 596.15 feet, to a 1/2" iron rod found for corner at the northwest corner thereof, common to the southwest corner of a called 15.00 acre tract of land described in a deed to Gerald Glen Cox and wife Rosalba Cox, recorded in Volume 3295 Page 9, (DRRCT);

*THENCE* North 89°26'26" East, along the common line of last mentioned tracts, a distance of 1,099.11 feet, to a point for corner at the common east corner thereof, and also being in the west line of Park Ridge Estates, an addition to the City of Rockwall, according to the Plat thereof recorded in Cabinet A, Page 390 of the Plat Records of Rockwall County, Texas (PRRCT), from which a 1/2" iron rod with a yellow cap stamped "5034" bears South 68°26'26" West, a distance of 0.18 feet;

### Legal Description and Survey

*THENCE* South 00°32'13" East, along the common line of said Branch tract and said Park Ridge Estates, a distance of 596.04 feet, to a 1/2" iron rod found for corner at the southeast corner thereof, common to the northeast corner of said Reed tract;

*THENCE* South 89°26'12" West, along the common line of last-mentioned tracts, a distance of 1,092.52 feet to PLACE OF BEGINNING and Containing 653,191 square feet, or 14.995 acres of land.

Z2020-031: South Saddle Star Estates Ordinance No. 20-XX; PD-79 Page 6

City of Rockwall, Texas

Exhibit 'B': Concept Plans

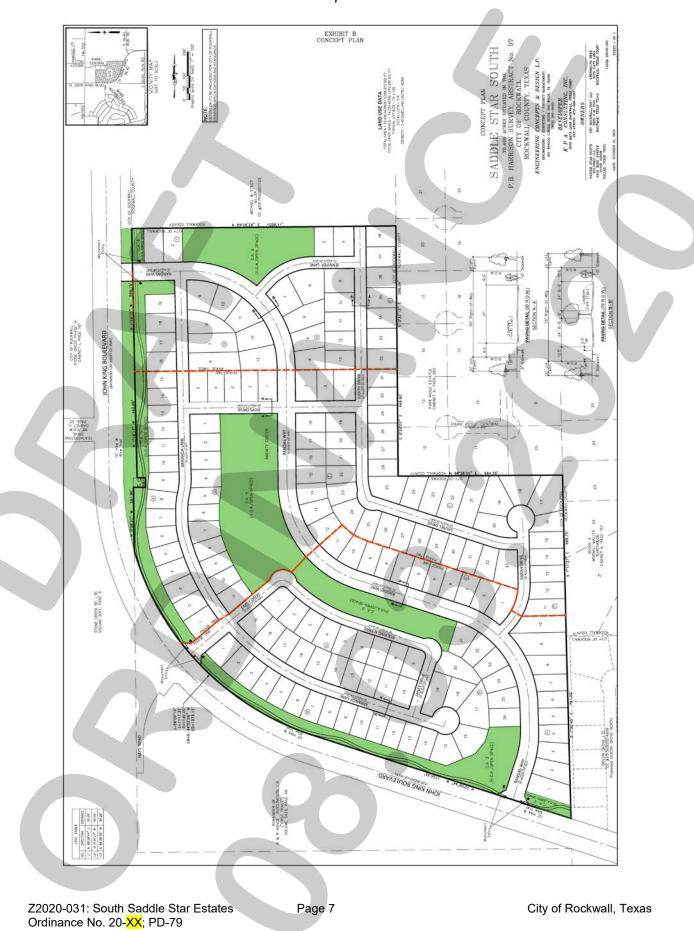
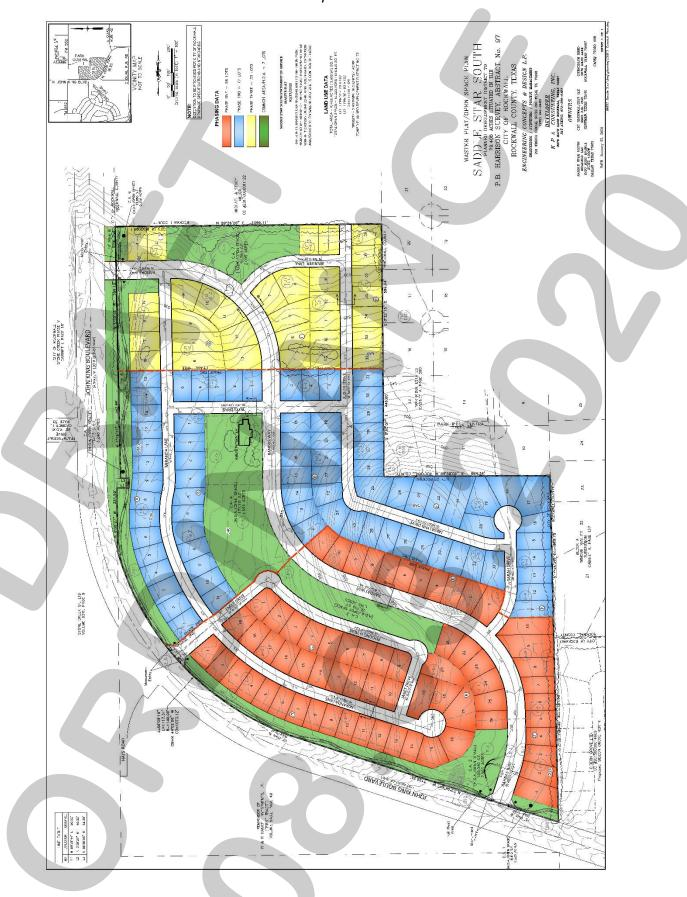


Exhibit 'B': Concept Plans



#### Development Standards.

- 1. *Permitted Uses.* Unless specifically provided by this Planned Development ordinance, only those uses permitted within the Single Family 8.4 (SF-8.4) District, as stipulated by the *Permissible Use Charts* contained in Article 04, *Permissible Uses*, of the Unified Development Code (UDC), are allowed on the *Subject Property*.
- 2. Lot Composition and Layout. The lot layout and composition shall generally conform to the Concept Plan depicted in Exhibit 'B' and stated in Table 1, which is as follows:

Table 1: Lot Composition

Lot Type	Minimum Lot Size (FT)	Minimum Lot Size (SF)	Dwelling Units (#)	Dwelling Units (%)
А	70' x 125'	8,750 SF	143	78.41%
В	80' x 125'	10,000 SF	33	21.59%
		Maximum Permitted Units:	176	100.00%

3. Density and Dimensional Requirements. Unless specifically provided by this Planned Development ordinance, the development standards stipulated by the Single Family 8.4 (SF-8.4) District, as specified by Article 05, District Development Standards, of the Unified Development Code (UDC) are applicable to all development on the Subject Property. The maximum permissible density for the Subject Property shall not exceed 2.50 dwelling units per gross acre of land; however, in no case should the proposed development exceed <u>176</u> units. All lots shall conform to the standards depicted in Table 2, which is as follows:

Table 2: Lot Dimensional Requirements

La	ot Type > A	В
Minimum Lot Width <sup>(1)</sup>	70'	80'
Minimum Lot Depth	125'	125'
Minimum Lot Area	8,750 SF	10,000 SF
Minimum Front Yard Setback <sup>(2) &amp; (5)</sup>	20'	20'
Minimum Side Yard Setback	5'	5'
Minimum Side Yard Setback (Adjacent to a Street)	<b>2) &amp; (5)</b> 10'	10'
Minimum Length of Driveway Pavement	25'	25'
Maximum Height <sup>(3)</sup>	30'	30'
Minimum Rear Yard Setback <sup>(4)</sup>	20'	20'
Minimum Area/Dwelling Unit (SF)	2,700 SF	2,700 SF
Maximum Lot Coverage	65%	65%
Permitted Encroachment into Required Setbacks (5)	Allowed	Allowed

General Notes:

- <sup>1</sup>: The minimum lot width shall be measured at the Front Yard Building Setback.
- <sup>2</sup>: The location of the *Front Yard Building Setback* as measured from the front property line.
- <sup>3</sup>: The *Maximum Height* shall be measured to the eave or top plate (whichever is greater) of the single-family home.
- <sup>4</sup>: As measured from the rear yard property line.
- <sup>5</sup>: Sunrooms, porches, stoops, bay windows, balconies, masonry clad chimneys, eaves and similar architectural features may encroach beyond the *Front Yard Building Setback* by up to ten (10) feet for any property; however, the encroachment shall not exceed five (5) feet on *Side Yard Setbacks (Adjacent to a Street)* and shall not encroach into public right-of-way [a *Sunroom* is an enclosed room no more than 15-feet in width that has glass on at least 50% of each of the encroaching faces].

- 4. Building Standards. All development shall adhere to the following building standards:
  - a. *Masonry Requirement*. The minimum masonry requirement for the exterior façades of all buildings shall be 90%. For the purposes of this ordinance, the masonry requirement shall be limited to full width brick, natural stone, and cast stone. Cementaceous fiberboard horizontal lap-siding (e.g. HardiBoard or Hardy Plank) and, stucco (*i.e. three [3] part stucco or a comparable -- to be determined by staff*) may be used for up to 50% of the masonry requirement; however, stucco (*i.e. three [3] part stucco or a comparable -- to be determined by staff*) shall be permitted through a Specific Use Permit (SUP) only.
  - b. *Roof Pitch.* A minimum of an 8:12 roof pitch is required on all structures with the exception of sunrooms and porches, which shall have a minimum of a 4:12 roof pitch.
  - c. *Garage Orientation.* This development shall adhere to the following garage orientation requirements:
    - 1. <u>Type A Lots</u>. 50% of the Type A lots shall be oriented in a traditional swing or jswing garage orientation (*i.e.* where the two [2] car garage is situated facing the side property line and the driveway swings into the garage in a 'j' configuration). These garages will be permitted to have a one (1) car garage facing the street if it is setback a minimum of 20-feet from the front façade of the single-family home. The remaining 50% of the Type A lots may be configured in a flat front entry configuration with a minimum setback of 25-feet (*i.e.* allowing the garage to be flush with the front façade of the primary structure). In this case the front façade of the primary structure does not include the permitted encroachments outline in Table 2 above.
    - 2. <u>Type B Lots</u>. The Type B lots (*i.e. the yellow lots depicted in Exhibit 'B'*) shall adhere to the following garage configurations:
      - a. 30% of the *Type B* lots may be oriented in a flat front entry configuration with a minimum setback of 25-feet (*i.e. allowing the garage to be flush with the front façade of the primary structure*).
      - b. 70% of the *Type B* lots may be configured in a *traditional swing or modified swing (i.e. where a one [1] or two [2] car garage is situated facing the side property line and the driveway swings into the garage in a 'j' configuration). On lots with a one (1) car garage configured in the <i>modified swing* a two (2) car garage will be required to be setback behind the one (1) car garage. Garages with a *traditional swing* will be permitted to have a one (1) car garage facing the street if it is setback a minimum of 20-feet from the front façade of the single-family home.

5. Anti-Monotony Restrictions. The development shall adhere to the Anti-Monotony Matrix depicted in Table 3 below (for spacing requirements see the illustration below).

<u>Table 3: Ar</u>	ti-Monotony Matrix	
Lot Type	Minimum Lot Size	Elevation Features
A	70' x 125'	(1), (2), (3), (4)
В	80' x 125'	(1), (2), (3), (4)

- Identical brick blends or paint colors may not occur on adjacent (*side-by-side*) properties along any block face without at least five (5) intervening homes of differing materials on the same side of the street beginning with the adjacent property and six (6) intervening homes of differing materials on the opposite side of the street.
- 2. Front building elevations shall not repeat along any block face without at least five (5) intervening homes of differing appearance on the same side of the street and six (6) intervening homes of differing appearance on the opposite side of the street. The rear elevation of homes backing to open spaces or on John King Boulevard shall not repeat without at least five (5) intervening homes of differing appearance. Homes are considered to have a differing appearance if any of the following two (2) items deviate:
  - (a) Number of Stories
  - (b) Permitted Encroachment Type and Layout
  - (c) Roof Type and Layout
  - (d) Articulation of the Front Façade
- 3. Permitted encroachments (*i.e. porch and sunroom*) elevations shall not repeat or be the same along any block face without at least five (5) intervening homes of sufficient dissimilarity on the same side of the street beginning with the home adjacent to the subject property and six (6) intervening homes beginning with the home on the opposite side of the street.
- 4. Each phase of the subdivision will allow for a maximum of four (4) compatible roof colors, and all roof shingles shall be an architectural or dimensional shingle (*3-Tab Roofing Shingles are prohibited*).

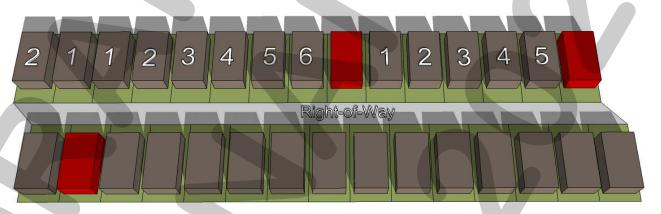
Continued on Next Page ...

Page 11

2 1 2 3 4 5 6 1 2 3 4 5 Right-of-Way

Illustration 1: Properties line up on the opposite side of the street. Where RED is the subject property.

Illustration 2: Properties do not line up on opposite side of the street. Where RED is the subject property.



- *Fencing Standards.* All individual residential fencing and walls shall be architecturally compatible with the design, materials and colors of the primary structure on the same lot, and meet the following standards:
  - Wood Fences. All wood fences shall be constructed of a standard fencing material (minimum of ½" thickness or better; spruce fencing will not be allowed), and use fasteners that are hot dipped galvanized or stainless steel. Wood fences facing onto a street shall be painted and/or stained and sealed with all pickets being placed on the public side facing the street. All wood fences shall be smooth-finished, free of burs and splinters, and be a maximum of six (6) feet in height.
  - 2. Wrought Iron/Tubular Steel. Lots located along the perimeter of roadways, abutting open spaces, greenbelts and parks shall be required to install a wrought iron or tubular steel fence. Wrought iron/tubular steel fences can be a maximum of six (6) feet in height.
  - 3. Corner Lots. Corner lots fences (*i.e. adjacent to the street*) shall provide masonry columns at 45-feet off center spacing that begins at the rear of the property line. A maximum of six (6) foot solid *board-on-board panel* fence constructed utilizing cedar fencing shall be allowed between the masonry columns along the side and/or rear lot adjacent to a street. In addition, the fencing shall be setback from the side property

6.

### Exhibit 'C':

#### Development Standards

line adjacent to a street a minimum of five (5) feet. The property owner shall be required to maintain both sides of the fence.

- 4. Solid Fences (including Wood Fences). All solid fences shall incorporate a decorative top rail or cap detailing into the design of the fence.
- 7. Landscape and Hardscape Standards.
  - a. Landscape. Landscaping shall be reviewed and approved with the PD Site Plan. All Canopy/Shade Trees planted within this development shall be a minimum of four (4) caliper inches in size and all Accent/Ornamental/Under-Story Trees shall be a minimum of four (4) feet in total height. The following tree species are approved for planting within this subdivision:
    - 1. Canopy/Shade Trees. Bald Cyprus, Cedar Elm, Texas Red Oak, Homestead Elm, Lace Bark Elm, Chinese Pistachio, Shumard Oak, Sycamore, and Burr Oak.
    - Accent/Ornamental/Under-Story Trees. Texas Redbud, Eve's Necklace, Mexican Plum, Downy Hawthorn, Crepe Myrtle, Texas Mountain Laurel, Vitex, and Desert Willow.
  - b. *Landscape Buffers.* All landscape buffers and plantings located within the buffers shall be maintained by the Homeowner's Association (HOA).
    - 1. Landscape Buffer and Sidewalks (John King Boulevard). A minimum of a 50-foot landscape buffer shall be provided along the frontage of John King Boulevard (*outside of and beyond any required right-of-way dedication*), and shall incorporate ground cover, a *built-up* berm and shrubbery along the entire length of the frontage. Berms and shrubbery shall have a minimum height of 30-inches and a maximum height of 48-inches. In addition, three (3) canopy trees and four (4) accent trees shall be planted per 100-feet of linear frontage. The developer shall also be responsible for the construction of a ten (10) foot curvilinear sidewalk situated within the 50-foot landscape buffer adjacent to John King Boulevard.
  - c. Streetscape Landscaping. Prior to the issuance of a Certificate of Occupancy (CO), all residential, single family lots situated within the proposed subdivision shall be landscaped with canopy trees from the list stipulated by Section 7(1) of this ordinance in the following sizes and proportions:
    - 1. Two (2), three (3) inch trees measured six (6) inches above the root ball shall be planted in the front yard of an interior lot.
    - 2. Two (2), three (3) inch trees measured six (6) inches above the root ball shall be planted in the front yard of a corner lot and two (2), three (3) inch caliper trees shall be planted in the side yard facing the street.

Note: For the purposes of this section only [i.e. Section 7(3)], the term "front yard" includes the area within the dedicated right-of-way for a parkway immediately adjoining the front yard of the lot.

#### Exhibit 'C':

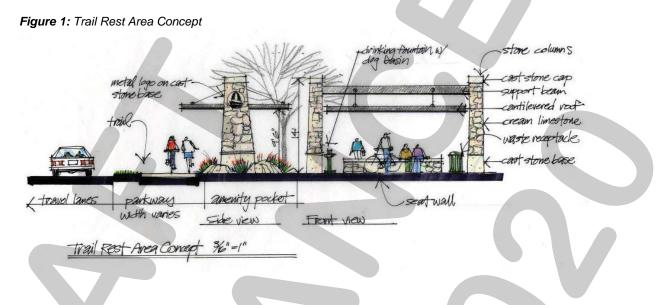
#### Development Standards

- d. *Irrigation Requirements*. Irrigation shall be installed for all required landscaping located within common areas, landscape buffers and/or open space. Irrigation installed in these areas shall be designed by a Texas licensed irrigator or landscape architect and shall be maintained by the Homeowner's Association.
- e. *Hardscape*. Hardscape plans indicating the location of all sidewalks and trails shall be reviewed and approved with the PD Site Plan.
- 8. *Street.* All streets (*excluding drives, fire lanes and private parking areas*) shall be built according to City street standards.
- 9. *Lighting.* Light poles shall not exceed 20-feet in total height (*i.e. base and lighting standard*). All fixtures shall be directed downward and be positioned to contain all light within the development area.
- 10. *Sidewalks.* At a maximum, all sidewalks adjacent to a street shall begin two (2) feet behind the right-of-way line and be five (5) feet in overall width.
- 11. Buried Utilities. New distribution power-lines required to serve the Subject Property shall be placed underground, whether such lines are located internally or along the perimeter of the Subject Property, unless otherwise authorized by the City Council. Temporary power-lines constructed across undeveloped portions of the Subject Property to facilitate development phasing and looping may be allowed above ground, but shall not be considered existing lines at the time the area is developed, and if they are to become permanent facilities, such lines shall be placed underground pursuant to this paragraph. Franchise utilities shall be placed within a ten (10) foot public utility easement behind the sidewalk, between the home and the property line.
- 12. Open Space. The development shall consist of a minimum of 20% open space (or 14.082-acres), and generally conform to the Concept Plan contained in Exhibit 'B' of this ordinance. All open space areas shall be maintained by the Homeowner's Association (HOA).

Continued on Next Page ...

Page 14

13. *Trail Rest Area.* The developer shall be responsible for the construction of a *Trail Rest Area* that generally conforms to the rest area depicted in *Figure 1* (*below*).



- 14. *Neighborhood Signage.* Permanent subdivision identification signage shall be permitted at all major entry points for the proposed subdivision. Final design and location of any entry features shall be reviewed and approved with the *PD Site Plan*.
- 15. Homeowner's Association (HOA). A Homeowner's Association shall be created to enforce the restrictions established in accordance with the requirements of Section 38-15 of the Subdivision Regulations contained within the Municipal Code of Ordinances of the City of Rockwall. The HOA shall also maintain all neighborhood parks, trails, open space and common areas, irrigation, landscaping, screening fences associated with this development.
- 16. *Variances*. The variance procedures and standards for approval that are set forth in the Unified Development Code shall apply to any application for variances to this ordinance.



#### CITY OF ROCKWALL PLANNING AND ZONING COMMISSION CASE MEMO

PLANNING AND ZONING DEPARTMENT 385 S. GOLIAD STREET • ROCKWALL, TX 75087 PHONE: (972) 771-7745 • EMAIL: PLANNING@ROCKWALL.COM

TO:	Planning and Zoning Commission
DATE:	August 11, 2020
APPLICANT:	Erick Cruz Mendoza
CASE NUMBER:	Z2020-032; Specific Use Permit (SUP) for a Residential Infill for 481 Blanche Drive

#### <u>SUMMARY</u>

Hold a public hearing to discuss and consider a request by Erick Cruz Mendoza for the approval of a <u>Specific Use Permit</u> (<u>SUP</u>) for Residential Infill in an Established Subdivision for the purpose of constructing a single-family home on a 0.165-acre parcel of land identified as Lot 873-A, Rockwall Lake Estates #2 Addition, City of Rockwall, Rockwall County, Texas, zoned Planned Development District 75 (PD-75) for Single-Family 7 (SF-7) District land uses, addressed as 481 Blanche Drive, and take any action necessary.

#### BACKGROUND

The subject property was originally platted as Lot 873-A of the Rockwall Lake Properties Development No. 2 Addition, which was filed with Rockwall County on April 23, 1968. On February 17, 2009, the subject property -- *along with the rest of the Lake Rockwall Estates Subdivision* -- was annexed into the City of Rockwall by *Ordinance No. 09-07*. At the time of annexation, two (2) manufactured homes were situated on the subject property. On September 21, 2009, the City Council rezoned the Lake Rockwall Estates Subdivision from an Agricultural (AG) District to Planned Development District 75 (PD-75) [*Ordinance No. 09-37*] for Single-Family 7 (SF-7) District land uses. On January 4, 2016, the City Council amended Planned Development District 75 (PD-75) with *Ordinance No. 16-01*, which made minor changes to the *Consideration of a Special Request* section of the ordinance. Based on aerial imagery, at some point between March 31, 2011 and April 4, 2012, the two (2) manufactured homes situated on the subject property were demolished. The subject property has remained vacant since this demolition.

#### <u>PURPOSE</u>

The applicant, is requesting the approval of a Specific Use Permit (SUP) for the purpose of constructing a single-family home on the subject property in accordance with Subsection 02.03(B)(11), *Residential Infill in or Adjacent to an Established Subdivision*, of Article 04, *Permissible Uses*, of the Unified Development Code (UDC).

#### ADJACENT LAND USES AND ACCESS

The subject property is located at 481 Blanche Drive. The land uses adjacent to the subject property are as follows:

- <u>North</u>: Directly north of the subject property are multiple lots zoned Planned Development District 75 (PD-75) for Single-Family 7 (SF-7) District land uses. These properties are mostly developed with mobile/manufactured homes, with some of the lots being developed with single-family homes. Beyond this is Evans Road, which is classified as a *R2* (*residential, two [2] lane, undivided roadway*) on the Master Thoroughfare Plan contained in the OURHometown Vision 2040 Comprehensive Plan.
- <u>South</u>: Directly south of the subject property are multiple lots zoned Planned Development District 75 (PD-75) for Single-Family 7 (SF-7) District land uses. These properties are mostly developed with mobile/manufactured homes, with some of the lots being developed with single-family homes. Beyond this is County Line Road, which is classified as a *Minor Collector* on the Master Thoroughfare Plan contained in the OURHometown Vision 2040 Comprehensive Plan.

- *East*: Directly east of the subject property are multiple lots zoned Planned Development District 75 (PD-75) for Single-Family 7 (SF-7) District land uses. These properties are mostly developed with mobile/manufactured homes, with some of the lots being developed with single-family homes. Beyond this is Lynne Drive, which is classified as a *R2 (residential, two [2] lane, undivided roadway*) on the Master Thoroughfare Plan contained in the OURHometown Vision 2040 Comprehensive Plan.
- <u>West</u>: Directly west of the subject property is Blanche Drive, which is identified as a *R2* (*residential, two* [2] *lane, undivided roadway*) on the Master Thoroughfare Plan. Beyond this are multiple lots zoned Planned Development District 75 (PD-75) for Single-Family 7 (SF-7) District land uses. These properties are mostly developed with mobile/manufactured homes, with some of the lots being developed with single-family homes.

#### CHARACTERISTICS OF THE REQUEST AND CONFORMANCE TO THE CITY'S CODES

Article 13, *Definitions*, of the Unified Development Code (UDC) defines *Residential Infill in or Adjacent to an Established Subdivision* as "(t)he new development of a single-family home or duplex on an existing vacant or undeveloped parcel of land or the redevelopment of a developed parcel of land for a new single-family home or duplex within an established subdivision that is mostly or entirely built-out." An *established subdivision* is further defined in Subsection 02.03(B)(11) of Article 04, *Permissible Uses*, of the UDC as "...a subdivision that consists of five (5) or more lots, that is 90% developed, and that has been in existence for more than ten (10) years." The subject property is part of the Lake Rockwall Estates Subdivision, which has been in existence since before 1968 and is considered to be more than 90% developed. The *Permissible Uses*, of the UDC, requires a Specific Use Permit (SUP) for *Residential Infill in or Adjacent to an Established Subdivision* in all single-family zoning districts, the Two-Family (2F) District, the Downtown (DT) District, and the Residential-Office (RO) District. This property, being in a Planned Development District for Single-Family 7 (SF-7) District land uses, requires a Specific Use Permit (SUP).

In addition, Subsection 02.03(B)(11) of Article 04, *Permissible Uses*, of the UDC states that, "...the Planning and Zoning Commission and City Council shall consider the proposed size, location, and architecture of the home compared to the existing housing ... [and] (a)II housing proposed under this section [*i.e. Residential Infill in or Adjacent to an Established Subdivision*] shall be constructed to be architecturally and visually similar or complimentary to the existing housing ..." The following is a summary of observations concerning the housing on Chris Drive compared to the house proposed by the applicant:

Housing Design and Characteristics	Existing Housing on Blanche Drive Between Evans Road and the Subject Property	Proposed Housing
Building Height	One (1) Story	One (1) Story
Building Orientation	All of the homes located along Blanche Drive are oriented toward Blanche Drive.	The front elevation of the home will face onto Blanche Drive.
Year Built	1975-2000	N/A
Building SF on Property	672 SF - 1,808 SF	2,192 SF (1,767 SF of Air-Conditioned Space)
Building Architecture	Various (Majority Mobile/Manufactured Homes)	Comparable Architecture to Newer Single-Family Homes
Building Setbacks:		
Front	Estimated Between 15-Feet and 20-Feet	X>20-Feet
Side	The side yard setbacks appear to be between zero (0) and greater than six (6) feet.	X>5-Feet
Rear	The rear yard setbacks appear to be greater than ten (10) feet.	36.33-Feet
Building Materials	HardiBoard, Aluminum & Wood Siding, Modular Paneling, Masonite Siding, and Brick.	Combination of HardiBoard Siding, Brick, and Stone
Paint and Color	Yellow, Tan, Brown, White, Green, and Teal	Undefined by the Applicant
Roofs	Composite Shingles and Metal	Asphalt Composite Shingle
Driveways/Garages	Driveways are all in the front and visible from	The garage will be a flat front entry garage with the
	Blanche Drive; however, some are behind front	driveway facing onto Blanche Drive.
	yard fences. None of the homes have enclosed	
	garages.	

According to Section 04, *Residential Parking*, of Article 06, *Parking and Loading*, of the Unified Development Code (UDC), "(i)n single-family or duplex districts, parking garages must be located at least 20-feet behind the front façade for front entry garages ..." In this case, the applicant is proposing to put the garage less than one (1) foot behind the front façade of the single-family home, and if approved the Planning and Zoning Commission and City Council will be waiving this requirement. Staff should note that this waiver has been approved in the Lake Rockwall Estates Subdivision in the past, and that the single-family home directly west of the subject property appears to be in the same configuration as the proposed home. With the exception of the garage orientation, the proposed single-family home meets all of the density and dimensional requirements for the Single Family 7 (SF-7) District as stipulated by the Unified Development Code (UDC). For the purpose of comparing the proposed home to the existing single-family housing located adjacent to or in the vicinity of the *subject property*, staff has provided photos of the properties along Blanche Drive and the proposed building elevations in the attached packet. The approval of this request is a discretionary decision for the City Council pending a recommendation from the Planning and Zoning Commission and a finding that the proposed house will not have a negative impact on the existing subdivision.

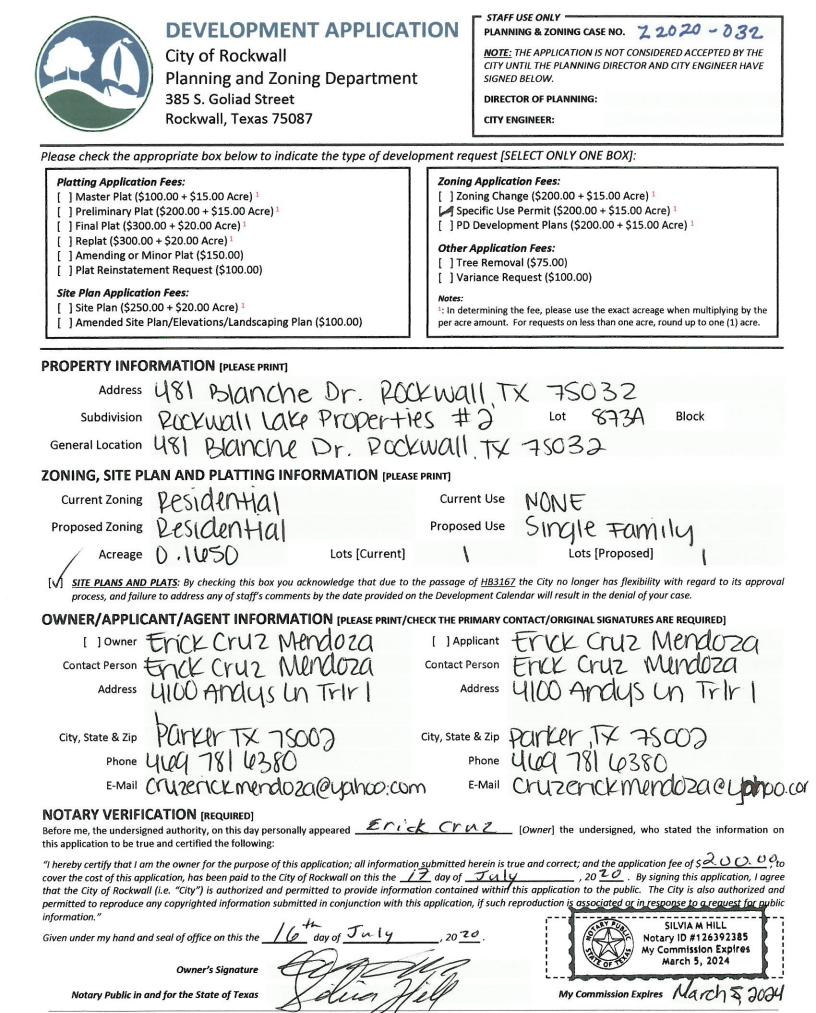
#### **NOTIFICATIONS**

On July 23, 2020, staff mailed 129 notices to property owners and occupants within 500-feet of the subject property. There were no Homeowner's Associations (HOAs) or Neighborhood Organizations within 1,500-feet of the subject property participating in the Neighborhood Notification Program to notify. Additionally, staff posted a sign on the subject property, and advertised the public hearings in the Rockwall Herald Banner as required by the Unified Development Code (UDC). At the time this report was drafted, staff had received three (3) notices in favor of the applicant's request.

#### **CONDITIONS OF APPROVAL**

If the Planning and Zoning Commission chooses to recommend approval of the applicant's request for a Specific Use Permit (SUP) to construct a single-family home as a *Residential Infill within an Established Subdivision*, then staff would propose the following conditions of approval:

- (1) The applicant shall be responsible for maintaining compliance with the operational conditions contained in the Specific Use Permit (SUP) ordinance and which are detailed as follows:
  - (a) Development of the *Subject Property* shall generally conform to the *<u>Residential Plot Plan</u>* as depicted in *Exhibit 'B'* of the draft ordinance.
  - (b) Construction of a single-family home on the *Subject Property* shall generally conform to the *Building Elevations* depicted in *Exhibit 'C'* of the draft ordinance; and,
  - (c) Once construction of the single-family home has been completed, inspected, and accepted by the City, the Specific Use Permit (SUP) shall expire, and no further action by the property owner shall be required.
- (2) Any construction resulting from the approval of this Specific Use Permit (SUP) shall conform to the requirements set forth by the Unified Development Code (UDC), the International Building Code (IBC), the Rockwall Municipal Code of Ordinances, city adopted engineering and fire codes and with all other applicable regulatory requirements administered and/or enforced by the state and federal government.







### City of Rockwall Planning & Zoning Department

Planning & Zoning Department 385 S. Goliad Street Rockwall, Texas 75032 (P): (972) 771-7745 (W): www.rockwall.com The City of Rockwall GIS maps are continually under development and therefore subject to change without notice. While we endeavor to provide timely and accurate information, we make no guarantees. The City of Rockwall makes no warranty, express or implied, including warranties of merchantability and fitness for a particular purpose. Use of the information is the sole responsibility of the user.



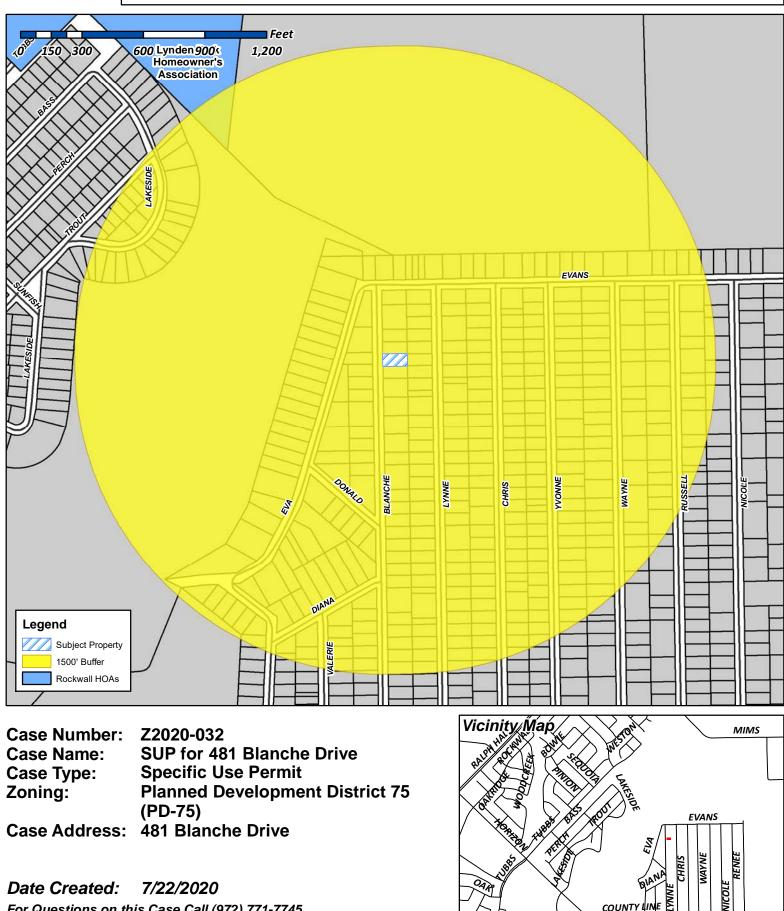
**City of Rockwall** 

Planning & Zoning Department 385 S. Goliad Street Rockwall, Texas 75087 (P): (972) 771-7745 (W): www.rockwall.com

The City of Rockwall GIS maps are continually under development and therefore subject to change without notice. While we endeavor to provide timely and accurate information, we make no guarantees. The City of Rockwall makes no warranty, express or implied, including warranties of merchantability and fitness for a particular purpose. Use of the information is the sole responsibility of the user.



COUNTY LINE



For Questions on this Case Call (972) 771-7745

From:	Gamez, Angelica
Cc:	Miller, Ryan; Gonzales, David; Henry Lee
Subject:	Neighborhood Notification Program
Date:	Tuesday, July 21, 2020 10:12:36 AM
Attachments:	Public Notice (07.20.2020).pdf HOA Map (07.20.2020).pdf

HOA/Neighborhood Association Representative:

Per your participation in the <u>Neighborhood Notification Program</u>, you are receiving this notice to inform your organization that a zoning case has been filed with the City of Rockwall that is located within 1,500-feet of the boundaries of your neighborhood. As the contact listed for your organization, you are encouraged to share this information with the residents of your subdivision. Please find the attached map detailing the property requesting to be rezoned in relation to your subdivision boundaries. Additionally, below is the summary of the zoning case that will be published in the Rockwall Herald Banner on <u>Friday</u>, July 31, 2020. The Planning and Zoning Commission will hold a public hearing on <u>Tuesday</u>, August 11, 2020 at 6:00 PM, and the City Council will hold a public hearing on <u>Monday</u>, August 17, 2020 at 6:00 PM. Both hearings will take place at 6:00 PM at City Hall, 385 S. Goliad, Rockwall, TX 75087.

All interested parties are encouraged to submit public comments via email to <u>Planning@rockwall.com</u> at least 30 minutes in advance of the meeting. Please include your name, address, and the case number your comments are referring to. These comments will be read into the record during each of the public hearings. Additional information on all current development cases can be found on the City's website:

https://sites.google.com/site/rockwallplanning/development/development-cases.

#### Z2020-032: SUP for Residential Infill at 481 Blanche Drive

Hold a public hearing to discuss and consider a request by Erick Cruz Mendoza for the approval of a <u>Specific Use Permit (SUP)</u> for Residential Infill in an Established Subdivision for the purpose of constructing a single-family home on a 0.165-acre parcel of land identified as Lot 873-A, Rockwall Lake Estates #2 Addition, City of Rockwall, Rockwall County, Texas, zoned Planned Development District 75 (PD-75) for Single-Family 7 (SF-7) District land uses, addressed as 481 Blanche Drive, and take any action necessary.

Thank you,

#### Angelíca Gamez

Planning & Zoning Coordinator City of Rockwall 972.771.7745 Office 972.772.6438 Direct http://www.rockwall.com/planning/ **City of Rockwall** 

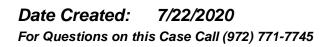


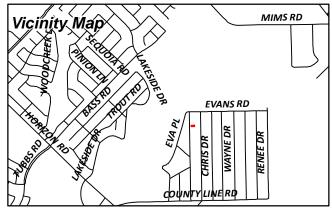
Planning & Zoning Department 385 S. Goliad Street Rockwall, Texas 75087 (P): (972) 771-7745 (W): www.rockwall.com The City of Rockwall GIS maps are continually under development and therefore subject to change without notice. While we endeavor to provide timely and accurate information, we make no guarantees. The City of Rockwall makes no warranty, express or implied, including warranties of merchantability and fitness for a particular purpose. Use of the information is the sole responsibility of the user.





Case Number: Z2020-032 Case Name: SUP for 481 Blanche Drive Case Type: Specific Use Permit Zoning: Planned Development District 75 (PD-75) Case Address: 481 Blanche Drive





PERDOMO WILFREDO 100 EVANS RD ROCKWALL, TX 75032

VICMAR I LTD & E LOFLAND 105 KAUFMAN ST ROCKWALL, TX 75087

CURRENT RESIDENT 114 EVANS ROCKWALL, TX 75032

CURRENT RESIDENT 126 DONALD ROCKWALL, TX 75032

**CASTILLO ARTURO & VICTORIA** 151 PERCH RD ROCKWALL, TX 75032

> CURRENT RESIDENT 170 EVANS ROCKWALL, TX 75032

HERREROS BERTOLDO 196 EVANS RD ROCKWALL, TX 75032

RODRIGUEZ ROMAN 220 EVANS RD ROCKWALL, TX 75032

**ROJAS MARCOS** 234 EVANS RD ROCKWALL, TX 75032

**POWELL CONNIE S 304 CARISSA COURT** MESQUITE, TX 75150

THELWELL LINDA **1013 BLACKBERRY TRL** LANCASTER, TX 75134

CURRENT RESIDENT 106 EVANS ROCKWALL, TX 75032

**OLIVARES JAMES B & MARTINA** 1209 QUAIL DR GARLAND, TX 75040

> CURRENT RESIDENT 140 EVANS ROCKWALL, TX 75032

AYALA MA DEJESUS CONTRERAS 154 RUSSELL DR ROCKWALL, TX 75032

> HERREROS BERTOLDO 180 EVANS RD

ADAMS JAMES & DEBBIE 208 SUMMIT RIDGE DR ROCKWALL, TX 75087

230 CHRIS DR ROCKWALL, TX 75032

SILVA JORGE & ELIZABETH 3078 S FM 551 ROYSE CITY, TX 75189

SILVA BERTHA 1041 E FM 552 ROCKWALL, TX 75087

YANEZ NANCY & JOSE ANTONIO 1091 SABINE CREEK RD ROYSE CITY, TX 75189

FERNANDEZ URBANO ALVARADOO & SON ARMADO FERNANDEZ 1235 VZ COUNTY ROAD 3425 WILLS POINT, TX 75169

> **GUEVARA JOSE E & MARIS** 140 OVERBROOK DR ROCKWALL, TX 75032

CURRENT RESIDENT 160 EVANS ROCKWALL, TX 75032

GONZALEZ JOSE CRESCENCIO 185 BLANCHE DR ROCKWALL, TX 75032

**ORELLANA JUAN C & MARICELA** 220 CRAWFORD LN ROYSE CITY, TX 75189

> CHAVEZ LAWRENCE A 2309 1/2 CHURCH ST LAS VEGAS, NM 87701

NAVA LUZ A 2994 S FM 551 ROYSE CITY, TX 75189

QUEVEDO LUIS & FELIZA 3326 BURNING TREE LN GARLAND, TX 75042

YANES MARIA TERESA

MORENO RICARDO 275 CHRIS DR ROCKWALL, TX 75032

ROCKWALL, TX 75032

RODRIGUEZ HERMAN & APRIL 373 BLANCHE DR ROCKWALL, TX 75032

> CURRENT RESIDENT 390 BLANCHE ROCKWALL, TX 75032

> VARGAS FRANCISCO 401 LYNNE DR ROCKWALL, TX 75032

> CURRENT RESIDENT 411 LYNNE ROCKWALL, TX 75032

> CARRILLO OMAR ROSALES MARIA M 416 BLANCHE DR ROCKWALL, TX 75032

DOMINGUEZ SALVADOR & DIANA 420 LYNNE DRIVE ROCKWALL, TX 75032

AVALOS EDUARDO & CARMEN 432 BLANCHE DR ROCKWALL, TX 75032

> CURRENT RESIDENT 438 LYNNE ROCKWALL, TX 75032

GOMEZ MIGUEL URBINA AND LILIA GARCIA RANGEL 444 CHRIS DR ROCKWALL, TX 75032

> LICEA JOSE & LYTA 448 LYNNE DR ROCKWALL, TX 75032

RAMIREZ RIGOBERTO AND MARGARITA ESCOBAR 376 BLANCHE DR ROCKWALL, TX 75032

SANCHEZ JULIO & MARIA 400 CHRIS DR ROCKWALL, TX 75032

CURRENT RESIDENT 405 BLANCHE ROCKWALL, TX 75032

OLGUIN CIRILO 412 CHRIS DR ROCKWALL, TX 75032

CURRENT RESIDENT 419 BLANCHE ROCKWALL, TX 75032

CARDENAS RODOLFO 424 CHRIS DR ROCKWALL, TX 75032

HERNANDEZ GREGORIA HERNANDEZ 434 CHRIS ROCKWALL, TX 75032

> ANAYA JUAN C & RAUL 439 PERCH RD ROCKWALL, TX 75032

CURRENT RESIDENT 445 CHRIS ROCKWALL, TX 75032

VAZQUEZ JUAN & MARIA BARBARA MURILLO 452 BLANCHE DR ROCKWALL, TX 75032 CURRENT RESIDENT 389 BLANCHE ROCKWALL, TX 75032

CONTRERAS-AYALA JORGE 400 LYNNE ROCKWALL, TX 75032

> CURRENT RESIDENT 408 BLANCHE ROCKWALL, TX 75032

> CURRENT RESIDENT 412 LYNNE ROCKWALL, TX 75032

> CARRILLO DIEGO 419 LYNNE DR ROCKWALL, TX 75032

CURRENT RESIDENT 429 CHRIS ROCKWALL, TX 75032

CURRENT RESIDENT 435 BLANCHE ROCKWALL, TX 75032

TORRES ALONSO 441 LYNNE DR ROCKWALL, TX 75032

CURRENT RESIDENT 447 LYNNE ROCKWALL, TX 75032

CURRENT RESIDENT 453 LYNNE ROCKWALL, TX 75032 CURRENT RESIDENT 455 BLANCHE ROCKWALL, TX 75032

CURRENT RESIDENT 462 CHRIS ROCKWALL, TX 75032

CURRENT RESIDENT 465 CHRIS ROCKWALL, TX 75032

CURRENT RESIDENT 474 CHRIS ROCKWALL, TX 75032

CURRENT RESIDENT 481 BLANCHE ROCKWALL, TX 75032

CURRENT RESIDENT 485 EVA ROCKWALL, TX 75032

ZAYAS GABRIEL & JESSICA JO 490 LYNNE DR ROCKWALL, TX 75032

> CURRENT RESIDENT 494 EVA ROCKWALL, TX 75032

SUAREZ ERIKA & ALFREDO ESTRADA 497 BLANCHE ROCKWALL, TX 75032

> DIAZ MARIA L FLORES 503 LYNNE DR ROCKWALL, TX 75032

CURRENT RESIDENT 457 CHRIS ROCKWALL, TX 75032

CURRENT RESIDENT 463 EVA ROCKWALL, TX 75032

CURRENT RESIDENT 472 LYNNE ROCKWALL, TX 75032

BENTLEY FRED W 476 BLANCHE DR ROCKWALL, TX 75032

CASTILLO IGNACIO 481 LYNNE DR ROCKWALL, TX 75032

SMITH HELEN A 486 CHRIS DR ROCKWALL, TX 75032

CASTILLO SIXTO & MARIA 491 CHRIS DR ROCKWALL, TX 75032

DIAZ JOSE LUIS & MARICELA 494 LYNNE DR ROCKWALL, TX 75032

CURRENT RESIDENT 498 LYNNE ROCKWALL, TX 75032

MEDRANO JOSE & JUANA 505 EVA PL ROCKWALL, TX 75032 CURRENT RESIDENT 458 LYNNE ROCKWALL, TX 75032

CURRENT RESIDENT 464 BLANCHE ROCKWALL, TX 75032

JARAMILLO GABRIELA 473 BLANCHE DR ROCKWALL, TX 75032

NEVAREZ LUIS E & ALMA 479 CHRIS DR ROCKWALL, TX 75032

GARZA ISAI 482 EVA PL ROCKWALL, TX 75032

CURRENT RESIDENT 488 BLANCHE ROCKWALL, TX 75032

CURRENT RESIDENT 491 LYNNE ROCKWALL, TX 75032

CURRENT RESIDENT 496 CHRIS ROCKWALL, TX 75032

VELASQUEZ LORENA 501 CHRIS DRIVE ROCKWALL, TX 75033

CURRENT RESIDENT 506 CHRIS ROCKWALL, TX 75032 CURRENT RESIDENT 506 EVA ROCKWALL, TX 75032

CURRENT RESIDENT 513 CHRIS ROCKWALL, TX 75032

BARR CHRISTOPHER H JR 517 LYNNE DR ROCKWALL, TX 75032

CURRENT RESIDENT 520 EVA ROCKWALL, TX 75032

CURRENT RESIDENT 528 CHRIS ROCKWALL, TX 75032

CURRENT RESIDENT 532 EVA ROCKWALL, TX 75032

RODRIGUEZ ROMAN 540 CHRIS DR ROCKWALL, TX 75032

CURRENT RESIDENT 548 EVA ROCKWALL, TX 75032

RANGEL JUAN 554 WILLOW RIDGE CIR ROCKWALL, TX 75032

ROCKWALL LAKE PROPERTIES 5713 SECREST CT GOLDEN, CO 80403 AGUILAR ROSALINA 507 BLANCHE DR ROCKWALL, TX 75032

TONG HALEY AND HANH BUU TONG 513 FALLEN LEAF LN TEMPLE, TX 76502

> GARCIA JUAN 519 BLANCHE ROCKWALL, TX 75087

FLORES JAIME W & MARLENE CASTRO 520 LYNNE DR ROCKWALL, TX 75032

CURRENT RESIDENT 529 EVA ROCKWALL, TX 75032

CURRENT RESIDENT 532 LYNNE ROCKWALL, TX 75032

CURRENT RESIDENT 541 LYNNE ROCKWALL, TX 75032

CURRENT RESIDENT 551 LYNNE ROCKWALL, TX 75032

CURRENT RESIDENT 558 EVA ROCKWALL, TX 75032

GARCIA HUGO IVAN DEL AND JUANA GUZMAN 582 EVA PLACE ROCKWALL, TX 75032 CURRENT RESIDENT 510 BLANCHE ROCKWALL, TX 75032

SANCHEZ GERARDO RAFAEL AND LILIA GALLEGOS 516 CHRIS DR ROCKWALL, TX 75032

> OKC HOLDINGS LLC 519 E 1-30 #602 ROCKWALL, TX 75087

GONZALEZ JOSE & LAUREN 5245 COUNTY ROAD 2515 ROYSE CITY, TX 75189

CARMONA-SANCHEZ CARLOS FRANCISCO 532 BLANCHE DRIVE ROCKWALL, TX 75032

> CURRENT RESIDENT 535 BLANCHE ROCKWALL, TX 75032

ALVARADO HERALD DAVID CORDOVA 544 YVONNE DR ROCKWALL, TX 75032

> CURRENT RESIDENT 552 LYNNE ROCKWALL, TX 75032

> MEDINA CESAR 570 EVA PL ROCKWALL, TX 75032

ALVARES FLORINA GUTIERREZ & ENRIQUE RENE ORTIZ GARCIA 594 EVA PL ROCKWALL, TX 75032 CURRENT RESIDENT 602 EVA ROCKWALL, TX 75032

RODRIGUEZ FLORENCIO GOMEZ 630 EVA ROCKWALL, TX 75032

RANGEL LUIS GERARDO AND MARIA DEL ROCIO ZARATE 907 WILLOW RIDGE ROCKWALL, TX 75032 LAY JAMES CURTIS 6048 W INTERSTATE 30 ROYSE CITY, TX 75189

RAMIREZ ZACARIAS 703 T L TOWNSEND DR ROCKWALL, TX 75087

DELGADO JUAN AND ADELAIDA REYES REYES AND PABLE E STRADA REYES AND JUAN J ESTRADA REYES 558 EVA ROCKWALL, TX 75087 DEJESUS SANTOS 616 EVA PL ROCKWALL, TX 75032

ROBLES DONERY ALEXANDER & MAGDENLENA AVARADO 8306 AMERICAS CUP ROWLETT, TX 75089

> RAOFPUR DAVID & SAADAT CHILDREN'S EDUCATION TRUST PO BOX 2051 DEL MAR, CA 92014

PUBLIC NOTICE 🕰

CITY OF ROCKWALL PLANNING AND ZONING DEPARTMENT PHONE: (972) 771-7745 EMAIL: PLANNING@ROCKWALL.COM

Property Owner and/or Resident of the City of Rockwall:

You are hereby notified that the City of Rockwall Planning and Zoning Commission and City Council will consider the following application:

#### Case No. Z2020-032: SUP for Residential Infill at 481 Blanche Drive

Hold a public hearing to discuss and consider a request by Erick Cruz Mendoza for the approval of a Specific Use Permit (SUP) for Residential Infill in an Established Subdivision for the purpose of constructing a single-family home on a 0.165-acre parcel of land identified as Lot 873-A, Rockwall Lake Estates #2 Addition, City of Rockwall, Rockwall County, Texas, zoned Planned Development District 75 (PD-75) for Single-Family 7 (SF-7) District land uses, addressed as 481 Blanche Drive, and take any action necessary.

For the purpose of considering the effects of such a request, the Planning and Zoning Commission will hold a public hearing on Tuesday, August 11, 2020 at 6:00 PM, and the City Council will hold a public hearing on Monday, August 17, 2020 at 6:00 PM. These hearings will be held in the City Council Chambers at City Hall, 385 S. Goliad Street.

As an interested property owner, you are invited to attend these meetings. If you prefer to express your thoughts in writing please return the form to:

Ryan Miller Rockwall Planning and Zoning Dept. 385 S. Goliad Street Rockwall, TX 75087

You may also email your comments to the Planning Department at planning@rockwall.com. If you choose to email the Planning Department please include your name and address for identification purposes.

Your comments must be received by Monday, August 17, 2020 at 4:00 PM to ensure they are included in the information provided to the City Council.

Sincerely,

Ryan Miller, AICP

Director of Planning & Zoning

MORE INFORMATION ON THIS CASE CAN BE FOUND AT: https://sites.google.com/site/rockwallplanning/development/development-cases

PLEASE RETURN THE BELOW FORM - - - -

#### Case No. Z2020-032: SUP for Residential Infill at 481 Blanche Drive

#### Please place a check mark on the appropriate line below:

□ I am in favor of the request for the reasons listed below.

□ I am opposed to the request for the reasons listed below.

Name:		
Address:		

Tex. Loc. Gov. Code, Sec. 211.006 (d) If a proposed change to a regulation or boundary is protested in accordance with this subsection, the proposed change must receive, in order to take effect, the affirmative vote of at least three fourths of all members of the governing body. The protest must be written and signed by the owners of at least 20 percent of either: (1) the area of the lots or land covered by the proposed change; or (2) the area of the lots or land immediately adjoining the area covered by the proposed change and extending 200 feet from that area.

PLEASE SEE LOCATION MAP OF SUBJECT PROPERTY ON THE BACK OF THIS NOTICE





# PUBLIC NOTICE 🥸

CITY OF ROCKWALL PLANNING AND ZONING DEPARTMENT PHONE: (972) 771-7745 EMAIL: PLANNING@ROCKWALL.COM

Property Owner and/or Resident of the City of Rockwall:

You are hereby notified that the City of Rockwall Planning and Zoning Commission and City Council will consider the following application:

#### Case No. Z2020-032: SUP for Residential Infill at 481 Blanche Drive

Hold a public hearing to discuss and consider a request by Erick Cruz Mendoza for the approval of a Specific Use Permit (SUP) for Residential Infill in an Established Subdivision for the purpose of constructing a single-family home on a 0.165-acre parcel of land identified as Lot 873-A, Rockwall Lake Estates #2 Addition, City of Rockwall, Rockwall County, Texas, zoned Planned Development District 75 (PD-75) for Single-Family 7 (SF-7) District land uses, addressed as 481 Blanche Drive, and take any action necessary.

For the purpose of considering the effects of such a request, the Planning and Zoning Commission will hold a public hearing on Tuesday, August 11, 2020 at 6:00 PM, and the City Council will hold a public hearing on Monday, August 17, 2020 at 6:00 PM. These hearings will be held in the City Council Chambers at City Hall, 385 S. Goliad Street.

As an interested property owner, you are invited to attend these meetings. If you prefer to express your thoughts in writing please return the form to:

**Rvan Miller** Rockwall Planning and Zoning Dept. 385 S. Goliad Street Rockwall, TX 75087

You may also email your comments to the Planning Department at planning@rockwall.com. If you choose to email the Planning Department please include your name and address for identification purposes.

Your comments must be received by Monday, August 17, 2020 at 4:00 PM to ensure they are included in the information provided to the City Council.

Sincerely,

#### Ryan Miller, AICP

Director of Planning & Zoning





MORE INFORMATION ON THIS CASE CAN BE FOUND AT: https://sites.google.com/site/rockwallplanning/development/development-cases

PLEASE RETURN THE BELOW FORM

#### Case No. Z2020-032: SUP for Residential Infill at 481 Blanche Drive

#### Please place a check mark on the appropriate line below:

am in favor of the request for the reasons listed below.

I am opposed to the request for the reasons listed below.

Do unto others as I would wish for myself I think it would be for the betterment of our neighborhood

Name: Connil Powell property owner 532 Eva Place - Rockwall 75032 Address: residing at: 304 Carisse Court Mesquite, TX 75150

Tex. Loc. Gov. Code, Sec. 211.006 (d) If a proposed change to a regulation or boundary is protested in accordance with this subsection, the proposed change must receive, in order to take effect, the affirmative vote of at least three-fourths of all members of the governing body. The protest must be written and signed by the owners of at least 20 percent of either: (1) the area of the lots or land covered by the proposed change; or (2) the area of the lots or land immediately adjoining the area covered by the proposed change and extending 200 feet from that area.

PLEASE SEE LOCATION MAP OF SUBJECT PROPERTY ON THE BACK OF THIS NOTICE

# PUBLIC NOTICE 😂

CITY OF ROCKWALL PLANNING AND ZONING DEPARTMENT PHONE: (972) 771-7745 EMAIL: PLANNING@ROCKWALL.COM

#### Property Owner and/or Resident of the City of Rockwall:

You are hereby notified that the City of Rockwall Planning and Zoning Commission and City Council will consider the following application:

#### Case No. Z2020-032: SUP for Residential Infill at 481 Blanche Drive

Hold a public hearing to discuss and consider a request by Erick Cruz Mendoza for the approval of a Specific Use Permit (SUP) for Residential Infill in an Established Subdivision for the purpose of constructing a single-family home on a 0.165-acre parcel of land identified as Lot 873-A, Rockwall Lake Estates #2 Addition, City of Rockwall, Rockwall County, Texas, zoned Planned Development District 75 (PD-75) for Single-Family 7 (SF-7) District land uses, addressed as 481 Blanche Drive, and take any action necessary.

For the purpose of considering the effects of such a request, the Planning and Zoning Commission will hold a public hearing on Tuesday, August 11, 2020 at 6:00 PM, and the City Council will hold a public hearing on Monday, August 17, 2020 at 6:00 PM. These hearings will be held in the City Council Chambers at City Hall, 385 S. Goliad Street.

As an interested property owner, you are invited to attend these meetings. If you prefer to express your thoughts in writing please return the form to:

**Rvan Miller** Rockwall Planning and Zoning Dept. 385 S. Goliad Street Rockwall, TX 75087

You may also email your comments to the Planning Department at planning@rockwall.com. If you choose to email the Planning Department please include your name and address for identification purposes.

Your comments must be received by Monday, August 17, 2020 at 4:00 PM to ensure they are included in the information provided to the City Council.

Sincerely,

#### Ryan Miller, AICP

Director of Planning & Zoning





MORE INFORMATION ON THIS CASE CAN BE FOUND AT: https://sites.google.com/site/rockwallplanning/development/development-cases

PLEASE RETURN THE BELOW FORM

#### Case No. Z2020-032: SUP for Residential Infill at 481 Blanche Drive

#### Please place a check mark on the appropriate line below:

Tam in favor of the request for the reasons listed below.

I am opposed to the request for the reasons listed below.

this is a single family dwelling even one deserve a Sound home for themself and their family.

Name:

Herman & April Rodriguez 373 Blanche Prive Modewall, TX 15032 Address:

Tex. Loc. Gov. Code, Sec. 211.006 (d) If a proposed change to a regulation or boundary is protested in accordance with this subsection, the proposed change must receive, in order to take effect, the affirmative vote of at least three-fourths of all members of the governing body. The protest must be written and signed by the owners of at least 20 percent of either: (1) the area of the lots or land covered by the proposed change; or (2) the area of the lots or land immediately adjoining the area covered by the proposed change and extending 200 feet from that area.

PLEASE SEE LOCATION MAP OF SUBJECT PROPERTY ON THE BACK OF THIS NOTICE

CITY OF ROCKWALL • PLANNING AND ZONING DEPARTMENT • 385 S. GOLIAD STREET • ROCKWALL, TEXAS 75087 • P: (972) 771-7745 • E: PLANNING@ROCKWALL.COM

# PUBLIC NOTICE

CITY OF ROCKWALL PLANNING AND ZONING DEPARTMENT PHONE: (972) 771-7745 EMAIL: PLANNING@ROCKWALL.COM

Property Owner and/or Resident of the City of Rockwall:

You are hereby notified that the City of Rockwall Planning and Zoning Commission and City Council will consider the following application:

#### Case No. Z2020-032: SUP for Residential Infill at 481 Blanche Drive

Hold a public hearing to discuss and consider a request by Erick Cruz Mendoza for the approval of a <u>Specific Use Permit (SUP)</u> for Residential Infill in an Established Subdivision for the purpose of constructing a single-family home on a 0.165-acre parcel of land identified as Lot 873-A, Rockwall Lake Estates #2 Addition, City of Rockwall, Rockwall County, Texas, zoned Planned Development District 75 (PD-75) for Single-Family 7 (SF-7) District land uses, addressed as 481 Blanche Drive, and take any action necessary.

For the purpose of considering the effects of such a request, the Planning and Zoning Commission will hold a public hearing on <u>Tuesday, August 11,</u> <u>2020 at 6:00 PM</u>, and the City Council will hold a public hearing on <u>Monday, August 17, 2020 at 6:00 PM</u>. These hearings will be held in the City Council Chambers at City Hall, 385 S. Goliad Street.

As an interested property owner, you are invited to attend these meetings. If you prefer to express your thoughts in writing please return the form to:

Ryan Miller Rockwall Planning and Zoning Dept. 385 S. Goliad Street Rockwall, TX 75087

You may also email your comments to the Planning Department at planning@rockwall.com. If you choose to email the Planning Department please include your name and address for identification purposes.

Your comments must be received by <u>Monday, August 17, 2020 at 4:00 PM</u> to ensure they are included in the information provided to the City Council.

Sincerely,

#### Ryan Miller, AICP

Director of Planning & Zoning

MORE INFORMATION ON THIS CASE CAN BE FOUND AT: https://sites.google.com/site/rockwallplanning/development/development-cases

- - PLEASE RETURN THE BELOW FORM

#### Case No. Z2020-032: SUP for Residential Infill at 481 Blanche Drive

#### Please place a check mark on the appropriate line below:

I am in favor of the request for the reasons listed below.

I am opposed to the request for the reasons listed below.

Because. I like the idea of a new building near my property. This will increase the area value.

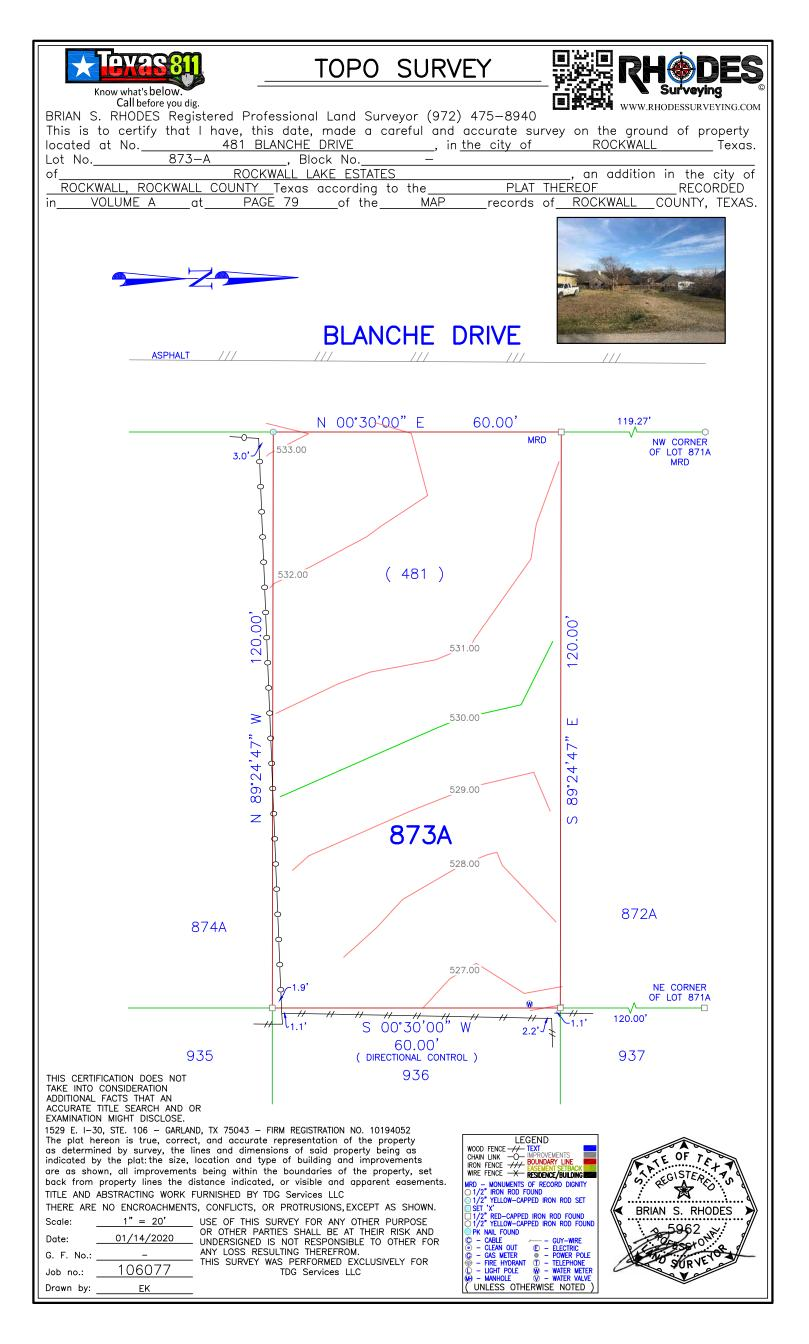
Name: Address:

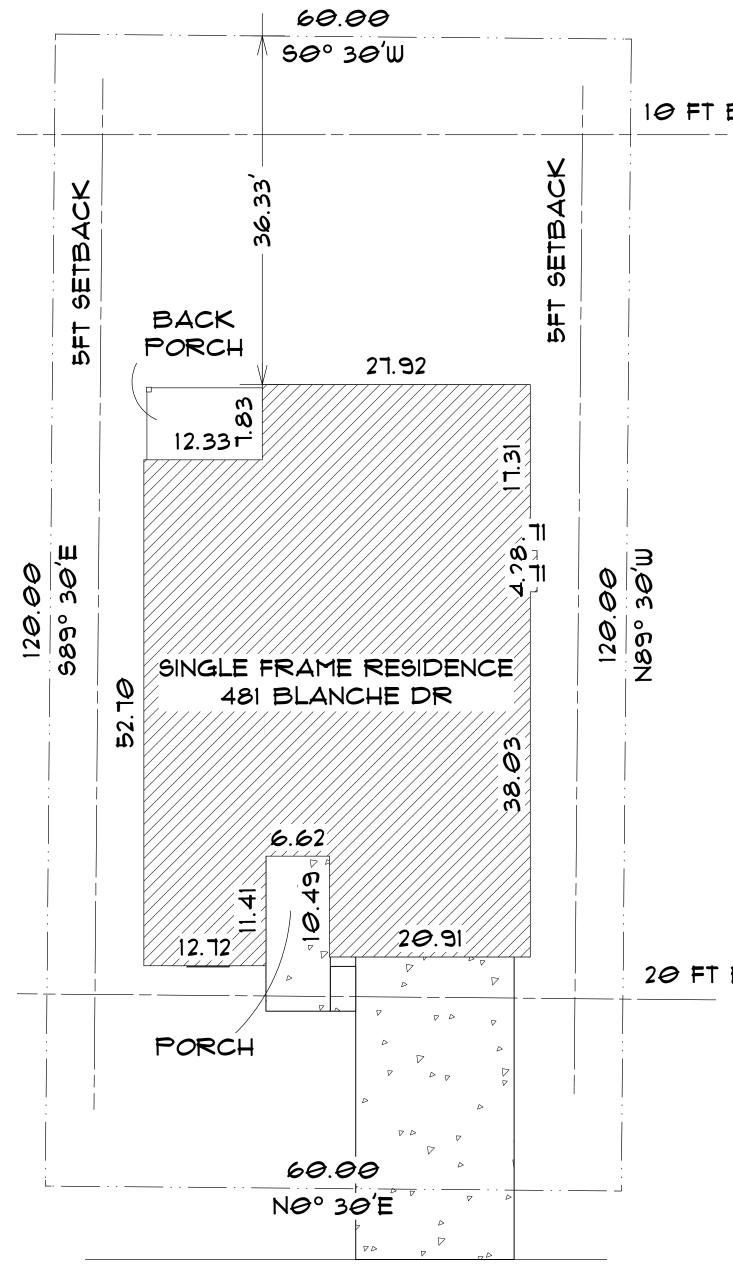
Maricela Mendiola Orellana. 220 Crawford Ln, Royse City

Tex. Loc. Gov. Code, Sec. 211.006 (d) If a proposed change to a regulation or boundary is protested in accordance with this subsection, the proposed change must receive, in order to take effect, the affirmative vote of at least three-fourths of all members of the governing body. The protest must be written and signed by the owners of at least 20 percent of either: (1) the area of the lots or land covered by the proposed change; or (2) the area of the lots or land immediately adjoining the area covered by the proposed change; or (2) the area of the lots or land immediately adjoining the area covered by the proposed change; or (2) the area of the lots or land immediately adjoining the area covered by the proposed change and extending 200 feet from that area.

PLEASE SEE LOCATION MAP OF SUBJECT PROPERTY ON THE BACK OF THIS NOTICE







BLANCHE DR

## SITE PLAN LEGEND

- - - PROPERTY BOUNDARY

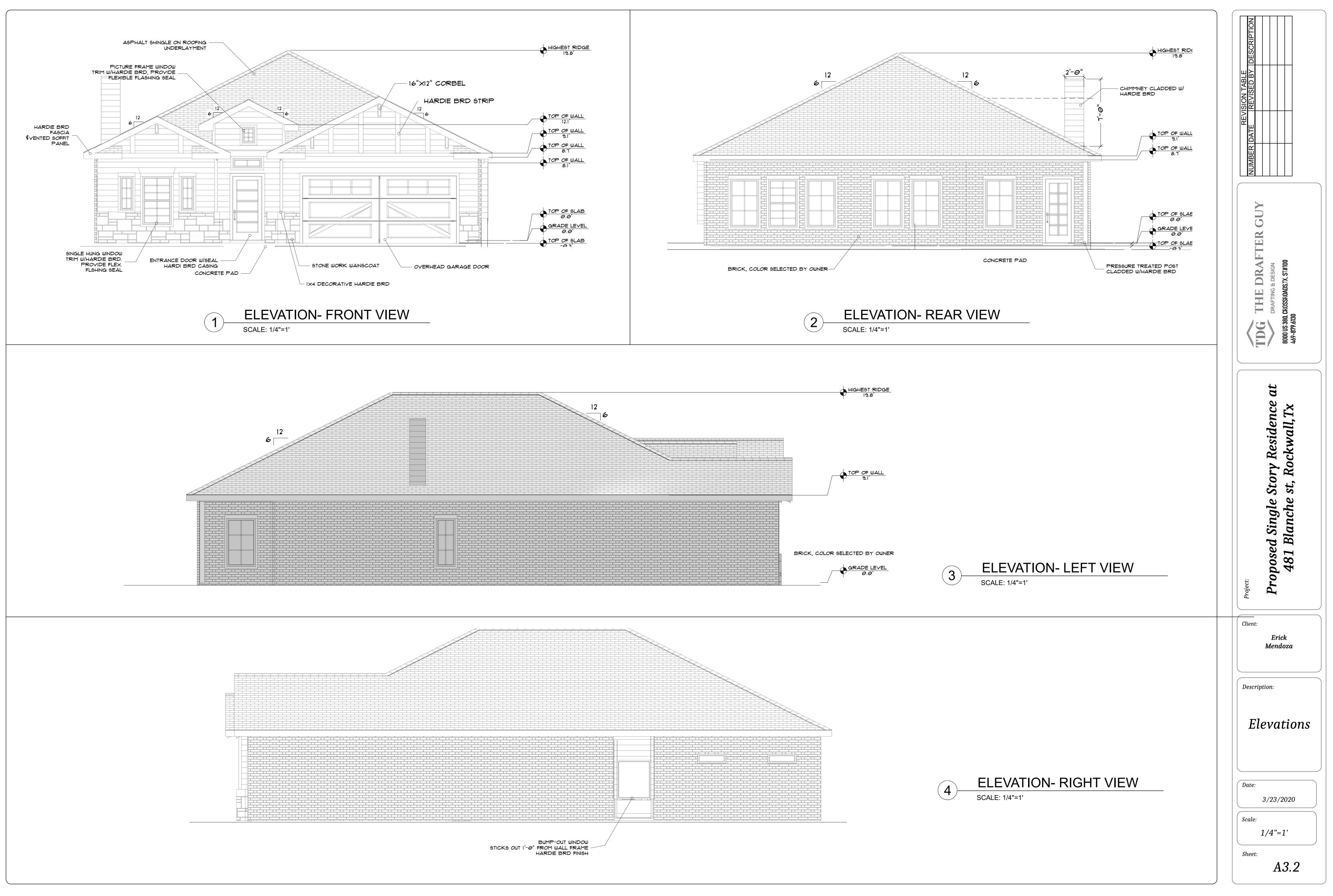
I OFT BUILDING SETBACK

## 20 FT BUILDING SETBACK

o' 20' 40' 60'

REVISION TABLE NUMBER DATE REVISED BY DESCRIPTION	
THE DRAFTER GIV	DRAFTING & DESIGN 8000 US 380, CROSSR0ADS,TX, ST#100 469-879.6130
Project:	Proposed Single Story Residence at 481 Blanche st, Rockwall,Tx
Client:	Erick Mendoza
Date: Scale: Sheet:	3/23/2020 1/4"=1' A2.1





#### DOOR AND WINDOW NOTES:

-EVERY BEDROOM SHALL BE PROVIDED WITH AN EGRESS WINDOW WITH FINISH SILL HEIGHT NOT GREATER THAN 44" ABOVE THE FINISH FLOOR HEIGHT AND SHALL HAVE A MINIMUM OPENABLE AREA OF 5.7 SQ. FT.

-EGRESS WINDOWS SHALL NOT HAVE AN OPENABLE AREA LESS THAN 20" WIDE OR 24" HIGH.

-ALL WALK-THRU DOORS SHALL BE SOLID CORE INTERIOR DOORS SHALL BE PAINTED. -ENTRY DOOR TO BE DEFINED BY HOME OWNER PRIOR ORDERING DOORS.

BETWEEN GARAGE AND LIVING AREA SHALL BE 1-3/4" TIGHT FITTING SOLID CORE DOORS WITH A RATING OF 60 MINUTES. DOOR SHALL BE SELF CLOSING EXTERIOR EXIT DOORS WILL BE 36" MIN.

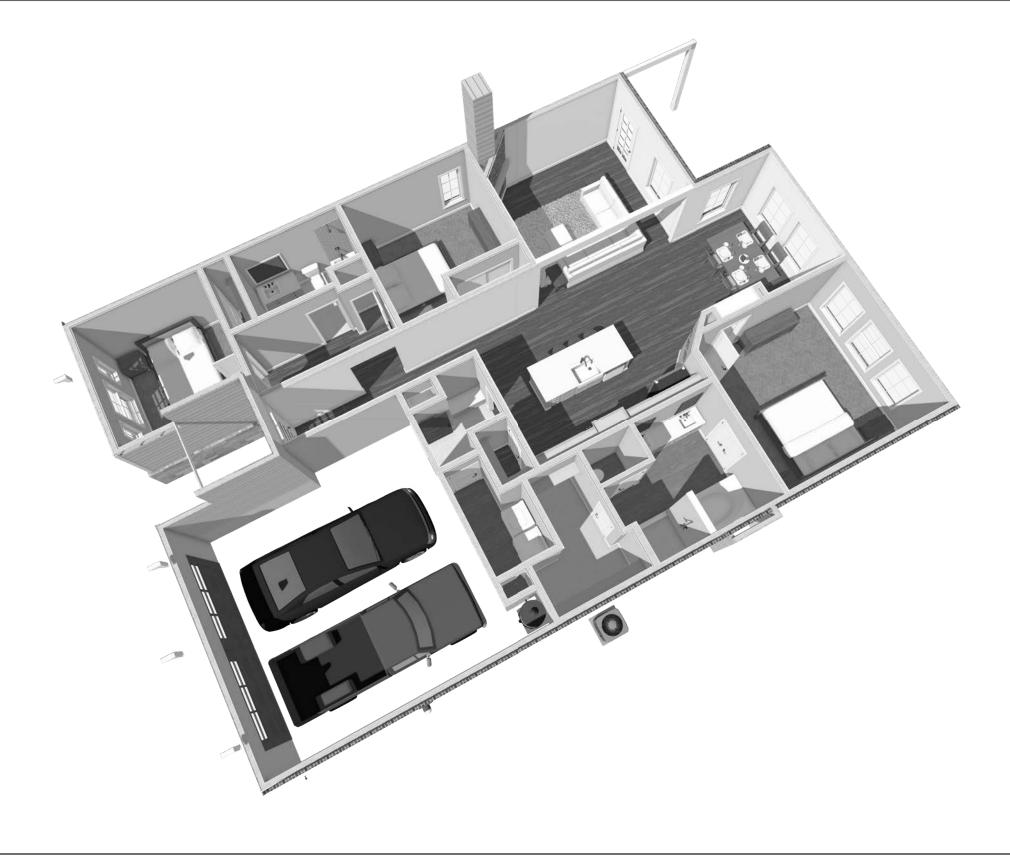
NET CLEAR DOORWAY SHALL BE 32" MIN. DOOR SHALL BE OPENABLE FROM INSIDE WITHOUT THE USE OF A KEY OR ANY SPECIAL KNOWLEDGE OR EFFORT.

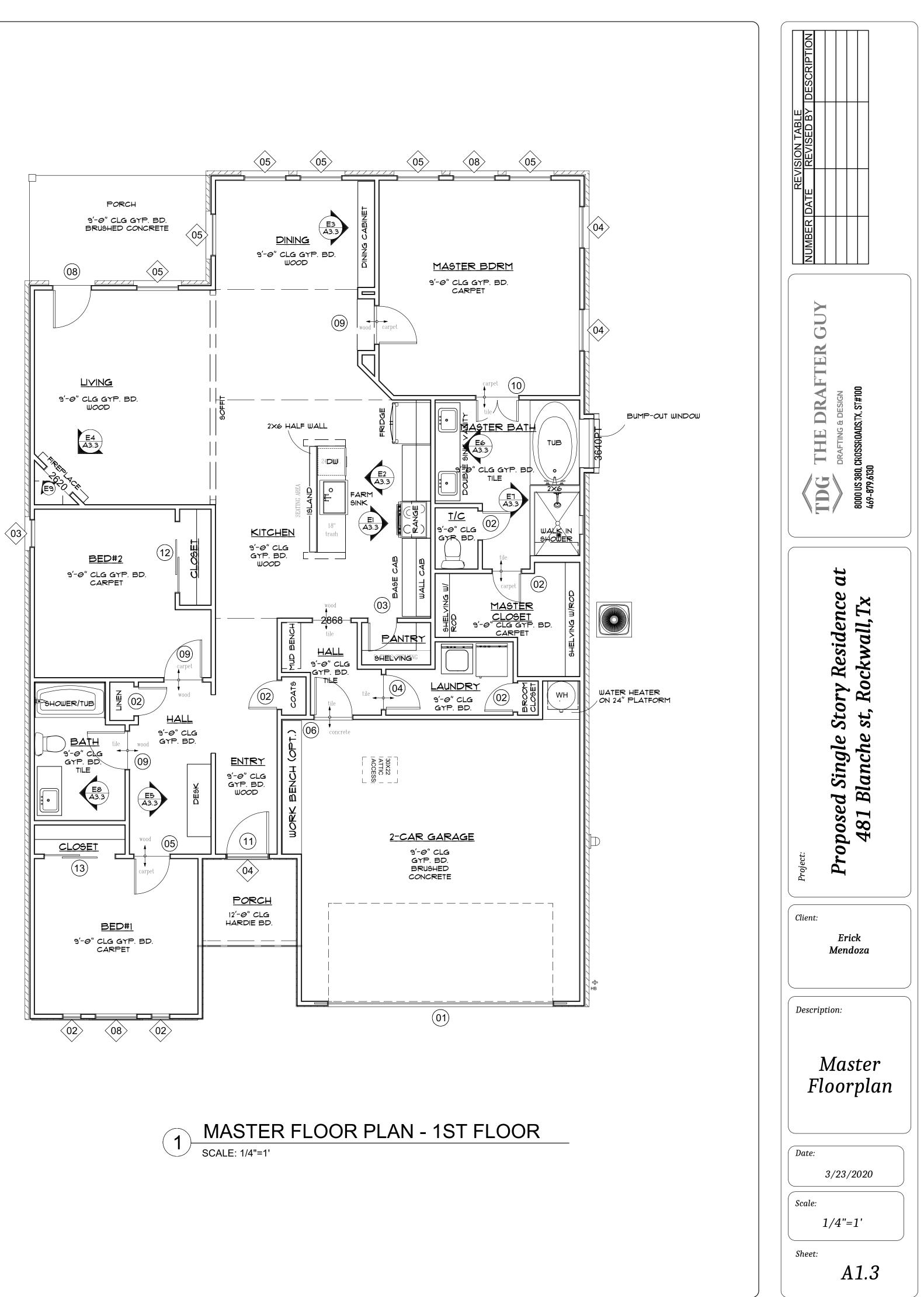
GLAZING IN DOORS SHALL BE DUAL PANE SAFETY GLASS WITH MIN. U-VALUE OF 0.60

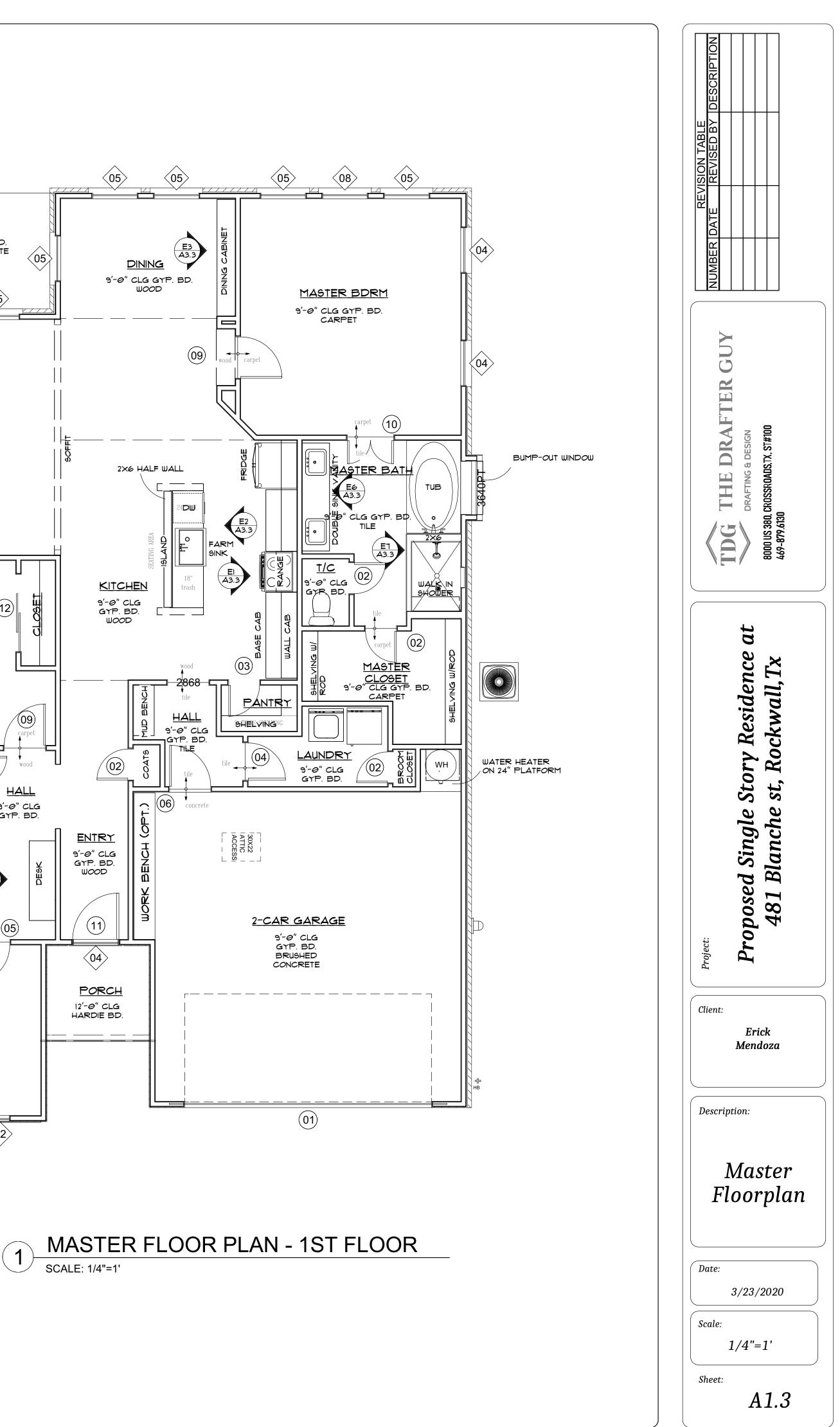
	WINDOW SCHEDULE										
NUMBER	LABEL	QTY	FLOOR	SIZE	WIDTH	HEIGHT	R/O	EGRESS	DESCRIPTION	HEADER	COMMENTS
01	1418FX	1	2	1418FX	16 "	20 "	IT″×21″		FIXED GLASS	2×6×20" (2)	
<b>0</b> 2	1436FX	2	1	1436FX	16 "	42 ″	17 <sup>″</sup> ×43″		FIXED GLASS	2×6×20" (2)	
<b>0</b> 3	2050FX	1	1	2050FX	24 ″	60 "	25″X61″	YES	FIXED GLASS	2×6×28″ (2)	
<i>0</i> 4	3010FX	3	1	3010FX	36 "	12 ″	37″×13″		FIXED GLASS	2×6×40" (2)	
<i>0</i> 5	3050FX	6	1	3050FX	36 "	60 "	37″X61″		FIXED GLASS	2×6×4Ø" (2)	
<b>0</b> 8	3050SH	2	1	3050SH	36 "	60 "	37″X61″	YES	SINGLE HUNG	2×6×4Ø" (2)	
<i>0</i> 9	3640FX	1	1	3640FX	41 1/2 "	48 ″	42 1/2"×49"		FIXED GLASS	2×6×45 1/2" (2)	

	DOOR SCHEDULE									
NUMBER	LABEL	QTY	SIZE	WIDTH	HEIGHT	R/O	DESCRIPTION	HEADER	THICKNESS	COMMENTS
01	16070	1	16070	192 "	84 "	194"X87"	GARAGE-GARAGE DOOR CHD11	2X12X200" (2)	1 3/4"	
02	2068	5	2068 L IN	24 "	80 "	26"X82 1/2"	HINGED-DOOR P03	2X6X29" (2)	1 3/8"	
03	2068	1	2068 R IN	24 "	80 "	26"X82 1/2"	HINGED-DOOR P03	2X6X29" (2)	1 3/8"	
04	2568	1	2568 R IN	29 "	80 "	31"X82 1/2"	HINGED-DOOR P03	2X6X34" (2)	1 3/4"	
05	2668	1	2668 R IN	30 "	80 "	32"X82 1/2"	HINGED-DOOR P03	2X6X35" (2)	1 3/8"	
06	2868	1	2868 L EX	32 "	80 "	34"X83"	EXT. HINGED-DOOR P03	2X6X37" (2)	1 3/8"	
08	2868	1	2868 R EX	32 "	80 "	34"X83"	EXT. HINGED-DOOR F05	2X6X37" (2)	1 3/4"	
09	2868	3	2868 R IN	32 "	80 "	34"X82 1/2"	HINGED-DOOR P03	2X6X37" (2)	1 3/8"	
10	3068	1	3068 L/R IN	36 "	80 "	38"X82 1/2"	DOUBLE HINGED-DOOR P03	2X6X41" (2)	1 3/8"	
11	3068	1	3068 R EX	36 "	80 "	38"X83"	EXT. HINGED-DOOR F04	2X6X41" (2)	1 3/4"	
12	5068	1	5068 L IN	60 "	80 "	62"X82 1/2"	SLIDER-DOOR P03	2X8X65" (2)	1 3/8"	
13	5068	1	5068 R IN	60 "	80 "	62"X82 1/2"	SLIDER-DOOR P03	2X8X65" (2)	1 3/8"	

BRICK CALCULATIONS	FRONT	LEFT	RIGHT	REAR	t <i>o</i> t4	4L
TOTAL WALL (S.F.)	315.8	493.7	486.7	210.9	1,507.1	S.F.
TOTAL MASONRY	58.Ø	493.7	486.7	210.9	1,249.3	S.F.
TOTAL SIDING	257.8	0	0	0	257.8	S.F.
BRICK %	18.4%	100.00%	100.00%	100.00%		
TOTAL MASONRY (% HOUSE)	82.9%					







Adjacent Housing Attributes

Address	Housing Type	Year Built	House SF	Accessory Building SF	Exterior Materials
452 Blanche Drive	Single Family Home	1983	1,440	250	Wood Siding
455 Blanche Drive	Single Family Home	N/A	900	356	Wood Siding
464 Blanche Drive	Manufactured Home	1985	980	120	Composite Siding
473 Blanche Drive	Manufactured Home	1975	1,354	120	Composite Siding
476 Blanche Drive	Manufactured Home	1984	672	736	Composite Siding
481 Blanche Drive	Vacant		Subject Pro	operty	N/A
497 Blanche Drive	Manufactured Home	1975	1,344	168	Composite Siding
507 Blanche Drive	Manufactured Home	1985	1,456	120	Composite Siding
510 Blanche Drive	Manufactured Home	1980	1,352	592	Composite Siding
519 Blanche Drive	Manufactured Home	1983	1,064	612	Composite Siding
532 Blanche Drive	Manufactured Home	2007	1,808	140	Vinyl Siding
535 Blanche Drive	Manufactured Home	N/A	N/A	N/A	Composite Siding
	Averages:	1984	1,237	321	



452 Blanche Drive



455 Blanche Drive



473 Blanche Drive



476 & 464 Blanche Drive



481 Blanche Drive



507 & 497 Blanche Drive



510 Blanche Drive



519 Blanche Drive



532 Blanche Drive



452 Blanche Drive

#### **CITY OF ROCKWALL**

#### ORDINANCE NO. 20-XX

#### SPECIFIC USE PERMIT NO. <u>S-2XX</u>

AN ORDINANCE OF THE CITY COUNCIL OF THE CITY OF ROCKWALL, TEXAS, AMENDING THE UNIFIED DEVELOPMENT CODE (UDC) [ORDINANCE NO. 20-02] OF THE CITY OF ROCKWALL AND PLANNED DEVELOPMENT DISTRICT 75 (PD-75) [ORDINANCE NO. 16-01], ROCKWALL COUNTY, TEXAS, AS PREVIOUSLY AMENDED, SO AS TO **GRANT A SPECIFIC USE PERMIT (SUP) FOR RESIDENTIAL** INFILL IN AN ESTABLISHED SUBDIVISION TO ALLOW THE **CONSTRUCTION OF A SINGLE-FAMILY HOME ON A 0.165-**ACRE PARCEL OF LAND, IDENTIFIED AS LOT 873-A, ROCKWALL LAKE ESTATES #2 ADDITION, CITY OF ROCKWALL, ROCKWALL COUNTY, TEXAS; AND MORE SPECIFICALLY DESCRIBED AND DEPICTED IN EXHIBIT 'A' OF THIS ORDINANCE; PROVIDING FOR SPECIAL CONDITIONS; PROVIDING FOR A PENALTY OF FINE NOT TO EXCEED THE SUM OF TWO THOUSAND DOLLARS (\$2,000.00) FOR EACH OFFENSE; PROVIDING FOR A SEVERABILITY CLAUSE: PROVIDING FOR Α REPEALER CLAUSE: **PROVIDING FOR AN EFFECTIVE DATE.** 

**WHEREAS**, the City has received a request from Erick Cruz Mendoza for the approval of a Specific Use Permit (SUP) for *Residential Infill in an Established Subdivision* to allow the construction of a single-family home on a 0.165-acre parcel of land being described as Lot 873-A, Rockwall Lake Estates #2 Addition, City of Rockwall, Rockwall County, Texas, zoned Planned Development District 75 (PD-75) for Single-Family 7 (SF-7) District land uses, addressed as 481 Blanche Drive, and being more specifically described and depicted in *Exhibit* 'A' of this ordinance, which herein after shall be referred to as the *Subject Property* and incorporated by reference herein; and

**WHEREAS**, the Planning and Zoning Commission of the City of Rockwall and the governing body of the City of Rockwall, in compliance with the laws of the State of Texas and the ordinances of the City of Rockwall, have given the requisite notices by publication and otherwise, and have held public hearings and afforded a full and fair hearing to all property owners generally, and to all persons interested in and situated in the affected area and in the vicinity thereof, the governing body in the exercise of its legislative discretion has concluded that the Unified Development Code (UDC) [*Ordinance No. 20-02*] and Planned Development District 75 (PD-75) [*Ordinance No. 16-01*] of the City of Rockwall should be amended as follows:

NOW, THEREFORE, BE IT ORDAINED by the City Council of the City of Rockwall, Texas;

**SECTION 1.** That the Unified Development Code (UDC) [Ordinance No. 20-02] and Planned Development District 75 (PD-75) [Ordinance No. 16-01] of the City of Rockwall, as heretofore amended, be and the same is hereby amended so as to grant a Specific Use Permit (SUP) for Residential Infill in an Established Subdivision to allow the construction of a single-family home in an established subdivision in accordance with Article 04, Permissible Uses, the Unified Development Code (UDC) [Ordinance No. 20-02] on the Subject Property; and,

**SECTION 2.** That the Specific Use Permit (SUP) shall be subject to the requirements set forth in Subsection 03.01, *General Residential District Standards*, and Subsection 03.07, *Single-Family* 7 (*SF-7*) *District*, of Article 05, *District Development Standards*, of the Unified Development Code (UDC) [*Ordinance No. 20-02*] and to the requirements set forth in Planned Development District 75 (PD-75) [*Ordinance No. 16-01*] -- *as heretofore amended and may be amended in the futu*re - and with the following conditions:

### 2.1 OPERATIONAL CONDITIONS

The following conditions pertain to the construction of a single-family home on the *Subject Property* and conformance to these operational conditions are required:

- 1) The development of the *Subject Property* shall generally conform to the <u>Residential Plot Plan</u> as depicted in *Exhibit 'B'* of this ordinance.
- 2) The construction of a single-family home on the *Subject Property* shall generally conform to the *Building Elevations* depicted in *Exhibit 'C'* of this ordinance.
- 3) Once construction of the single-family home has been completed, inspected, and accepted by the City of Rockwall, this Specific Use Permit (SUP) shall expire, and no further action by the property owner shall be required.

### 2.2 COMPLIANCE

Approval of this ordinance in accordance with Subsection 02.02, *Specific Use Permits (SUP)* of Article 11, *Development Applications and Review Procedures*, of the Unified Development Code (UDC) will require the *Subject Property* to comply with the following:

 Upon obtaining a *Building Permit*, should the contractor operating under the guidelines of this ordinance fail to meet the minimum operational requirements set forth herein and outlined in the Unified Development Code (UDC), the City may (*after proper notice*) initiate proceedings to revoke the Specific Use Permit (SUP) in accordance with Subsection 02.02(F), *Revocation*, of Article 11, *Development Applications and Revision Procedures*, of the Unified Development Code (UDC) [Ordinance No. 20-02].

**SECTION 3.** That the official zoning map of the City be corrected to reflect the changes in zoning described herein.

**SECTION 4.** That all ordinances of the City of Rockwall in conflict with the provisions of this ordinance be, and the same are hereby repealed to the extent of that conflict.

**SECTION 5.** Any person, firm, or corporation violating any of the provisions of this ordinance shall be deemed guilty of a misdemeanor and upon conviction shall be punished by a penalty of fine not to exceed the sum of *TWO THOUSAND DOLLARS (\$2,000.00)* for each offence and each and every day such offense shall continue shall be deemed to constitute a separate offense.

**SECTION 6.** If any section or provision of this ordinance or the application of that section or provision to any person, firm, corporation, situation or circumstance is for any reason judged invalid, the adjudication shall not affect any other section or provision of this ordinance or the application of any other section or provision to any other person, firm, corporation, situation or circumstance, and the City Council declares that it would have adopted the valid portions and applications of the ordinance without the invalid parts and to this end the provisions of this ordinance shall remain in full

force and effect.

**SECTION 7.** That this ordinance shall take effect immediately from and after its passage.

PASSED AND APPROVED BY THE CITY COUNCIL OF THE CITY OF ROCKWALL, TEXAS, THIS THE  $8^{TH}$  DAY OF SEPTEMBER, 2020.

	Jim Pruitt, <i>Mayor</i>
ATTEST:	
Kristy Cole, City Secretary	
APPROVED AS TO FORM:	
Frank J. Garza, City Attorney	
1 <sup>st</sup> Reading: <u>August 17, 2020</u>	
2 <sup>nd</sup> Reading: <u>September 8, 2020</u>	

Z2020-032: SUP for 481 Blanche Drive Ordinance No. 20-XX; SUP # S-2XX

### **Exhibit 'A'** Location Map and Survey

<u>Address:</u> 481 Blanche Drive <u>Legal Description:</u> Lot 873-A, Rockwall Lake Estates #2 Addition



### **Exhibit 'A'** Location Map and Survey




Exhibit 'B': Residential Plot Plan

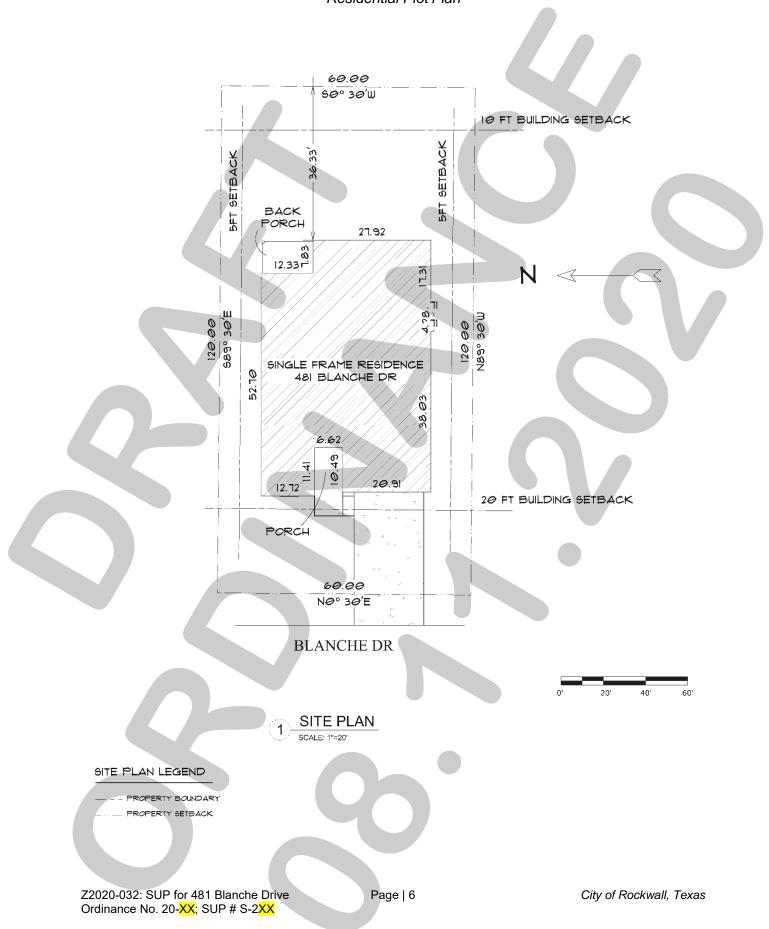



Exhibit 'C': Building Elevations





### CITY OF ROCKWALL

PLANNING AND ZONING COMMISSION CASE MEMO

PLANNING AND ZONING DEPARTMENT 385 S. GOLIAD STREET • ROCKWALL, TX 75087 PHONE: (972) 771-7745 • EMAIL: PLANNING@ROCKWALL.COM

TO:	Planning and Zoning Commission
DATE:	August 11, 2020
APPLICANT:	DR Horton - Texas; DMDS Land Company, LLC
CASE NUMBER:	P2020-029.; Preliminary Plat for Riverrock Trails, Phase 1A Addition - ETJ

### SUMMARY

Discuss and consider a request by DR Horton – Texas, LTD on behalf of DMDS Land Company, LLC for the approval of a <u>Preliminary Plat</u> for RiverRock Trails, Phase 1A Addition being a 35.28-acre portion of a larger 1,225.721-acre tract of land identified as Tract 11 of the F. Baugess Survey, Abstract No. 7, Rockwall County, Texas, situated within the City of Rockwall's Extraterritorial Jurisdiction (ETJ), generally north of the intersection of FM-548 and High Plains Trail, and take any action necessary.

### PLAT INFORMATION

- ☑ The applicant is requesting the approval of a preliminary plat for the first phase of a single-family residential subdivision (*i.e. RiverRock Trails*), which will be set on a 1,225.721-acre tract of land situated within the City of Rockwall's Extraterritorial Jurisdiction (ETJ). According to the preliminary plat, the first phase will consist of 176 single-family residential lots on 35.28-acres.
- ☑ The preliminary plat is required to meet all of the requirements of the *Interim Interlocal Cooperation Agreement Between Rockwall County and the City of Rockwall*, the City of Rockwall's *Standards of Design and Construction Manual*, and Chapter 38, *Subdivisions*, of the Municipal Code of Ordinances.
- ☑ In addition to the preliminary plat, the applicant has submitted preliminary drainage and utility plans indicating how the development will be served. According to Section 38-5(d)(1), Policy, of Chapter 38, Subdivisions, of the Municipal Code of Ordinances, "(I)and proposed for development in the city and in the city's extraterritorial jurisdiction must be served adequately by essential public facilities and services, including water facilities, wastewater facilities, roadway and pedestrian facilities, drainage facilities and park facilities .... Land shall not be approved for platting or development unless and until adequate public facilities necessary to serve the development exist or provision has been made for the facilities whether the facilities are to be located within the property being developed or offsite." The applicant's submission appears to be sufficient for all public facilities with the exception of water. Based on this deficiency staff requested that the applicant provide a letter from the Blackland Water Supply Corporation (WSC) proving that the service provider could provide this phase of the development with sufficient water facilities. The letter submitted by the applicant from Melissa Rich of the Blackland WSC indicates that "Blackland WSC is the CCN holder for water service for the subject property ... Blackland WSC is able to serve your development [RiverRock Trials] subject to some system improvements recommended by our engineer." With this being said, Blackland WSC is not a direct customer of the North Texas Municipal Water District (NTMWD) and currently receives its water through a contract with the City of Rockwall. This contract only allows Blackland WSC to receive water from the City of Rockwall and the NTMWD. It also only allots the Blackland WSC a certain number of connections to their water system (*i.e. 1,495 connections*), which they currently exceed this allotment by 75 connections. Blackland WSC and the City of Rockwall have been in talks to negotiate a new contract; however, this contract has not been finalized and there are still several outstanding issues that need to be discussed between the two (2) organizations. This means that since Blackland WSC exceeds their current allotment of connections, they do not have the capacity to serve this development with water, and with the contract to increase the number of connections not being finalized do not have the ability to provide the facilities requested by the applicant. As a result, staff is required to recommend that the Planning and Zoning Commission and City Council deny this request based on insufficient essential public facilities. Staff is recommending that this request be *denied without prejudice* to allow the

applicant the ability to resubmit once the Blackland WSC has either worked out the a contract with the City of Rockwall to receive the required capacity, or finds a way to become a direct customer of the NTMWD.

- ☑ The purpose of the *preliminary plat* is to provide sufficient information to evaluate and review the general design of the development ensuring compliance with Chapter 38, *Subdivisions*, of the City's Municipal Code of Ordinances, the City's *Standards of Design and Construction Manual*, and *Exhibit 'A'*, *Subdivision Regulations for Review of Plats in the Extraterritorial Jurisdiction (ETJ) of the City of Rockwall*, of the *Interim Interlocal Agreement* between *Rockwall County and the City of Rockwall*. The proposed preliminary plat <u>does not</u> meet the intent and stated purpose for the proposed preliminary plat to be approved.
- ☑ The surveyor has completed the majority of the technical revisions requested by staff; however, this preliminary plat as submitted to staff does not conform to the requirements for plats as stipulated by the Chapter 38, *Subdivisions*, of the Municipal Code of Ordinances and *Exhibit 'A'* of the *Interim Interlocal Cooperation Agreement between Rockwall County and the City of Rockwall*, and is recommended for denial.
- ☑ Denial of this plat by the City Council should indicate a <u>denial without prejudice</u> to allow the applicant the ability to resubmit the plat in conformance to the technical requirements stipulated by the *Interim Interlocal Cooperation Agreement* between Rockwall County and the City of Rockwall

### **CONDITIONS OF APPROVAL**

Staff is recommending that the Planning and Zoning Commission recommend to the City Council that this preliminary plat be denied without prejudice; however, if the Planning and Zoning Commission chooses to recommend approval of a preliminary plat for the *RiverRock Trails, Phase 1A Addition*, staff would propose the following conditions to be met for the approval of the preliminary plat:

- (1) All technical comments from City Staff (*i.e. Engineering, Planning and Fire Department*) and Rockwall County shall be addressed prior to submittal of civil engineering plans.
- (2) The applicant provide additional information from the Blackland WSC stating exactly where the water supply corporation will gain the capacity to serve the development.
- (3) Any construction resulting from the approval of this plat shall conform to the requirements set forth by the Unified Development Code (UDC), the International Building Code (IBC), the Rockwall Municipal Code of Ordinances, city adopted engineering and fire codes and with all other applicable regulatory requirements administered and/or enforced by the state and federal government.

					FUSE ONLY	ACT NO. 01	570 A	10
G	DEVELOPMENT APPLICATION City of Rockwall Planning and Zoning Department 385 S. Goliad Street Rockwall, Texas 75087			PLANNING & ZONING CASE NO. P2020 -029 <u>NOTE:</u> THE APPLICATION IS NOT CONSIDERED ACCEPTED BY THE CITY UNTIL THE PLANNING DIRECTOR AND CITY ENGINEER HAVE SIGNED BELOW.				ED BY THE
				DIRECTOR OF PLANNING:				
					NGINEER:	1.98580		
			L					
Please check the app	propriate box below to indica	ate the type of develo	·			05-22) [SELEC	T ONLY ON	E BOXJ:
<ul> <li>[✓] Preliminary Plat</li> <li>[] Final Plat (\$300.00</li> <li>[] Replat (\$300.00</li> <li>[] Amending or M</li> <li>[] Plat Reinstatem</li> <li>Site Plan Application</li> <li>[] Site Plan (\$250.</li> </ul>	$(00.00 + $15.00 \text{ Acre})^{1}$ $(($200.00 + $15.00 \text{ Acre})^{1}$ $(.00 + $20.00 \text{ Acre})^{1}$ $(.00 + $20.00 \text{ Acre})^{1}$ $(.00 + $20.00 \text{ Acre})^{1}$ (.00 + \$150.00) (.00 + \$150	an (\$100.00)	[ ] Zoni [ ] Spec [ ] PD C Other A [ ] Tree [x] Varia Notes: <sup>1</sup> : In dete	ng Cha cific Us Develo pplica Remo ance Re ance Re ance am	ation Fees: ange (\$200.00 + \$ e Permit (\$200.0 pment Plans (\$20 tion Fees: aval (\$75.00) equest (\$100.00) g the fee, please us aount. For reques	00 + \$15.00 Ac 00.00 + \$15.00 se the exact acre	Acre) <sup>1</sup>	
PROPERTY INFO	RMATION [PLEASE PRINT]				1999-1997 - 1999 - 1998 - 1998 - 1998 - 1998 - 1998 - 1998 - 1998 - 1998 - 1998 - 1998 - 1998 - 1998 - 1998 - 1 1999 - 1999 - 1999 - 1999 - 1999 - 1999 - 1999 - 1999 - 1999 - 1999 - 1999 - 1999 - 1999 - 1999 - 1999 - 1999 -			
Address	N/A							
Subdivision	RiverRock Trails (Phase	1A)			Lot	N/A	Block	N/A
General Location	West Connection to FM54	48/ South of Poetry	Road					
ZONING, SITE PL	AN AND PLATTING INF	ORMATION [PLEAS	E PRINT]					
Current Zoning	N/A		Curren	t Use	N/A			
Proposed Zoning	N/A		Propose	d Use	Single Famil	y/Residentia	al	
Acreage	35.28	Lots [Current]	C	)	Lots	[Proposed]	1	76
	i <b>ts:</b> By checking the box at the lo ocal Government Code.	eft you agree to waive	the statutory	time l	imit for plat app	roval in accora	ance with Se	ection
OWNER/APPLIC	ANT/AGENT INFORMAT	FION [PLEASE PRINT/CI	HECK THE PRIM	MARY C	ONTACT/ORIGINA	L SIGNATURES	ARE REQUIRED	<b>D</b> ]
[]Owner [	OMDS Land Company LLC	C	[ ] Appl	icant	DR Horton - 7	Fexas, LTD		
Contact Person	Ryan Horton		Contact Pe	erson	David Booth			
Address 1	1501 Alta Drive		Ado	dress	4306 Miller Ro	ad		
City, State & Zip	Fort Worth, TX 76107		City, State a	& Zip	Rowlett, TX 75	5088		
Phone 8	3179882050		PI	hone	2146074244			
E-Mail r	yanhorton@gmail.com		E	Mail	dbooth@drho	rton.com		
information on this appli- "I hereby certify that I are the application fee of \$, 20 <u></u> . By signing the the public. The City is a	CATION [REQUIRED] ned authority, on this day personall cation to be true and certified the f in the owner, or duly authorized ag number of duly authorized ag number of duly authorized ag number of duly authorized ag his application I agree that the City iso authorized and permitted to re- to a request for public information	ollowing: ent of the owner, for the t of this application, has b of Rockwall (i.e. "City") is eproduce any copyrighted	een paid to th authorized an	e City o d perm	f Rockwall on this t itted to provi <mark>sie inf</mark>	tion submitted h the <u>1</u> day <del>ormation conta</del> <b>SPEP t</b> his applic	erein is true a of Luly nea within this	nd correct; and s application to regoroduction is
Given under my hand and	d seal of office on this the $\leq$	t day of fully	, 20	0		V Val	Commission Ex February 7, 202	Construction of the second sec
Owner	r's/Applicant's Signature	DC Brott	DR Horton	-Texa	s W			K
		9	lian					



### **CHECKLIST FOR PLAT SUBMITTALS**

City of Rockwall

Planning and Zoning Department 385 S. Goliad Street Ro T

C	KW	all,	, 1	exas	57	50	)87	

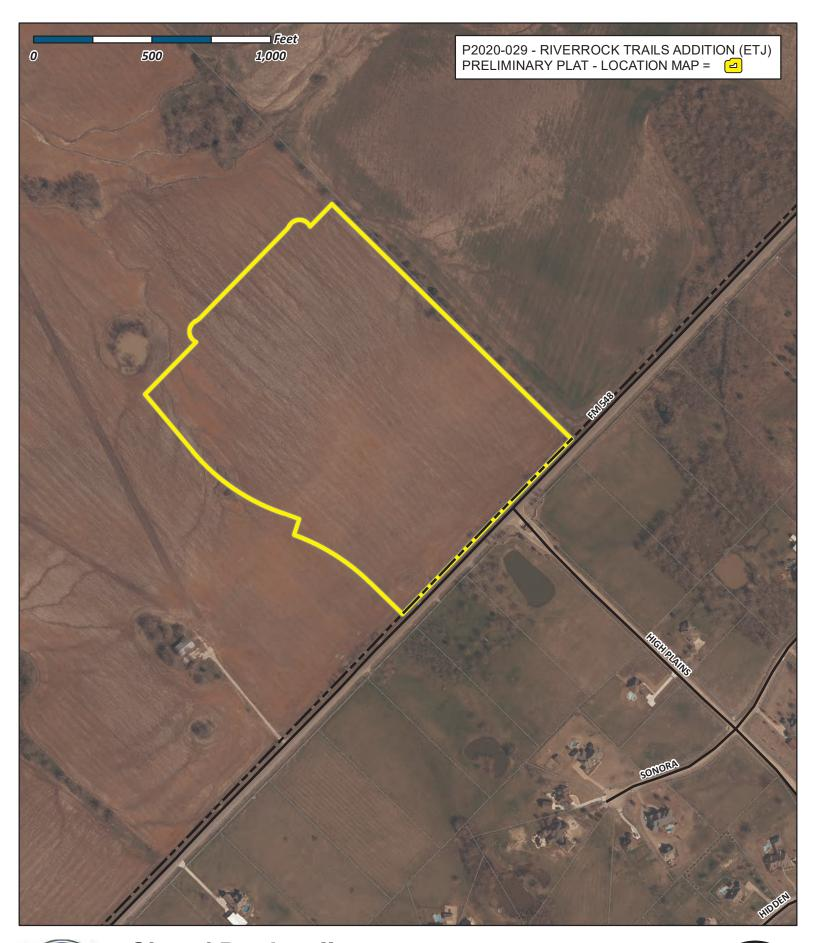
Case Type:		Case Number
Minor/Amending Plat Final Plat	Replat	Reviewed By:
Master Plat	Vacation Plat	<b>Review Date:</b>

NOTES: The requirements listed below are based on the case type, which is indicated in the '[]' below the requirement description. On the checklist below a Replat, Minor Subdivision Plat, and Vacation Plat would be required to meet all the same requirements as a Final Plat.

Requirements	✓= OK	N/A	Comments
Case Number [Final Plat, Preliminary Plat & Master Plat]	U		The case number will be provided by staff and placed in the lower right- hand corner of all new submittals.
Items Necessary for Plat Review: ✓ Plat ✓ Treescape Plan ✓ Landscape Plan ✓ Plat Reinstatement Request Submittal Requirements			[Final Plat, Preliminary Plat & Master Plat] If Applicable [Final Plat & Preliminary Plat] If Applicable [Final Plat & Preliminary Plat] Check w/ Planning Staff Four (A) Jame (19" x 24") folded excises and exc (A) DDF distribution (6)
[Final Plat, Preliminary Plat & Master Plat]	Ø		Four (4) large (18" x 24") <u>folded</u> copies and one (1) PDF digital copy of each plat is required at the time of submittal.
Engineering Information [Final Plat]		k	Provide accurate plat dimensions with all engineering information necessary to reproduce the plat on the ground. ENGINEERING SUBMITTAL AND APPROVAL REQUIRED PRIOR TO SUBMITTING AN APPLICATION FOR FINAL PLAT.
Title Block: Type of Plat [Master, Preliminary, Final or Replat] Subdivision Name (Proposed or Approved) Lot / Block Designation Number of Lots (Proposed) Total Acreage City, State, County			Provide the title block information in the lower right-hand corner.
Owner, Developer, and/or Surveyor/Engineer (Name/Address/Phone Number/Date of Preparation) [Final Plat & Preliminary Plat]			This includes the names and addresses of the sub dividers, record owner, land planner, engineer and/or surveyor. The date of plat preparation should also be put in the lower right-hand corner.
Survey Monuments/State Plane Coordinates [Final Plat]		<u>ک</u>	The location of the development is required to be tied to a Rockwall monument, or tie two (2) corners to state plan coordinates (NAD 83 State Plane Texas, North Central [7202], US Survey Feet).
Vicinity Map [Final Plat & Preliminary Plat]			A Vicinity Map should show the boundaries of the proposed subdivision relative to the rest of the city.
North Point [Final Plat & Preliminary Plat]			The north point or north arrow must be facing true north (or straight up) on all plans, unless the scale of the drawings or scope of the project requires a different position.
Numeric and Graphic Scale [Final Plat & Preliminary Plat]			Plats should be drawn to an Engineering Scale of 1"=50', 1"=100', etc
Subdivision (Boundary, Acreage, and Square Footage) [Final Plat, Preliminary Plat & Master Plat]			Indicate the subdivision boundary lines, and acreage and square footage. For Master Plats provide a schematic layout of the entire tract to be subdivided, any remainder tracts and its relationship to adjacent property and existing adjoining developments.
Lot and Block (Designation, Width, Depth and Area) [Final Plat & Preliminary Plat]			Identification of each lot and block by number or letter. For each lot indicate the square footage and acreage or provide a calculation sheet. Also provide a lot count.
Dwelling Units/Population Density [Master Plat]		X	Indicate the proposed number of dwelling units and population densities.
Building Setbacks [Final Plat & Preliminary Plat]			Label the building lines where adjacent to a street.
Easements [Final Plat & Preliminary Plat]	Ċ		Label all existing and proposed easements relative to the site and include the type, purpose and width.

4	/		
City Limits [Final Plat, Preliminary Plat & Master Plat]	E		Indicate the location of the City Limits, contiguous or within the platting area.
Utilities (P)	D,		Indicate the locations of all existing and proposed utilities. Include the size and type of each.
Property Lines [Final Plat, Preliminary Plat & Master Plat]	D		Provide all the proposed and platted property lines.
Streets [Final Plat, Preliminary Plat & Master Plat]			Label all proposed and existing streets with the proposed or approven names. For Master Plats indicate the existing arterials and collector streets to serve the land to be platted consistent with the Thoroughfar Plan or proposed amendments.
Right-Of-Way and Centerline [Final Plat, Preliminary Plat & Master Plat]			Label the right-of-way width and street centerline for each street bot within and adjacent to the development.
Additional Right-Of-Way [Final Plat & Preliminary Plat]			Indicate the location and dimensions of any proposed right-of-wa dedication.
Corner Clips [Final Plat & Preliminary Plat]			Indicate all existing and proposed corner clips and any subsequen dedication.
Median Openings [Preliminary Plat]			Locate and identify existing and/or proposed median openings and lef
Topographical Contours [Preliminary Plat & Master Plat]			Topographical information and physical features to include contours a 2-foot intervals.
Flood Elevations [Preliminary Plat & Master Plat]			Show 100-Year & 50-Year floodplain and floodway boundaries (i applicable).
Drainage Areas [Preliminary Plat & Master Plat]			Show all drainage areas and all proposed storm drainages areas with sizes if applicable.
Wooded Areas [Preliminary Plat & Master Plat]	B		Indicate the boundaries of all adjacent wooded areas.
Zoning and Land Use Information [Preliminary Plat & Master Plat]			Indicate all proposed land uses, and existing and proposed zonin classifications. For Master Plats indicate the proposed major categorie of land use.
Existing Man-Made Features [Master Plat]		X	Indicate all significant man-made features such as railroad, roads buildings, utilities or other physical structures as shown on USG topographic maps, utility company records and city records when suc features affect the plans.
Parks and Open Space [Preliminary Plat & Master Plat]			Identify the dimensions, names and description of all parks and ope spaces, both existing and proposed. For Master Plats also indicat schools and other public uses as consistent with those shown in th comprehensive plan.
Proposed Improvements [Preliminary Plat]	È		Indicate how the proposed improvements would relate to those in th surrounding area.
Water Sources [Preliminary Plat]			Indicate water sources inside the city limits or in the extraterritoria jurisdiction (ETJ).
Sewage Disposal [Preliminary Plat]	D		Indicate sewage disposal method inside the city limits or in the extraterritorial jurisdiction (ETJ).
Adjacent Properties [Final Plat & Preliminary Plat]	D		Record owners of contiguous parcels of subdivided land, names and lo patterns of contiguous subdivisions, approved Concept Plans, reference recorded subdivision plats adjoining platted land by record name and b deed record volume and page.
Phasing Plan [Master Plat]		R	Designation of each phase of development within the subdivision, the order of development, and a schedule for the development of each phase of the master plan.
Dedication [Final Plat, Preliminary Plat & Master Plat]	Ċ		Indicate the boundary lines, dimensions and descriptions, of spaces to be dedicated for public use of the inhabitants of the development.
Statement of Service [ <i>Master Plat</i> ]		Þ	Provide a detailed statement of how the proposed subdivision will b served by water, wastewater, roadway and drainage facilities that hav adequate capacity to serve the development.
Standard Plat Wording [Final Plat]		Ø	Provide the appropriate plat wording provided in the application packet that details the designation of the entity responsible for the operatio and maintenance of any commonly held property and a waiver releasing the city of such responsibility, a waiver releasing the City for damages in establishment or alteration of grade.
Legal Description [Final Plat]		R	Place the Legal Description (Metes and Bounds Description/Field Notes where indicated in the Owner's Certificate per the application packet.
Storm Drainage Improvements Statement [Final Plat]		R	Provide the appropriate statement of developer responsibility for storn drainage improvements found in the application packet.

Dedication Language [Final Plat]	X	Provide the instrument of dedication or adoption signed by the owners, which is provided in the application packet.
Seal/Signature [Final Plat]	À	Required to have the seal and signature of surveyor responsible for the surveying the development and/or the preparation of the plat.
Public Improvement Statement [Final Plat]	À	Proved the appropriate statement indicating that no building permits will be issued until all public improvements are accepted by the City as provided in the application packet.
Plat Approval Signatures [Final Plat]	Ì	Provide a space for signatures attesting approval of the plat.
Compliance with Preliminary Plat [Final Plat]	R	Does the plat comply with all the special requirements developed in the preliminary plat review?
Review Plans with Franchise Utility Companies [Final Plat, Preliminary Plat & Master Plat]		Review the proposed plans and plat with electric, gas, cable and phone companies.





# City of Rockwall

Planning & Zoning Department 385 S. Goliad Street Rockwall, Texas 75032 (P): (972) 771-7745 (W): www.rockwall.com The City of Rockwall GIS maps are continually under development and therefore subject to change without notice. While we endeavor to provide timely and accurate information, we make no guarantees. The City of Rockwall makes no warranty, express or implied, including warranties of merchantability and fitness for a particular purpose. Use of the information is the sole responsibility of the user.



# **PROJECT COMMENTS**



DATE: 8/5/2020

CASE CAPTION:

PROJECT NUMBER:
PROJECT NAME:
SITE ADDRESS/LOCATIONS

P2020-029 River Rock Trails, Phase 1A CASE MANAGER: CASE MANAGER PHONE: CASE MANAGER EMAIL: Angelica Gamez 972-772-6438 agamez@rockwall.com

DEPARTMENT	REVIEWER	DATE OF REVIEW	STATUS OF PROJECT	
PLANNING	David Gonzales	08/05/2020	Needs Review	

08/05/2020: Revision 1 Comments - P2020-029; Preliminary Plat for RiverRock Trails, Phase 1A Addition - ETJ Please address the following comments (M= Mandatory Comments; I = Informational Comments)

I.1 For questions or comments concerning this case please contact David Gonzales in the Planning Department at (972) 772-6488 or email dgonzales@rockwall.com.

1.2 This project is subject to all requirements stipulated by the Chapter 38, Subdivisions of the Code of Ordinances of The City of Rockwall and the Interim Interlocal Cooperation Agreement for Subdivision Regulation between Rockwall County and the City of Rockwall (ILA). (§01.02(D), Art. 11, UDC)

M.3 Identify the dimensions, names and description of all open spaces, both existing and proposed. Provide labels for the three (3) common areas to indicate "Open Space." (Section 38-8(b)(6)e, Plat Contents, Municipal Code of Ordinances)

M.4 Please refer to the Checklist for Plat Submittals as found in the Interim Interlocal Cooperative Agreement for Subdivision Regulation (ILA) document and make the following corrections and/or provide a statement for each of the following items. Refer to the language in Exhibit 'A' of the ILA: (Exhibit 'A', ILA)

a) Provide a detailed statement of how the proposed subdivision will be served by water, wastewater, roadway and drainage facilities that have adequate capacity to serve the development. (Exhibit 'C', ILA)

b) Provide the appropriate plat wording provided in the application packet that details the designation of the entity responsible for the operation and maintenance of any commonly held property and a waiver releasing the city of such responsibility, a waiver releasing the City for damages in establishment or alteration of grade. (Section (5) (a)(b), Certification and Dedication Language, Exhibit 'A', ILA)

c) Provide the instrument of dedication or adoption signed by the owners, which is provided in the agreement. (Section (5)(a)(b), Certification and Dedication Language, Exhibit 'A', ILA)

d) Required to have the seal and signature of surveyor responsible for the surveying the development and/or the preparation of the plat. (Section (5)(c), Surveyors Certification, Exhibit 'A', ILA)

e) Provide a space for signatures attesting approval of the plat. (Section (5)(d), Signature Block, Exhibit 'A', ILA)

M.5 Adequate public facilities policy. "Adequate service for areas proposed for development. Land proposed for development in the city and in the city's extraterritorial

jurisdiction must be served adequately by essential public facilities and services, including water facilities, wastewater facilities, roadway and pedestrian facilities, drainage facilities and park facilities. Land shall not be approved for platting or development unless and until adequate public facilities necessary to serve the development exist or provision has been made for the facilities, whether the facilities are to be located within the property being developed or offsite." (Section 38-5(d)(1), Policy, Municipal Code of Ordinances)

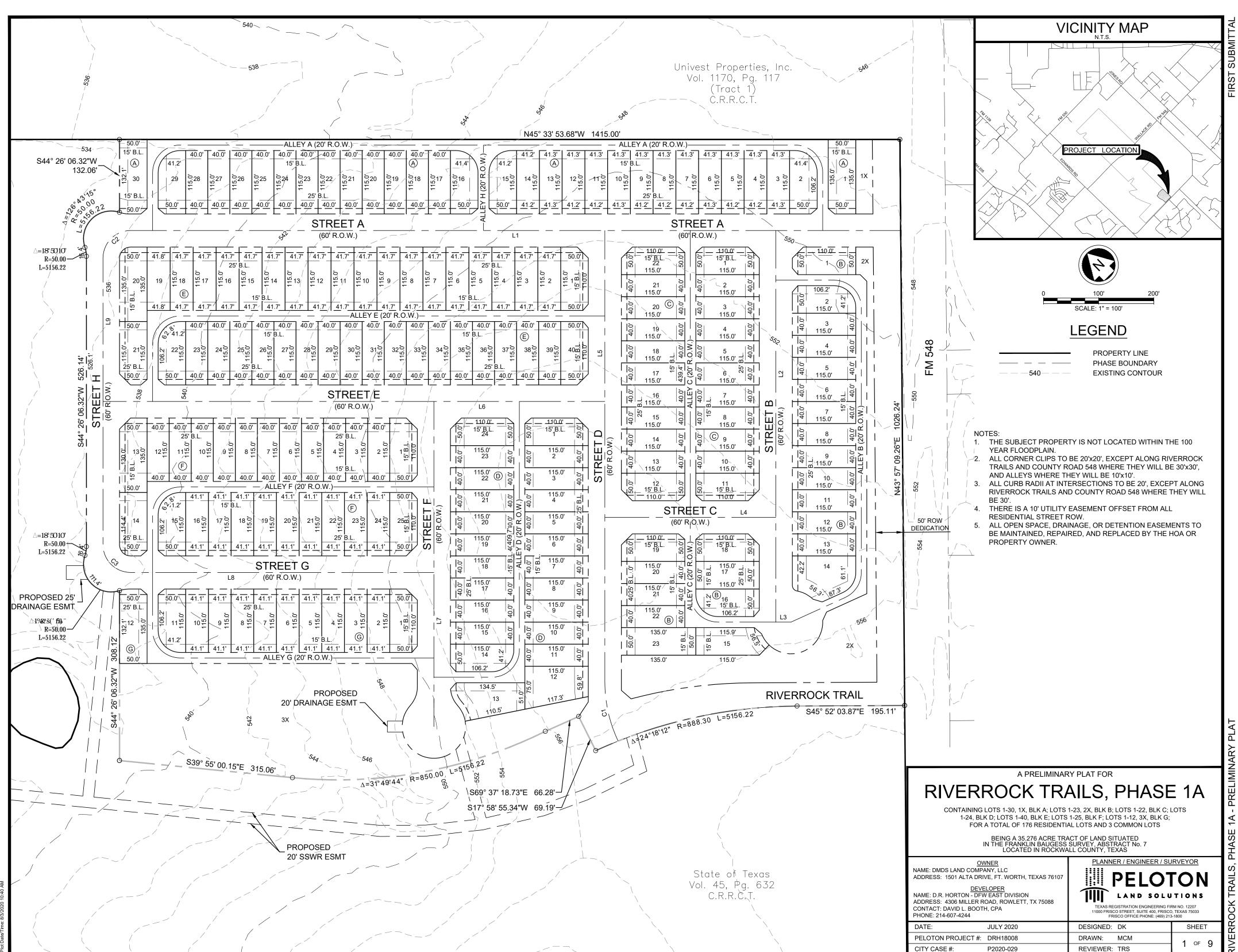
I.6 The Planning and Zoning Regular Meeting will be held on August 11, 2020.

I.7 The City Council meeting for this case is scheduled to be held on August 17, 2020.

1.8 All meetings will be held in person and in the City's Council Chambers. All meetings listed above are scheduled to begin at 6:00 p.m. The City prefers that a representative(s) be present for these meetings to answer any questions the Planning Commission may have regarding this request.

DEPARTMENT	REVIEWER	DATE OF REVIEW	STATUS OF PROJECT	
GIS	Lance Singleton	08/05/2020	Approved	
No Comments				
DEPARTMENT	REVIEWER	DATE OF REVIEW	STATUS OF PROJECT	
POLICE	David Gonzales	08/05/2020	N/A	
No Comments				
DEPARTMENT	REVIEWER	DATE OF REVIEW	STATUS OF PROJECT	
PARKS	David Gonzales	08/05/2020	N/A	
Nia Olamana anta				

No Comments



RIVERR

	LINE TABLE					
LINE	LENGTH	BEARING				
L1	1395.00'	N45° 33' 54"W				
L2	710.00'	S44° 26' 06"W				
L3	27.50'	S45° 33' 54"E				
L4	310.00'	S45° 33' 54"E				
L5	818.89'	N44° 26' 06"E				
L6	910.00'	N45° 33' 54"W				
L7	589.43'	S44° 26' 06"W				
L8	550.00'	N45° 33' 54"W				
L9	520.00'	S44° 26' 06"W				

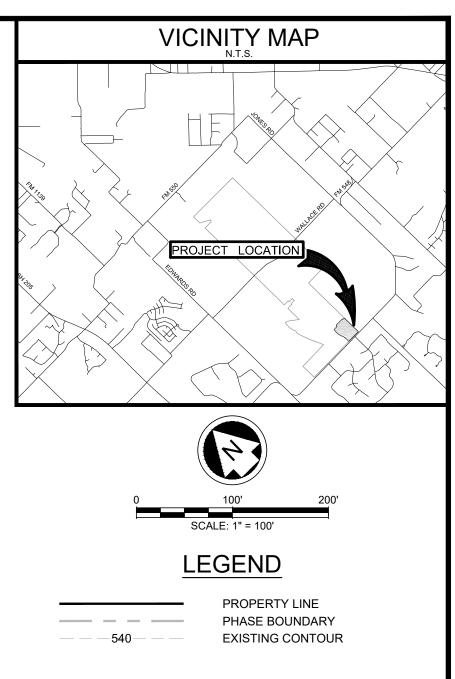
CURVE TABLE						
CURVE	DELTA	RADIUS	TANGENT	LENGTH	CHORD	BEARING
C1	025° 18' 12"	250.00'	56.12'	110.41'	109.51'	N31° 47' 01"E
C2	090° 00' 00"	50.00'	50.00'	78.54'	70.71'	S89° 26' 06"W
C3	090° 00' 00"	50.00'	50.00'	78.54'	70.71'	S00° 33' 54"E

BLOCK LENGTHS				
BLOCK	LOTS	LENGTH (FT)		
А	1-30	1335.0		
В	1-14	585.0		
В	15-18	226.55		
В	19-23	220.0		
С	1-11	460.0		
С	12-22	460.0		
D	1-12	509.75		
D	13-24	551.50		
E	1-20	850.0		
E	20-40	850.0		
F	1-13	540.0		
F	14-25	540.0		
G	1-12	540.0		

CUL-DE-SAC LENGTHS				
BLOCK	LOTS	LENGTH (FT)		
В	12-18	190		
D	13-18	375		

LAND USE SUMMARY						
USES	+/- ACRES LOTS		DENSITY (UNITS/AC)			
PUBLIC RIGHT-OF-WAY	12.233					
SINGLE FAMILY (A5)	19.347	176	9.09			
PRIVATE OPEN SPACE	3.696					
TOTALS	35.276	176				

Drawing: J:Jubbldrh18008\_koch tract\_rockwall co\_1237 acimaster devl\_entitlements\preliminary plat\DRH18008-C-PPLA Last Saved by: Whartlage Last Saved: 8/3/2020 10:39 AM



NOTES:

- 1. THE SUBJECT PROPERTY IS NOT LOCATED WITHIN THE 100 YEAR FLOODPLAIN.
- ALL CORNER CLIPS TO BE 20'x20', EXCEPT ALONG RIVERROCK TRAILS AND COUNTY ROAD 548 WHERE THEY WILL BE 30'x30', AND ALLEYS WHERE THEY WILL BE 10'x10'.
- 3. ALL CURB RADII AT INTERSECTIONS TO BE 20', EXCEPT ALONG RIVERROCK TRAILS AND COUNTY ROAD 548 WHERE THEY WILL BE 30'.
- 4. THERE IS A 10' UTILITY EASEMENT OFFSET FROM ALL RESIDENTIAL STREET ROW.
- 5. ALL OPEN SPACE, DRAINAGE, OR DETENTION EASEMENTS TO BE MAINTAINED, REPAIRED, AND REPLACED BY THE HOA OR PROPERTY OWNER.

SHEET

2 OF 9

A PRELIMINAF	RY PLAT FOR
RIVERROCK TR/	AILS, PHASE 1A
CONTAINING LOTS 1-30, 1X, BLK A; LOTS 1-24, BLK D; LOTS 1-40, BLK E; LOTS FOR A TOTAL OF 176 RESIDENTI	1-25, BLK F; LOTS 1-12, 3X, BLK G;
BEING A 35.276 ACRE TR/ IN THE FRANKLIN BAUGESS LOCATED IN ROCKWA	SURVEY, ABSTRACT No. 7
OWNER NAME: DMDS LAND COMPANY, LLC ADDRESS: 1501 ALTA DRIVE, FT. WORTH, TEXAS 76107 <u>DEVELOPER</u> NAME: D.R. HORTON - DFW EAST DIVISION ADDRESS: 4306 MILLER ROAD, ROWLETT, TX 75088 CONTACT: DAVID L. BOOTH, CPA PHONE: 214-607-4244	PLANNER / ENGINEER / SURVEYOR PELOTON LAND SOLUTIONS TEXAS REGISTRATION ENGINEERING FIRM NO. 12207 11000 FRISCO STREET, SUITE 400, FRISCO, TEXAS 76033 FRISCO OFFICE PHONE: (469) 213-1800

DESIGNED: DK

REVIEWER: TRS

DRAWN: MCM

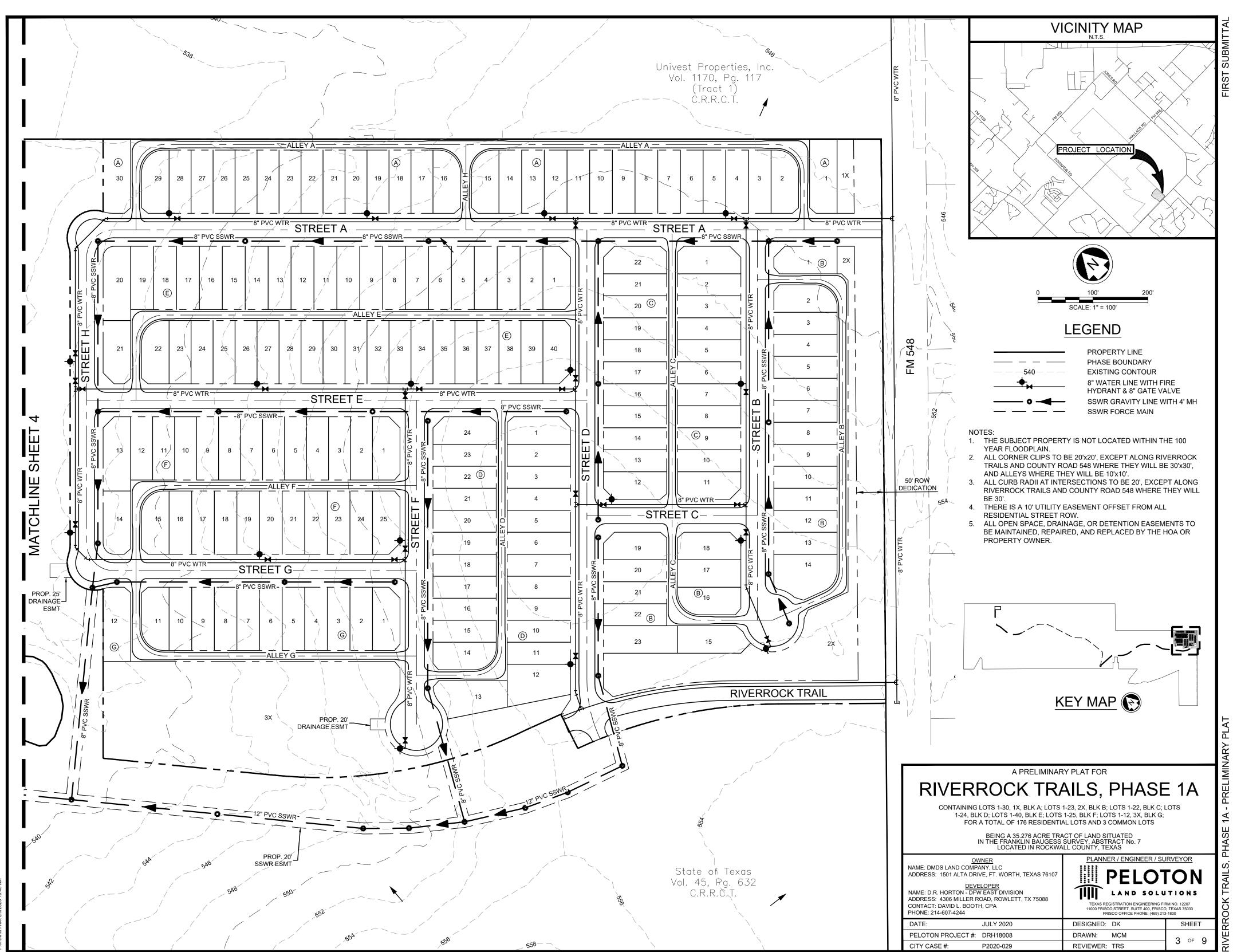
DATE:

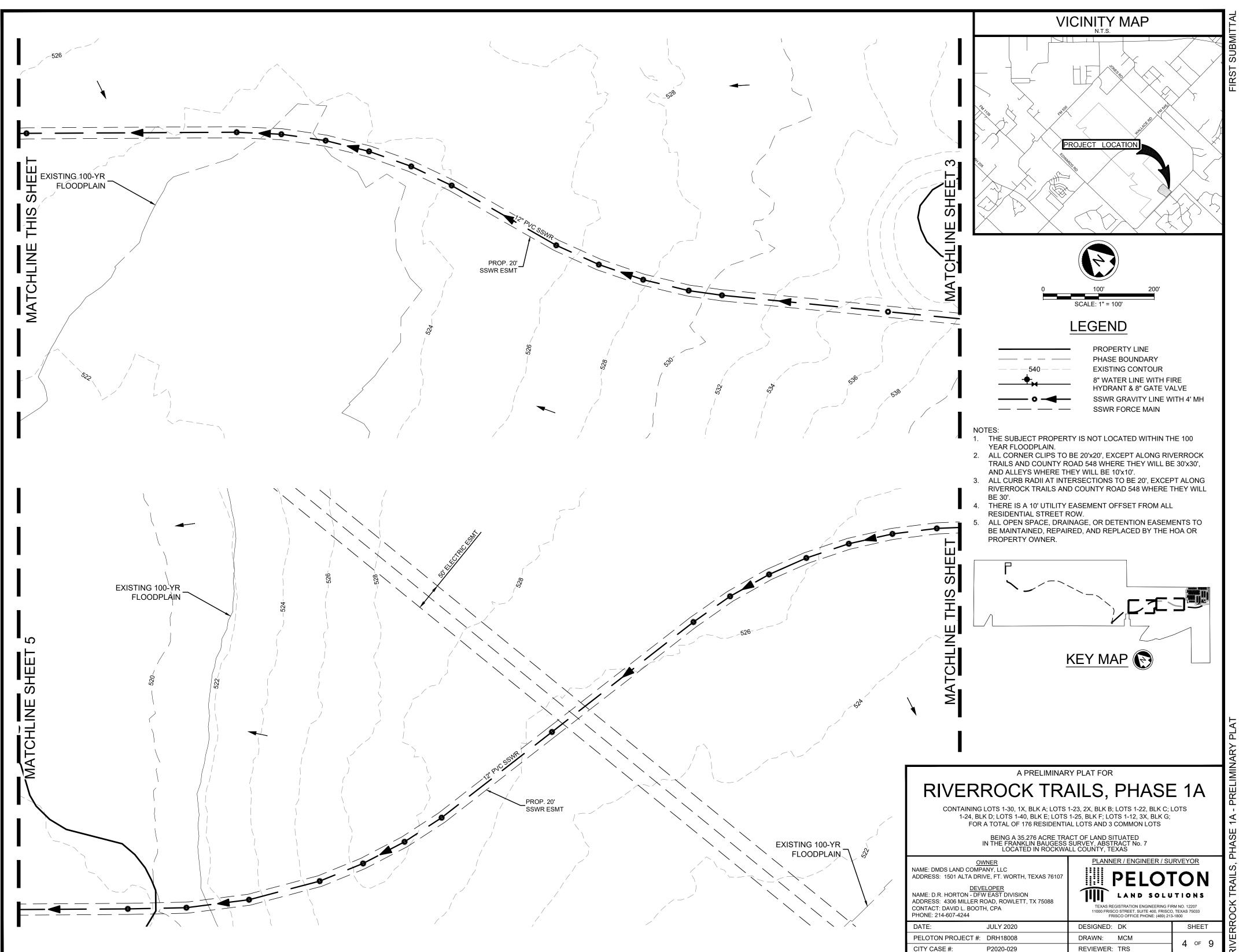
CITY CASE #:

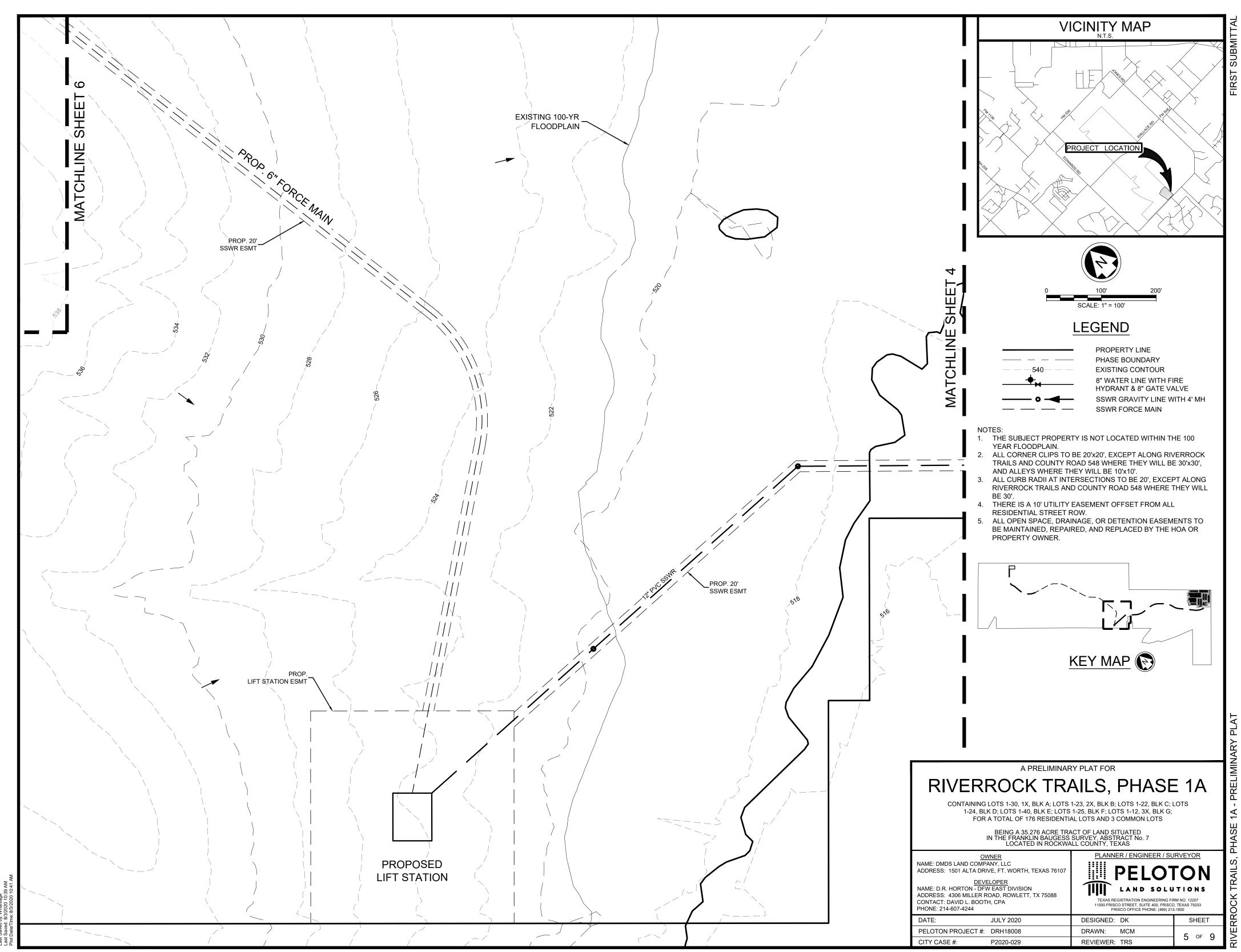
JULY 2020

P2020-029

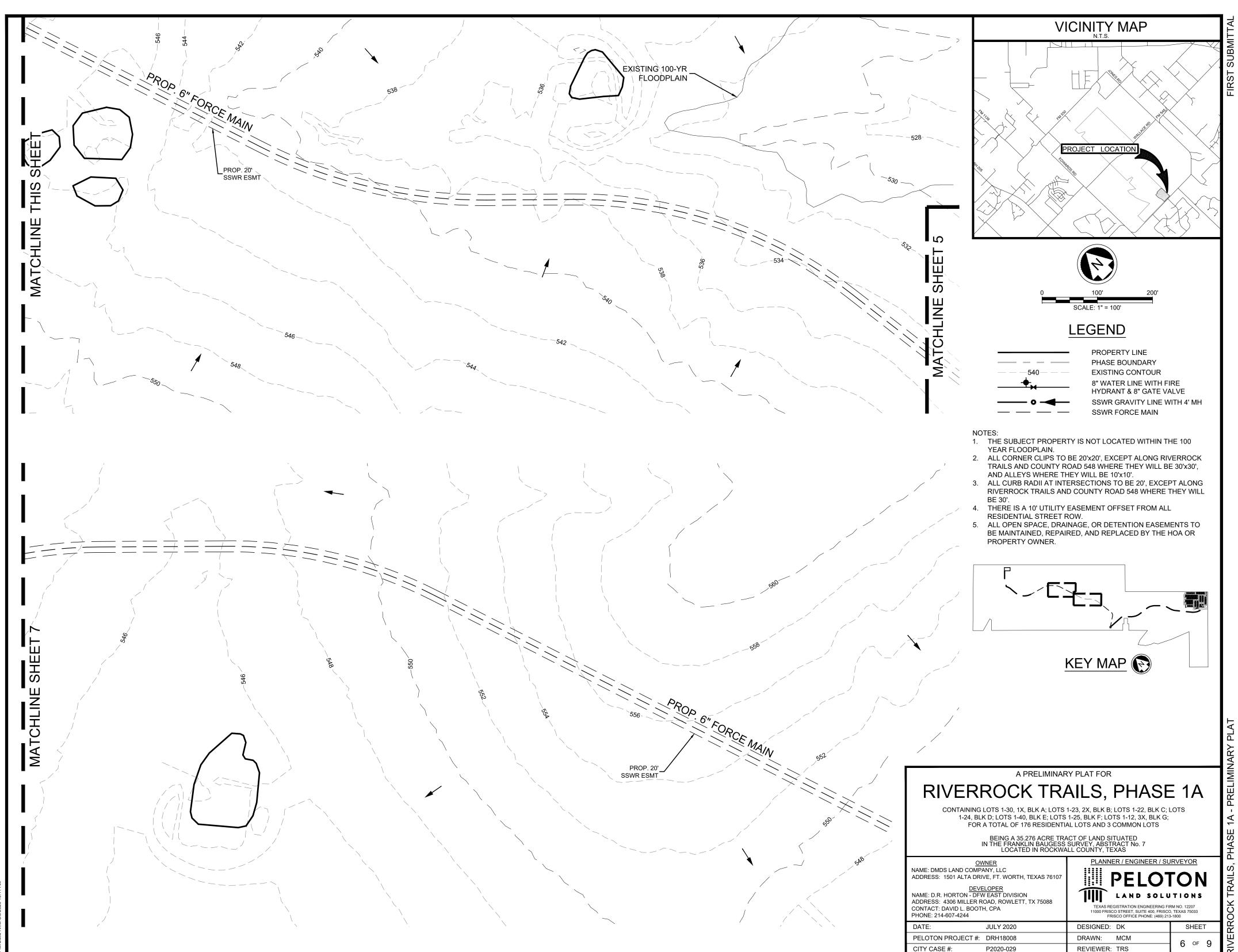
PELOTON PROJECT #: DRH18008







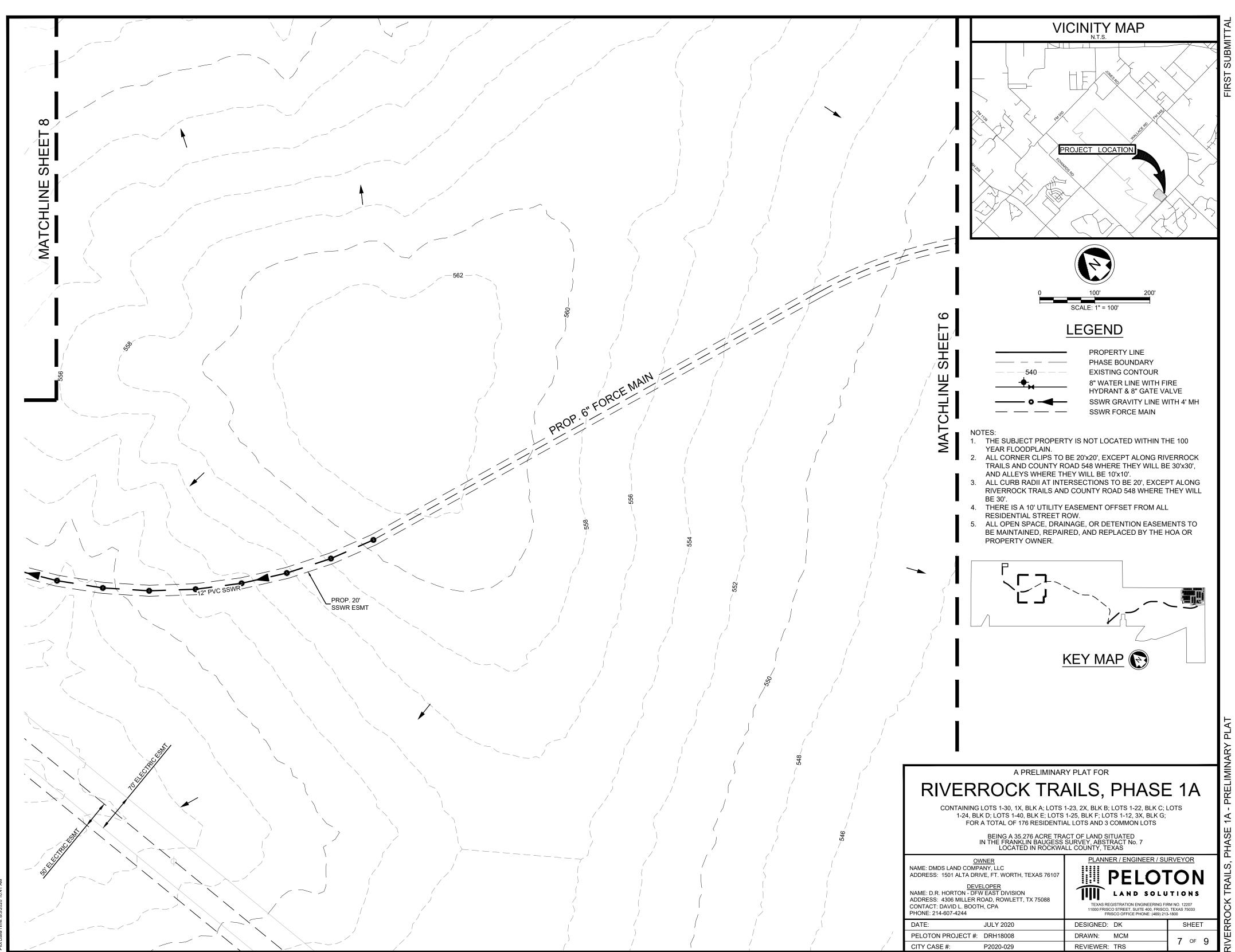
8008 rtlage 월 뜻



₹¥ 18008 rtlage 집 꽃성

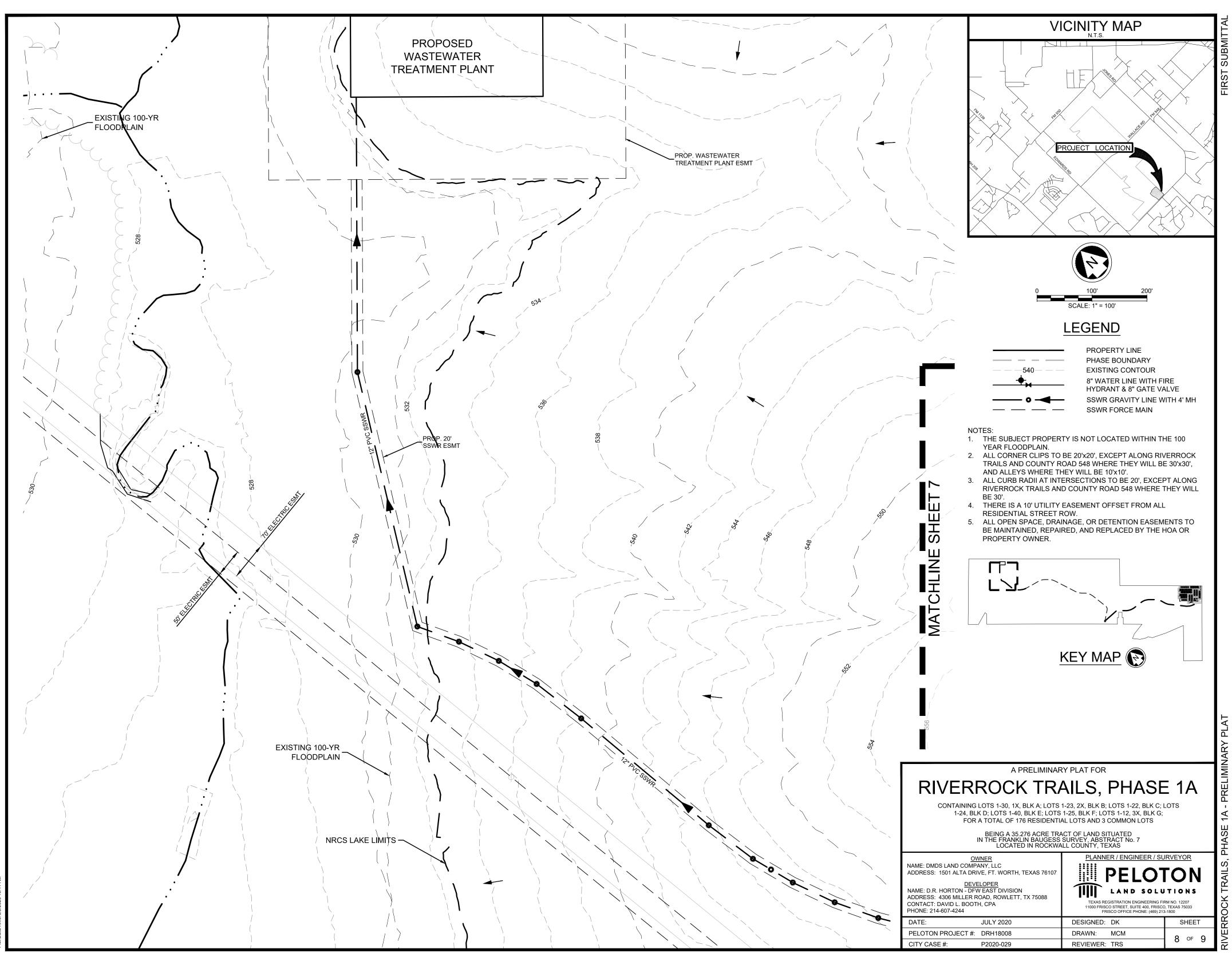
Ч ARY PREL  $\triangleleft$ **HASE** 土 TRAIL  $\mathbf{X}$ RIVERROC

P2020-029

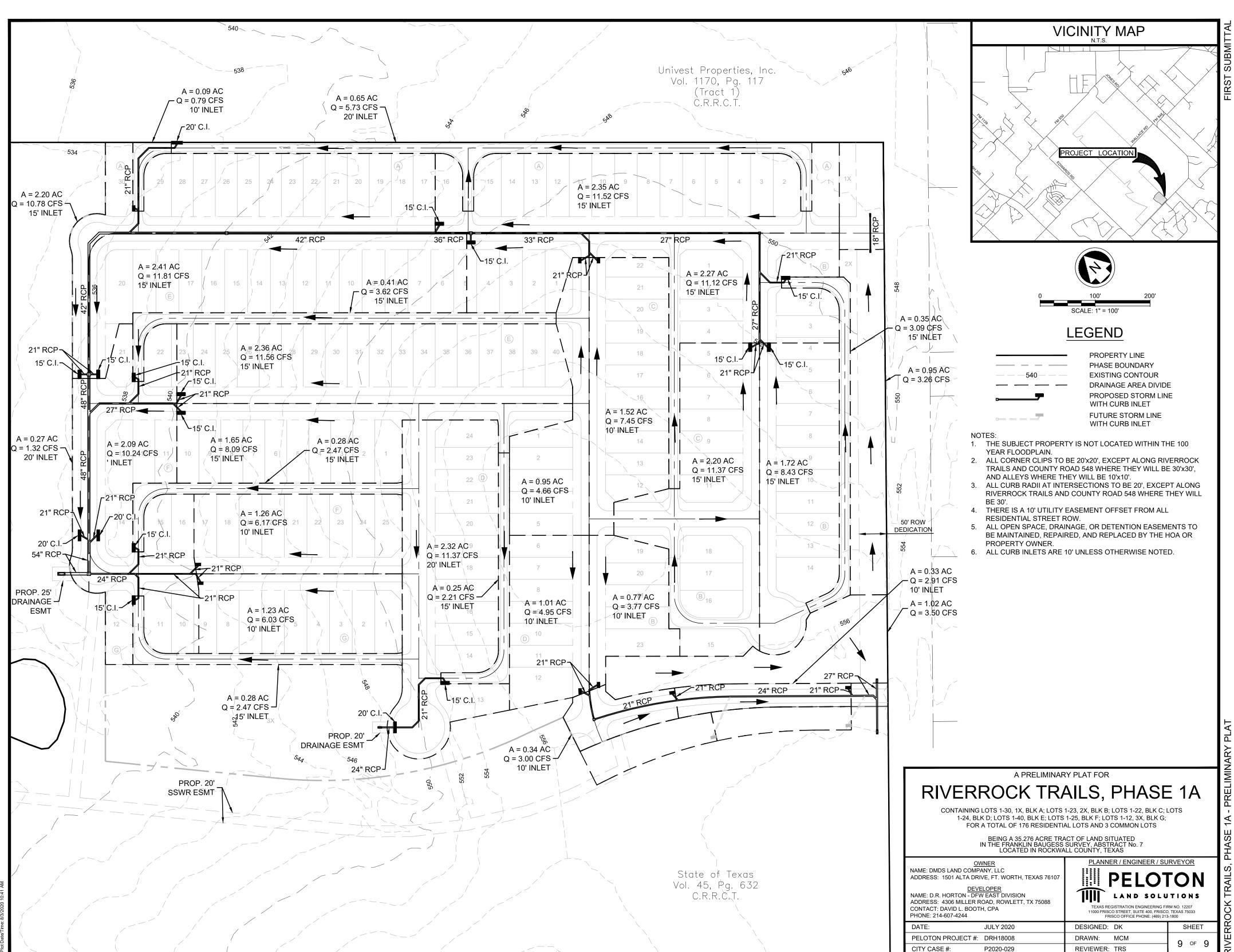


8008 tlage

AR PREL  $\triangleleft$ Ъ  $\mathbf{X}$ 



AR PREL RIVERROC



Σ age 3.34



FRISCO OFFICE 10875 John W. Elliot Dr. Suite 400 Frisco, Texas 75033 469.213.1800

August 3, 2020

David Gonzalez City of Rockwall 385 S. Goliad Street Rockwall, TX 75087

RE: Rockwall County Water Control and Improvement Districts No. 1 and 2 RiverRock Trails Development

David,

Peloton Land Solutions, Inc. has been retained by Rockwall County Water Control and Improvement District No. 1 ("WCID 1") and Rockwall County Water Control and Improvement District No. 2 ("WCID 2") (collectively WCID 1 and WCID 2 are referred to as the "Districts"). The Districts were formed via administrative decision of the TCEQ in 2012, in part for the purpose of providing wastewater service to the area contained within the boundaries of the Districts.

The RiverRock Trails Development is wholly contained within the boundaries of the Districts. DR Horton submitted a preliminary plat for Phase 1A to the City of Rockwall for review. Phase 1A is wholly contained within the boundary of WCID 1.

WCID 2 has submitted an application for a wastewater discharge permit to the TCEQ for review, which was declared administratively complete on July 28, 2020. The service area in the permit included both the boundary of WCID 1 and WCID 2, and the permit anticipated providing adequate wastewater service for Phase 1A. There are no other wastewater facilities capable of providing service to the Districts within a 3 mile radius of the proposed plant site. The current schedule for completion of a package plant after the issuance of the permit will coincide with the completion of Phase 1A.

The other functions of the Districts will be to provide for the construction of the internal water distribution system, and for the construction and maintenance of the storm drainage system within the boundaries of the Districts. In addition, an application has been made to the TCEQ to convert the Districts from WCIDs to Municipal Utility Districts; the purpose of this conversion is to provide for the construction and maintenance of the roadways within the boundaries of the Districts.

If you have any questions or further comments, please feel free to contact me at 469-213-1800. Sincerely,

2

Nathan Thompson, PE Principal Engineer for the Districts



P.O. Box 215 Fate, TX 75132 972-771-6375 Phone 972-771-3276 Fax

July 25, 2020

Mr. David Booth D.R. Horton – Texas, Ltd. 4306 Miller Road Rowlett, TX 75088

Re: Will Serve Letter RiverRock Trails (aka Koch Tract) 1237 Acres Rockwall County, TX

Dear Mr. Booth.

The letter confirms Blackland WSC is the CCN holder for water service for the subject property. Blackland WSC is able to serve your development subject to some system improvements recommended by our engineer.

We look forward to working with you on your project.

Sincerely,

Melissa Rich General Manager

Jon Niermann, *Chairman* Emily Lindley, *Commissioner* Bobby Janecka, *Commissioner* Toby Baker, *Executive Director* 



TEXAS COMMISSION ON ENVIRONMENTAL QUALITY

Protecting Texas by Reducing and Preventing Pollution

July 28, 2020

Mr. Nathan Thompson, P.E. Associate Principal Peloton Land Solutions 11000 Frisco Street, Suite 400 Frisco, Texas 75033

RE: Declaration of Administrative Completeness Applicant Name: Rockwall County Water Control Improvement District No. 2 (CN605778075) Permit No.: WQ0015882001 (EPA I.D. No. TX0140287) Site Name: RiverRock Trial WWTP (RN111037602) Type of Application: New

Dear Mr. Thompson:

The executive director has declared the above referenced application, received on May 7, 2020 administratively complete on July 28, 2020.

You are now required to publish notice of your proposed activity and make a copy of the application available for public review. The following items are included to help you meet the regulatory requirements associated with this notice:

- Instructions for Public Notice
- Notice for Newspaper Publication
- Public Notice Verification Form
- Publisher's Affidavits

You must follow all the directions in the enclosed instructions. The most common mistakes are the unauthorized changing of notice, wording, or font. If you fail to follow these instructions, you may be required to republish the notices.

The following requirements are also described in the enclosed instructions. However, due to their importance, they are highlighted here as well.

1. Publish the enclosed notice within **30 calendar days** after your application is declared administratively complete. (See this letter's first paragraph for the declaration date.) **You may be required to publish the notice in more than one newspaper, including a newspaper published in an alternative language, to satisfy all of the notice requirements.** 

P.O. Box 13087 • Austin, Texas 78711-3087 • 512-239-1000 • tceq.texas.gov

Declaration of Administrative Completeness Page 2 July 28, 2020

- 2. On or before the date you publish notice, place a copy of your permit application in a public place in the county where the facility is or will be located. This copy must be accessible to the public for review and copying, must be updated to reflect changes to the application, and must remain in place throughout the comment period.
- 3. For each publication, submit proof of publication of the notice that shows the publication date and newspaper name to the Office of the Chief Clerk within **30 calendar days** after notice is published in the newspaper.
- 4. Return the original enclosed Public Notice Verification and the Publisher's Affidavits to the Office of the Chief Clerk within **30 calendar days** after the notice is published in the newspaper.

If you do not comply with <u>all</u> the requirements described in the instructions, further processing of your application may be suspended or the agency may take other actions.

If you have any questions regarding publication requirements, please contact the Office of Legal Services at (512) 239-0600. If you have any questions regarding the content of the notice, please contact Abesha H. Michael at (512) 239-4912.

Sincerely,

Deirdre Shepphard, Manager Applications Review and Processing Team (MC-148) Water Quality Division

DS/ahm

Enclosures

### TEXAS COMMISSION ON ENVIRONMENTAL QUALITY



# NOTICE OF RECEIPT OF APPLICATION AND INTENT TO OBTAIN WATER QUALITY PERMIT

### PROPOSED PERMIT NO. WQ0015882001

APPLICATION. Rockwall County Water Control Improvement District No. 2, 14755 Preston Road, Suite 600, Dallas, Texas 75242, has applied to the Texas Commission on Environmental Quality (TCEQ) for proposed Texas Pollutant Discharge Elimination System (TPDES) Permit No. WQ0015882001 (EPA I.D. No. TX0140287) to authorize the discharge of treated wastewater at a volume not to exceed a daily average flow of 750,000 gallons per day. The domestic wastewater treatment facility will be located approximately 400 feet southeast of the intersection of Farm-to-Market Road 550 and Jones Road, in Rockwall County, Texas 75254. The discharge route will be from the plant site to unnamed tributary of Big Brushy Creek; thence to Cedar Creek Reservoir. TCEQ received this application on May 7, 2020. The permit application is available for viewing and copying at Rockwall County Library, 1215 East Yellow Jacket Lane, Rockwall, Texas. This link to an electronic map of the site or facility's general location is provided as a public courtesy and not part of the application or notice. For the exact location, refer to the application.

https://tceq.maps.arcgis.com/apps/webappviewer/index.html?id=db5bac44afbc468bbddd360f 8168250f&marker=-96.34597%2C32.876358&level=12

ADDITIONAL NOTICE. **TCEQ's Execu**tive Director has determined the application is administratively complete and will conduct a technical review of the application. After technical review of the application is complete, the Executive Director may prepare a draft permit and will issue a preliminary decision on the application. Notice of the Application and Preliminary Decision will be published and mailed to those who are on the county-wide mailing list and to those who are on the mailing list for this application. That notice will contain the deadline for submitting public comments.

PUBLIC COMMENT / PUBLIC MEETING. You may submit public comments or request a public meeting on this application. The purpose of a public meeting is to provide the opportunity to submit comments or to ask questions about the application. TCEQ will hold a public meeting if the Executive Director determines that there is a significant degree of public interest in the application or if requested by a local legislator. A public meeting is not a contested case hearing.

OPPORTUNITY FOR A CONTESTED CASE HEARING. After the deadline for submitting public comments, the Executive Director will consider all timely comments and prepare a response to all relevant and material, or significant public comments. Unless the application is directly referred for a contested case hearing, the response to comments, and **the Executive Director's decision on the application, will be mailed to everyone** who submitted public comments and to those persons who are on the mailing list

for this application. If comments are received, the mailing will also provide **instructions for requesting reconsideration of the Executive Director's decision** and for requesting a contested case hearing. A contested case hearing is a legal proceeding similar to a civil trial in state district court.

TO REQUEST A CONTESTED CASE HEARING, YOU MUST INCLUDE THE FOLLOWING ITEMS IN YOUR REQUEST: your name, address, phone number; applicant's name and proposed permit number; the location and distance of your property/activities relative to the proposed facility; a specific description of how you would be adversely affected by the facility in a way not common to the general public; a list of all disputed issues of fact that you submit during the comment period and, the statement "[I/we] request a contested case hearing." If the request for contested case hearing is filed on behalf of a group or association, the request **must designate the group's representative for receiving future correspondence;** identify by name and physical address an individual member of the group who would be adversely affected by the proposed facility or activity; provide the **information discussed above regarding the affected member's location and** distance from the facility or activity; explain how and why the member would be affected; and explain how the interests the group seeks to protect are relevant to **the group's purpose.** 

Following the close of all applicable comment and request periods, the Executive Director will forward the application and any requests for reconsideration or for a contested case hearing to the TCEQ Commissioners for their consideration at a scheduled Commission meeting.

The Commission may only grant a request for a contested case hearing on issues the requestor submitted in their timely comments that were not subsequently withdrawn. If a hearing is granted, the subject of a hearing will be limited to disputed issues of fact or mixed questions of fact and law relating to relevant and material water quality concerns submitted during the comment period.

MAILING LIST. If you submit public comments, a request for a contested case hearing or a **reconsideration of the Executive Director's decision, you will be added to the mailing list for this** specific application to receive future public notices mailed by the Office of the Chief Clerk. In addition, you may request to be placed on: (1) the permanent mailing list for a specific applicant name and permit number; and/or (2) the mailing list for a specific county. If you wish to be placed on the permanent and/or the county mailing list, clearly specify which list(s) and send your request to TCEQ Office of the Chief Clerk at the address below.

INFORMATION AVAILABLE ONLINE. For details about the status of the application, visit **the Commissioners' Integrated Database at** <u>www.tceq.texas.gov/goto/cid</u>. Search the database using the permit number for this application, which is provided at the top of this notice.

AGENCY CONTACTS AND INFORMATION. Public comments and requests must be submitted either electronically at <u>https://www14.tceq.texas.gov/epic/eComment/</u>, or in writing to the Texas Commission on Environmental Quality, Office of the Chief Clerk, MC-105, P.O. Box 13087, Austin, Texas 78711-3087. Please be aware that any contact information you provide, including your name, phone number, email address, and physical address will become part of the agency's public record. For more information about this permit application or the permitting process, please call the TCEQ Public Education Program, Toll Free, at 1-800-687-4040 or visit their website at <u>www.tceq.texas.gov/goto/pep</u>. Si desea información en Español, puede llamar al 1-800-687-4040.

Further information may also be obtained from Rockwall County Water Control Improvement District No. 2 at the address stated above or by calling Mr. Nathan Thompson, P.E., Associate Principal, Peloton Land Solutions, at 469-213-1800.

Issuance Date: July 28, 2020

Tyler N. Hendrickson, P.E. W. Wayne Weeks, P.E. Neal E. Velvin, P.E.



930 E. Corsicana Street P.O. Box 1007 Athens, Texas 75751

June 13, 2020

Blackland WSC 6715 State Highway 279 Royse City, TX 75189

### **RE:** Koch Development

Melissa,

As you know DR Horton, has requested service of 175 lots for the first phase of the Koch development starting off of 548. This development would also need fire protection.

The proposed first phase is shown on the attached plate 1. Service of this development with fire protection is not available from the existing system. The pending improvements for the South Ridge development on Poetry Road could be upgraded for the service of the first phase. The 12" line would need to be extended down FM 548 in order to provide fire flows. A sketch of the recommended line improvements are shown on the attached plate 2, and a revised Jones, FM 548 and Poetry Road line improvements opinion of probable project cost is shown on the attached table 1.

The original study on the South Ridge development is also attached for reference.

I recommend that the request for service for the first phase be granted. If the developer has not proceeded with their development is 6 weeks, I recommend that this study be voided, and the developer be required to request the service again.

Respectfully,

VELVIN & WEEKS CONSULTING ENGINEERS, INC.

Tyler N. Hendrickson, P.E.

## TABLE 1 – OPINION OF PROBABLE COST OF RECOMMENDED OFF-SITE IMPROVEMENTS WITH UPGRADE TO 12" AND EXTENDED LENGTH FOR THE KOCH DEVELOPMENT

	<u>estima</u>	ted	<u>estimated</u>	
Jones and FM 548 distribution line improvements	quantities		price	estimated total
12" C900 distribution line –	20,000	LF	\$50	\$1,000,000
8" C900 distribution line –	700	LF	\$20	\$14,000
Driveway bores for 8" water line –	0	LF	\$60	\$0
bore & steel encasement for 12" water line – 2 @ 80' each –	160	LF	\$200	\$32,000
bore & steel encasement for 8" water line – 1 @ 80' each –	80	LF	\$125	\$10,000
Open-cut steel encasement for creek crossing for 12" water line -	500	LF	\$100	\$50,000
Open-cut steel encasement for creek crossing for 8" water line -	100	LF	\$60	\$6,000
12" gate valves -	10	ΕA	\$3,500	\$35,000
8" gate valves -	1	ΕA	\$1,500	\$1,500
Air-release valves & vaults -	5	ΕA	\$5,000	\$25,000
Tie-ins -	4	ΕA	\$4,000	\$16,000
fire hydrant & isolation valve -	10	ΕA	\$4,500	\$45,000

total estimated construction cost - \$1,234,500

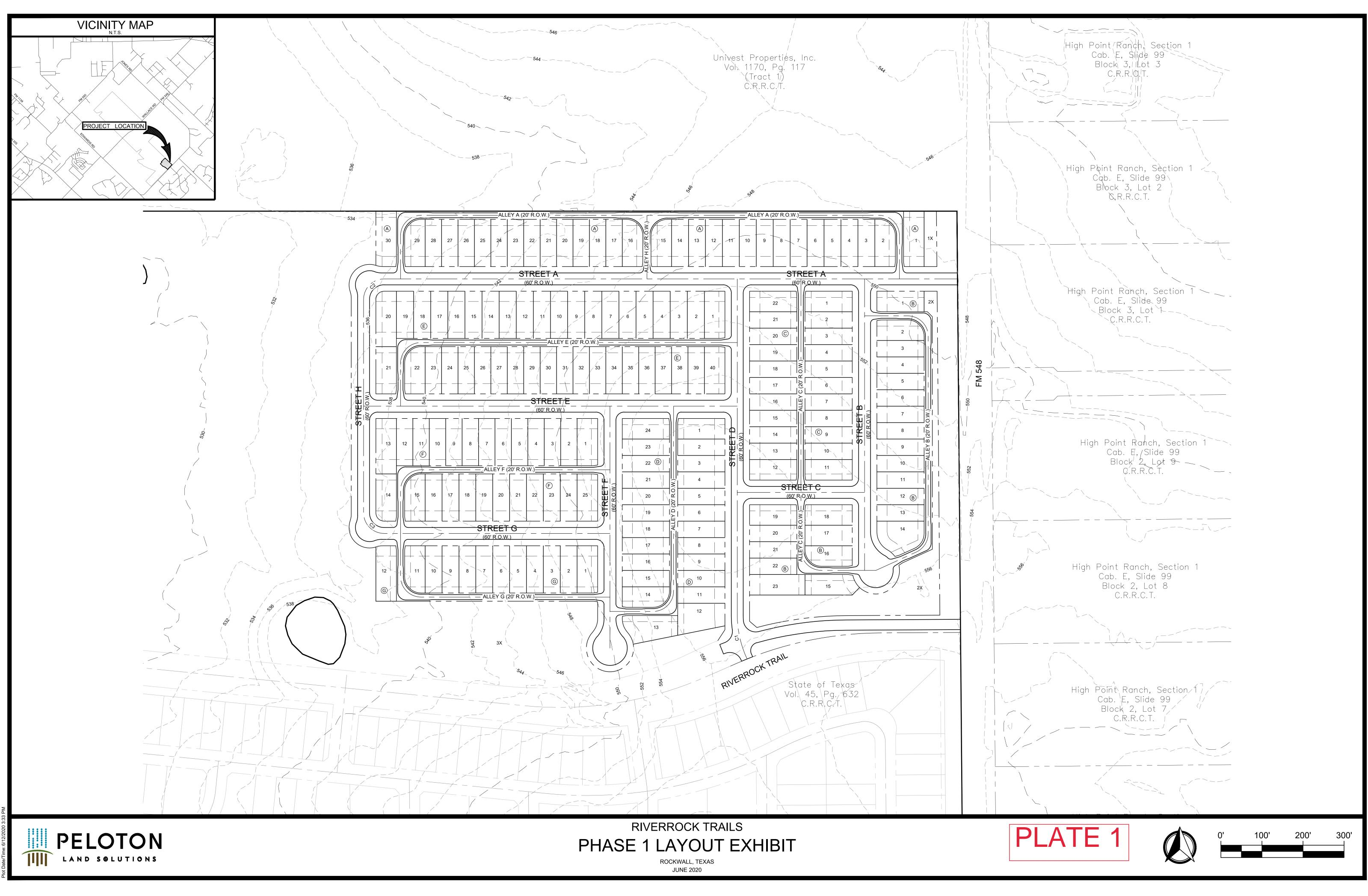
	<u>estima</u>	ated	<u>estimated</u>	
Poetry Road distribution line improvements	<u>quanti</u>	ties	price	estimated total
6" C900 distribution line –	3,600	LF	\$15	\$54,000
Driveway bores for 6" water line –	125	LF	\$50	\$6,250
bore & steel encasement for 6" water line – 1 @ 80' each –	80	LF	\$120	\$9,600
Open-cut steel encasement for road crossing for 6" water line -	160	LF	\$60	\$9,600
Open-cut steel encasement for creek crossing for 6" water line -	100	EA	\$60	\$6,000
6" gate valves -	5	EA	\$1,000	\$5,000
Air-release valves & vaults -	2	EA	\$5,000	\$10,000
Tie-ins -	4	EA	\$4,000	\$16,000
fire hydrant & isolation valve -	5	EA	\$4,500	\$22,500

#### total estimated construction cost - \$138,950

total estimated construction cost -	\$1,373,450
-------------------------------------	-------------

- estimated engineering \$137,345
  - Observation \$54,938
  - Contingency \$137,345

preliminary estimated total project cost - \$1,703,078



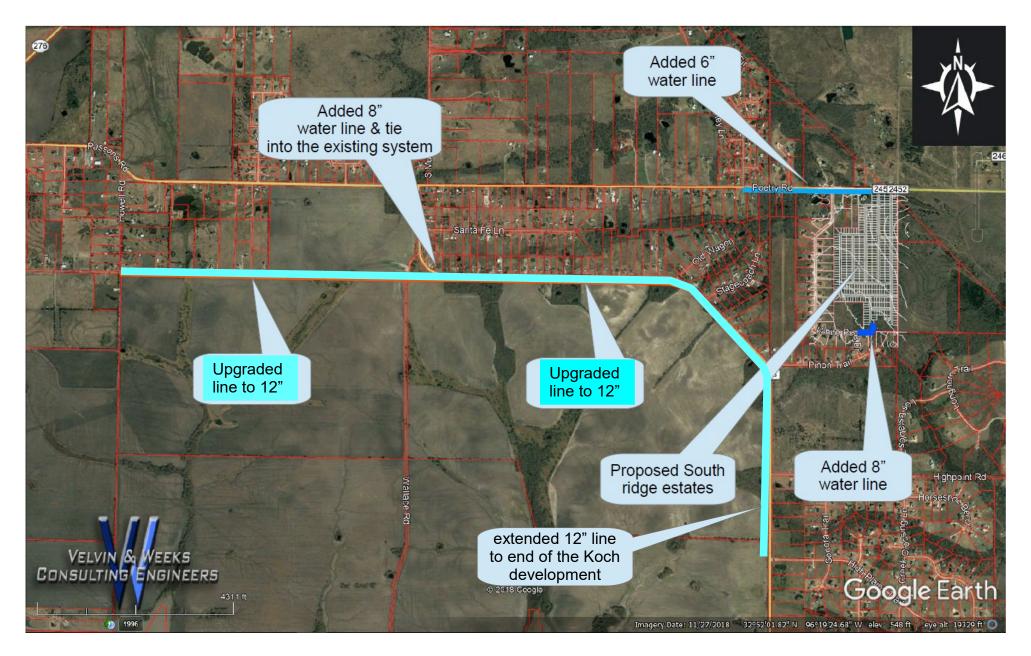


PLATE 2 – Recommended water line improvements to service the first phase of the Koch development starting on the FM 548 side Tyler N. Hendrickson, P.E. W. Wayne Weeks, P.E. Neal E. Velvin, P.E.



930 E. Corsicana Street P.O. Box 1007 Athens, Texas 75751

September 25, 2019

Melissa Rich General Manager

## **RE: Poetry Road Development** (South Ridge Estates)

Dear Ms. Rich:

As you know Steve Selinger has requested service for roughly 385 connection for a development off of Poetry road as shown on the attached plates 1 & 2. This development will also require some level of fire flow. The existing distribution system is not sufficient for service of the development. The recommended distribution improvements are shown on plate 3, and an opinion of probable cost is shown on table 1.

The static pressures in the development (residual pressures without any demand in the system) are expected to be about 100 psi. Blackland may want to consider installing individual pressure relief valves on each meter to reduce the available pressure to each house.

This development will also have wastewater services. Typically, when one entity owns the wastewater system, and another entity owns the water system, the wastewater water system will have the water system entity collect the bills for the wastewater service. If a customer doesn't pay the sewer bill the only recourse it to shut off the water service. Blackland could also operate the wastewater system as well. The wastewater plant will also need some water service. I recommend that the wastewater plant have an RPZ on the meter.

The available fire flow is projected to range from 800 to 1,000 gpm at roughly 20 psi @ static system conditions. Available flow will be less with increased system usage and lower tower levels.

The available facility capacities are shown on table 2 along with the existing connections. Adequacy for service of full development of the Poetry Subdivision with the existing facility capacities are shown on table 3. As you see there is adequate facility capacities for the existing connections and the full development of the proposed development at this time for all of the facilities except the supply capacity. An alternate capacity requirement (ACR) could be achieved to lower the supply criteria, or the supply capacity can be increased by adding a second source of water. According to the developer they don't expect the development to start before 2021. Considering the pending project with Royce City it is anticipated that the supply capacity will be increased prior to the start of the development.

If the developer has not proceeded with the development in six months, I recommend that this service study be voided, and the developer be required to request service again.

Sincerely,

Tyler N. Hendrickson, P.E.

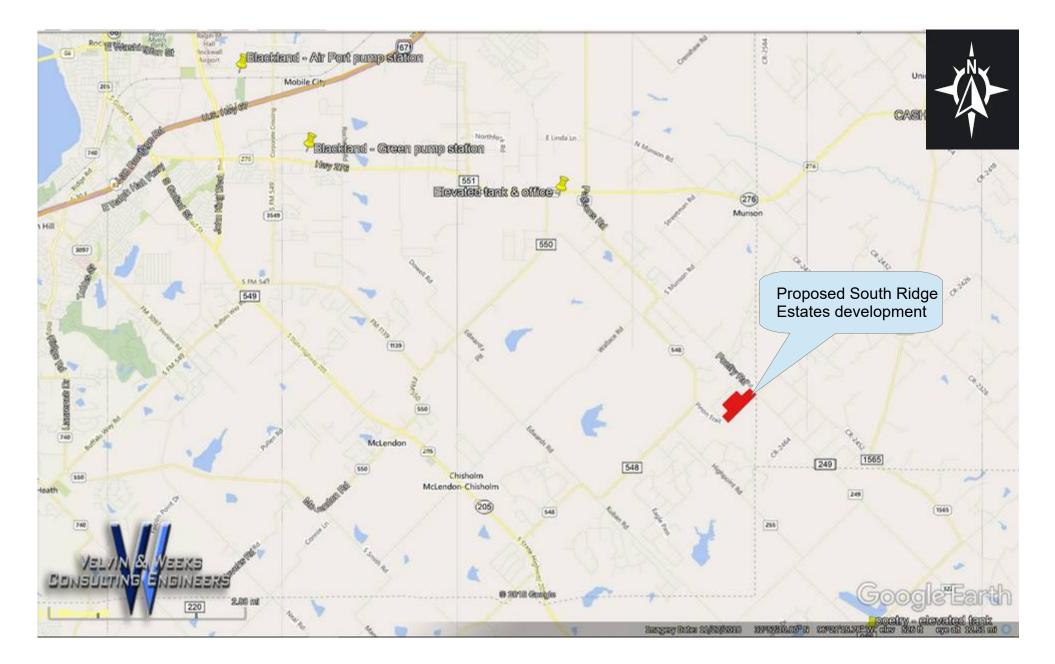


Plate 1 – vicinity map



Plate 2 – vicinity map

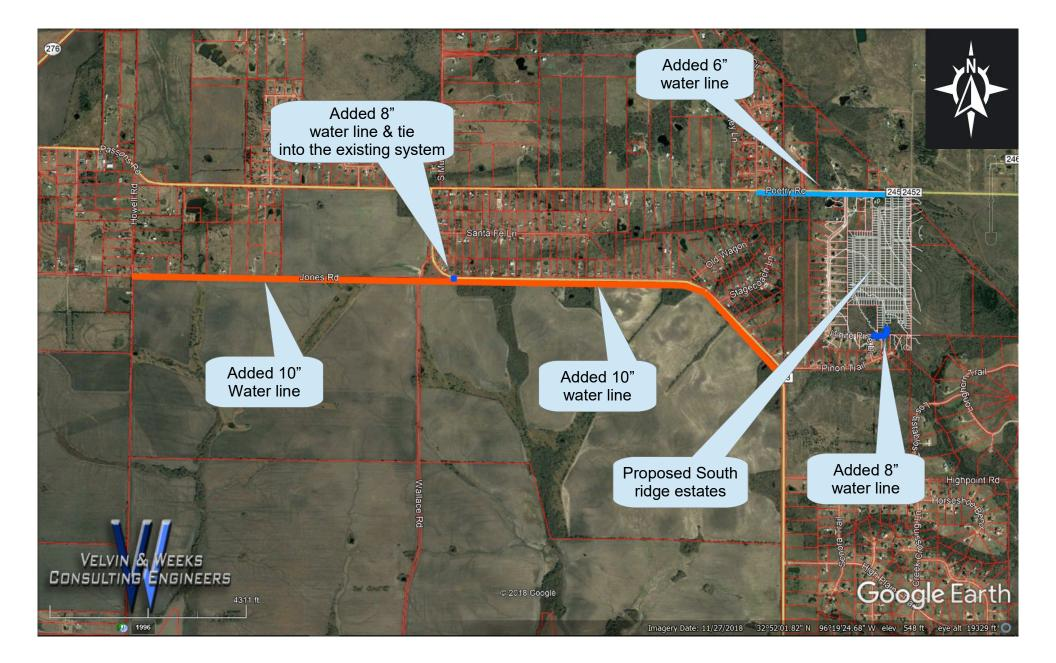


Plate 3 – Recommended water line improvements

## TABLE 1 – OPINION OF PROBABLE COST OF RECOMMENDED OFF-SITE IMPROVEMENTS

	<u>estima</u>	ted	<u>estimated</u>	
Jones and FM 548 distribution line improvements	quanti	ties	price	estimated total
10" C900 distribution line –	16,800	LF	\$30	\$504,000
8" C900 distribution line –	700	LF	\$15	\$10,500
Driveway bores for 8" water line –	0	LF	\$60	\$0
bore & steel encasement for 10" water line – 2 @ 80' each –	160	LF	\$150	\$24,000
bore & steel encasement for 8" water line – 1 @ 80' each –	80	LF	\$100	\$8,000
Open-cut steel encasement for creek crossing for 10" water line -	350	LF	\$80	\$28,000
Open-cut steel encasement for creek crossing for 8" water line -	100	LF	\$60	\$6,000
10" gate valves -	5	EA	\$2,500	\$12,500
8" gate valves -	1	EA	\$1,000	\$1,000
Air-release valves & vaults -	5	ΕA	\$5,000	\$25,000
Tie-ins -	4	EA	\$4,000	\$16,000
fire hydrant & isolation valve -	10	EA	\$4,500	\$45,000

total estimated construction cost -\$680,000

	estima	ated	<u>estimated</u>	
Poetry Road distribution line improvements	quanti	ties	price	estimated total
6" C900 distribution line –	3,600	LF	\$15	\$54,000
Driveway bores for 6" water line –	125	LF	\$50	\$6,250
bore & steel encasement for 6" water line – 1 @ 80' each –	80	LF	\$120	\$9,600
Open-cut steel encasement for road crossing for 6" water line -	160	LF	\$60	\$9,600
Open-cut steel encasement for creek crossing for 6" water line -	100	EA	\$60	\$6,000
6" gate valves -	5	EA	\$1,000	\$5,000
Air-release valves & vaults -	2	EA	\$5,000	\$10,000
Tie-ins -	4	EA	\$4,000	\$16,000
fire hydrant & isolation valve -	5	EA	\$4,500	\$22,500
tot	ai estima	ted con	struction cost -	\$138,950
fire hydrant & isolation valve -	5	EA	ŧ )	+

total estimated construction cost -	\$818,950
estimated engineering -	\$81,895

- a engineering \$81,895 Observation \$32,758 Contingency \$81,895
- preliminary estimated total project cost \$1,015,498

#### **TABLE 2 - BLACKLAND WSC, EQUIVALENT FACILITY CAPACITIES**

EXISTING CONNECTIONS = Air Port Pressure Plane	130						
	actual capacity	TCEQ criteria	maximum equivalent <u>capacity</u>	threshold planning equivalent_ <u>capacity</u>	required minimum facility capacity based on <u>existing connections</u>	percentage of used capacity	allowable additional <u>connections</u>
Supply capacity - current	139 Gpm (5)	0.6 gpm/conn (1)	231	197	- 78 gpm	56%	101
Booster pump capacity	400 Gpm (6)	2 gpm/conn (2)	200	170	260 gpm	65%	70
Pressure tank capacity	3,000 gals (7)	20 gals/conn (3)	150	128	2,600 gals	87%	20
Total storage capacity	45,000 gals (8)	200 gals/conn (4)	225	191	26,000 gals	58%	95

Note #1 - This is a standard TCEQ capacity requirement, based on 0.6 gpm per connection.

Note #2 - This is a standard TCEQ capacity requirement when the total pumping capacity is less than 1,000 gpm.

Note #3 - This is a standard TCEQ capacity requirement, based on 20 gallons of pressure tank capacity.

Note #4 - This is a standard TCEQ capacity requirement, based on 200 gallons of total ground storage tank capacity.

Note #5 – Supply capacity is based on the current Rockwall contract. For the Air Port pump station the maximum instantaneous flow rate is 0.2 MGD, which is equivalent to 139 gallons per minute. The agreement also limits the number of connections to 124 on the Air Port pressure plane.

Note #6 – There are two 400 gpm booster pumps at the Air Port pump station. Since the total capacity is less then 1,000 gpm the both booster pump are counted and the criteria is 2 gpm per connection.

Note #7 - The pressure tank capacity is based on the 3,000 gallon tank size.

Note #8 - The total storage capacity is the ground storage capacity of one 45,000 gallon ground storage tank.

#### EXISTING CONNECTIONS =

**Green Pressure Plane** 

	actual capacity	TCEQ criteria	maximum equivalent <u>capacity</u>	threshold planning equivalent_ <u>capacity</u>	required minimum facility capacity based on <u>existing connections</u>	percentage of <u>used capacity</u>	allowable additional <u>connections</u>
Supply capacity - current	1,111 gpm (4)	0.6 gpm/conn (1)	1,852	1,574	909 gpm	82%	337
Booster pump capacity	2,080 gpm (5)	0.75 gpm/conn (2)	2,773	2,357	1,136 gpm	55%	1,258
Elevated storage capacity	500,000 gals (6)	100 gals/conn (3)	5,000	4,250	151,500 gals	30%	3,485
Ground storage capacity	780,000 gals (7)	100 gals/conn (3)	7,800	6,630	151,500 gals	19%	6,285
Total storage capacity	1,280,000 gals (8)	200 gals/conn (3)	6,400	5,440	303,000 gals	24%	4,885

Note #1 - This is a standard TCEQ capacity requirement, based on 0.6 gpm per connection.

1.515

Note #2 - This is a standard TCEQ capacity requirement, based on 125% of the peak daily requirement, with the largest pump out of service.

Note #3 - This is a standard TCEQ capacity requirement, based on 100 gallons of elevated storage, or 200 gallons of total storage.

Note #4 – Supply capacity is based on the current Rockwall contract. For the Green pump station the maximum instantaneous flow rate is 1.6 MGD, which is equivalent to 1,111 gallons per minute. The agreement also limits the number of connections to 1,495 on the Green pressure plane.

Note #5 – There are three 1,040 gpm booster pumps at the Green pump station. The second pump at each of these sites is not counted toward the TCEQ capacity. Note #6 - The elevated storage capacity is based on the total of the 500,000 gallon tank located at the office.

Note #7 - The ground storage capacity is based on the total of the capacities of the 500,000 and 280,000 gallon tank located at the Green pump station.

Note #8 - The total storage capacity is a total of the total ground storage and the total elevated storage capacities.

#### TABLE 3 – EQUIVALENT FACILITY CAPACITIES WITH EXISTING CONNECTIONS AND FULL DEVELOPMENT OF THE POETRY ROAD SUBDIVISION

1,900

EXISTING CONNECTIONS plus 385 connections for the Poetry Road development =

Green Pressure Plane			maximum equivalent	threshold planning equivalent	required minimum facility capacity based on	percentage of	allowable additional
	actual capacity	TCEQ criteria	capacity	capacity	existing connections	used capacity	connections
Supply capacity - current	1,111 gpm (4)	0.6 gpm/conn (1)	1,852	1,574	1,140 gpm	103%	-48
Booster pump capacity	2,080 gpm (5)	0.75 gpm/conn (2)	2,773	2,357	1,425 gpm	69%	873
Elevated storage capacity	500,000 gals (6)	100 gals/conn (3)	5,000	4,250	190,000 gals	38%	3,100
Ground storage capacity	780,000 gals (7)	100 gals/conn (3)	7,800	6,630	190,000 gals	24%	5,900
Total storage capacity	1,280,000 gals (8)	200 gals/conn (3)	6,400	5,440	380,000 gals	30%	4,500

Note #1 - This is a standard TCEQ capacity requirement, based on 0.6 gpm per connection.

Note #2 - This is a standard TCEQ capacity requirement, based on 125% of the peak daily requirement, with the largest pump out of service.

Note #3 - This is a standard TCEQ capacity requirement, based on 100 gallons of elevated storage, or 200 gallons of total storage.

Note #4 – Supply capacity is based on the current Rockwall contract. For the Green pump station the maximum instantaneous flow rate is 1.6 MGD, which is equivalent to 1,111 gallons per minute. The agreement also limits the number of connections to 1,495 on the Green pressure plane.

Note #5 – There are three 1,040 gpm booster pumps at the Green pump station. The second pump at each of these sites is not counted toward the TCEQ capacity. Note #6 - The elevated storage capacity is based on the total of the 500,000 gallon tank located at the office.

Note #7 - The ground storage capacity is based on the total of the capacities of the 500,000 and 280,000 gallon tank located at the Green pump station.

Note #8 - The total storage capacity is a total of the total ground storage and the total elevated storage capacities.



## CITY OF ROCKWALL PLANNING AND ZONING COMMISSION MEMORANDUM

PLANNING AND ZONING DEPARTMENT 385 S. GOLIAD STREET • ROCKWALL, TX 75087 PHONE: (972) 771-7745 • EMAIL: PLANNING@ROCKWALL.COM

TO:	Planning and Zoning Commission
FROM:	Henry Lee, Planner
DATE:	August 11, 2020
SUBJECT:	SP2020-013; Amended Building Elevations for 1410 S. Goliad Street

The applicant, Lee Hoffman of Camp Constriction Services, is requesting approval of an amended site plan for the purpose of expanding and remolding the exterior of the existing amenity center for the Pebblebrook Apartment Complex. The Pebblebrook Apartment Complex is a 164-unit apartment complex that was constructed in 1980, and is situated on an 11.579-acre parcel of land identified as Lot 1, Block A, Pebblebrook Addition. The subject property is also situated within the SH-205 Overlay (SH-205 OV) District, and is addressed as 1410 S. Goliad Street.

Specifically, the applicant is proposing to paint the brick on the existing building grey (*i.e. Uncertain Gray*). The existing entryway will be replaced with a window surrounded with six (6) inch *Iron Gray* HardieBoard horizontal siding. The proposed addition to the building will be faced in Lueder Limestone. This addition will include a single pitch roof, at a 3:12 roof pitch, and be constructed using a standing seam metal colored *Charcoal Gray*. The addition will also incorporate a custom steal canopy in the same charcoal gray, and have a chimney clad in Lueder Limestone finished with a standing seam metal cap matching the single pitch roof. A switch back ADA ramp will be provided in the front of the structure leading up to the new entrance. This ramp will utilize brick painted in the same *Uncertain Gray* as what is proposed for the existing building.

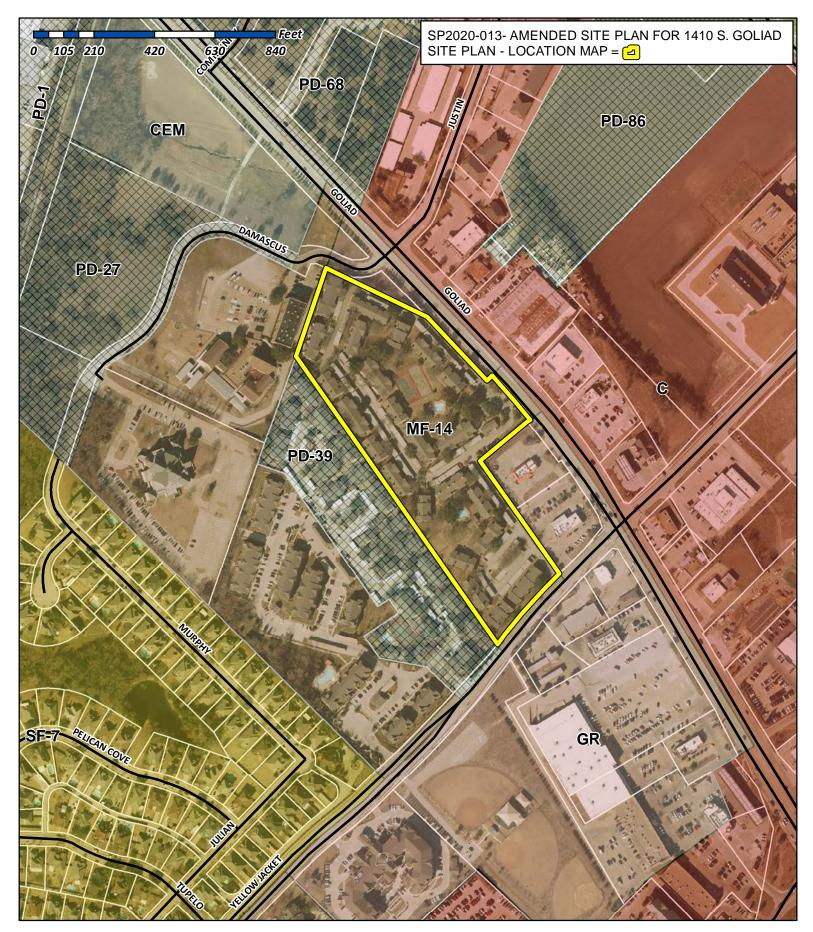
The applicant's proposed scope of work is mostly in compliance with the Unified Development Code (UDC) -- meeting both the general requirements set forth by the UDC and the SH-205 Overlay District (SH-205 OV) --; however, staff has identified one (1) exception to the requirements of the UDC, which will require an exception:

 <u>Roof Design Standards</u>. The proposed roof indicates a roof pitch of 3:12. The minimum roof pitch required by the General Commercial District Standards contained in Article 05, District Development Standards, of the Unified Development Code (UDC) is 6:12. This will require the approval of an exception by the Planning and Zoning Commission [Subsection 04.01. (A)(1); Art. 05, UDC].

According to Subsection 09.01, *Exceptions to the General Standards*, "...an applicant may request the Planning and Zoning Commission grant an exception to the provisions contained in the Unified Development Code (UDC) where unique or extraordinary conditions exist or where strict adherence to the technical requirements of the Unified Development Code (UDC) would create an undue hardship." In this case, the applicant appears to be trying to tie the architecture of the existing building into a more modern architecture. To request an exception, the UDC goes on to require that a minimum of two (2) compensatory measures be provided for each exception requested. The purpose of the compensatory measures is to try to directly off-set the impact of requested exception. In response to this requirement, the applicant is proposing to [1] upgrade the existing building's materials to bring it better into conformance with the SH-205 Overlay (SH-205 OV) District requirements, and [2] add three (3), four (4) inch caliper Cedar Elm trees on the site. Based on the scale of the proposed project, these compensatory measures do appear to off-set the requested exception to the minimum roof pitch requirements; however, the approval of exceptions are a discretionary decision for the Planning and Zoning Commission. On July 28, 2020, the Architectural Review Board (ARB) reviewed the proposed changes to the existing amenities center and voted 4-0 to recommend approval of the proposed changes, with Board Members Meyrat, Neill, and Johnson absent. Should the Planning and Zoning Commission have any questions concerning this request, staff will be available at the <u>August 11, 2020</u> Planning and Zoning Commission meeting.

	DEVELOPMENT APPLICATION City of Rockwall Planning and Zoning Department 385 S. Goliad Street Rockwall, Texas 75087		STAFF USE ONLY         PLANNING & ZONING CASE NO.         NOTE:         THE APPLICATION IS NOT CONSIDERED ACCEPTED BY THE         CITY UNTIL THE PLANNING DIRECTOR AND CITY ENGINEER HAVE         SIGNED BELOW.         DIRECTOR OF PLANNING:         CITY ENGINEER:
Please check the app	ropriate box below to indicate the type of develop	oment req	uest [SELECT ONLY ONE BOX]:
<ul> <li>[] Preliminary Plat</li> <li>[] Final Plat (\$300.</li> <li>[] Replat (\$300.00</li> <li>[] Amending or Mi</li> <li>[] Plat Reinstatement</li> <li>Site Plan Applicatio</li> <li>[] Site Plan (\$250.00</li> </ul>	00.00 + \$15.00 Acre) <sup>1</sup> (\$200.00 + \$15.00 Acre) <sup>1</sup> 00 + \$20.00 Acre) <sup>1</sup> + \$20.00 Acre) <sup>1</sup> inor Plat (\$150.00) ent Request (\$100.00)	[ ] Zon [ ] Spe [ ] PD <b>Other A</b> [ ] Tree [ ] Var <b>Notes:</b> <sup>1</sup> : In dete	Application Fees: ing Change (\$200.00 + \$15.00 Acre) <sup>1</sup> cific Use Permit (\$200.00 + \$15.00 Acre) <sup>1</sup> Development Plans (\$200.00 + \$15.00 Acre) <sup>1</sup> Application Fees: e Removal (\$75.00) iance Request (\$100.00) ermining the fee, please use the exact acreage when multiplying by the amount. For requests on less than one acre, round up to one (1) acre.
	RMATION [PLEASE PRINT]		
Address Subdivision	1410 S. GOLZAD REBBLE BROOK	57.	ROCKWALL, TY 75087 Lot Block A
General Location	ON S. GOLIAD Between E.	YELL	WJACKET LN AND DAMASCUS RA
ZONING, SITE PLA		PRINT]	
Current Zoning	RESIDENTIL	Currer	It Use MULTI- FAMILY
Proposed Zoning	KESTDENTIL	Propose	
Acreage	Lots [Current]	207	73 Lots [Proposed] Z0773
[ ] <u>SITE PLANS AND P</u> process, and failure	, LATS: By checking this box you acknowledge that due to the to address any of staff's comments by the date provided on th	e passage oj he Developn	f <u>HB3167</u> the City no longer has flexibility with regard to its approval
OWNER/APPLICA	NT/AGENT INFORMATION [PLEASE PRINT/CHE	CK THE PRI	MARY CONTACT/ORIGINAL SIGNATURES ARE REQUIRED]
[ ] Owner Contact Person Address	WDC PEBBLE BROOM APARTMAN YAO WANG 8750 N. CENTRAL GYPRESENAT SULTE 1010	_ Ado	dress 5243 BEARCREEK CT.
City, State & Zip Phone	PALLAS, TX 75231	Lity, State a	I TRUENG, TX 75061
E-Mail	WANG @ Valiantenterprises.	6000 E-	Mail LHOFFMAN @ CAMPONSTRUCTED, COM
NOTARY VERIFICA Before me, the undersigne		1	▲ [Owner] the undersigned, who stated the information on
cover the cost of this applic that the City of Rockwall ( permitted to reproduce any information."	cation, has been paid to the City of Rockwall on this the i.e. "City") is authorized and permitted to provide informatio y copyrighted information submitted in conjunction with this o	_ day of	prein is true and correct; and the application fee of $\frac{100}{200}$ , to 100, 20 20. By signing this application, I agree I within this application to the public. The City is also authorized and if such reproduction is associated on the response to a request for public 100, $100$ ,
Given under my hand and s	seal of office on this the 1 4 day of	_, 20 <u>2</u> 7	Notary ID #131817532 My Commission Expires December 5, 2022
Notary Public in and	Owner's Signature		My Commission Expires 12-05-2022

DEVELOPMENT APPLICATION . CITY OF ROCKWALL . 38 SOUTH GOLIAD STREET . ROCKWALL, TX 75087 . [P] (972) 771-7745 . [F] (972) 771-7727

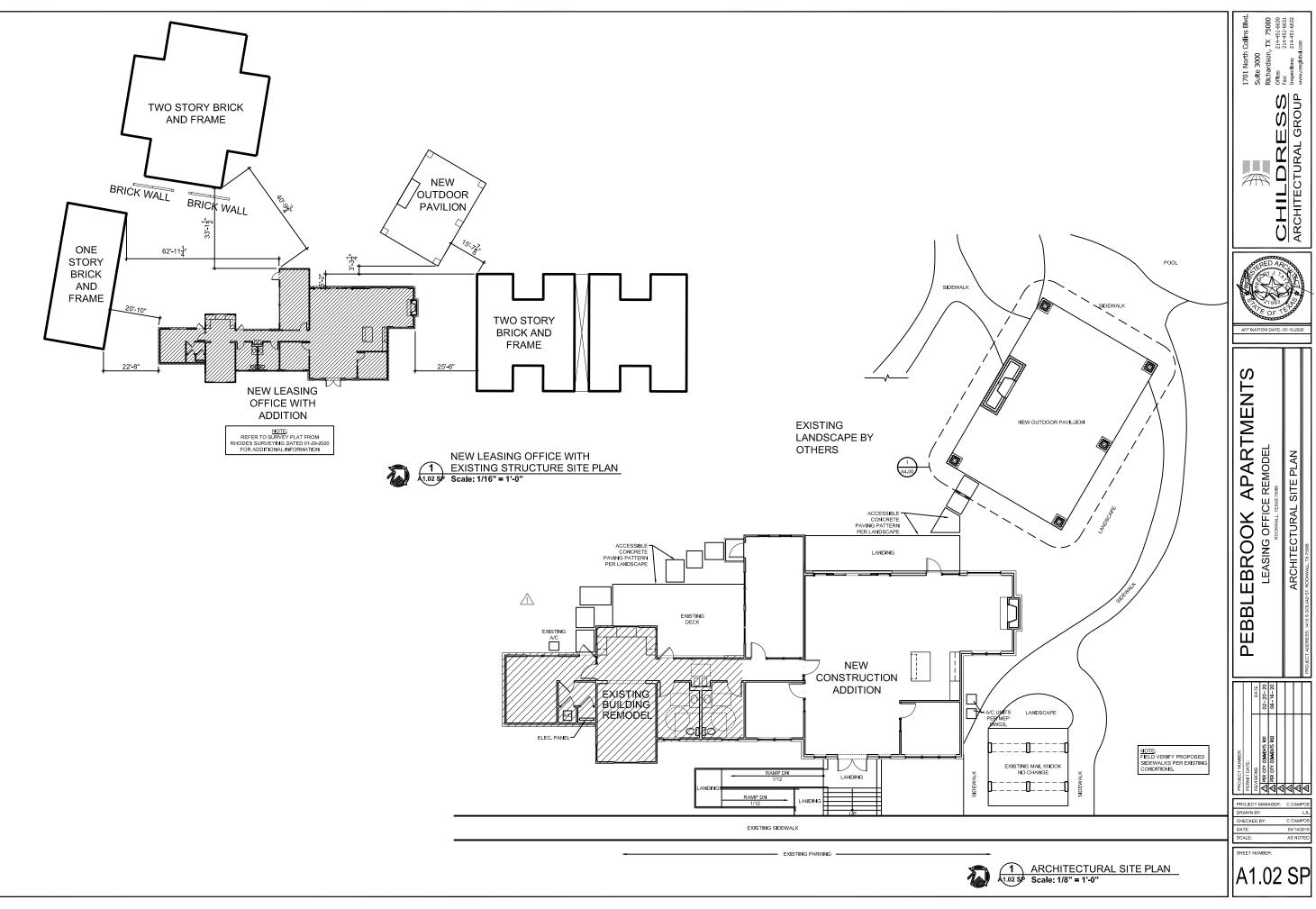


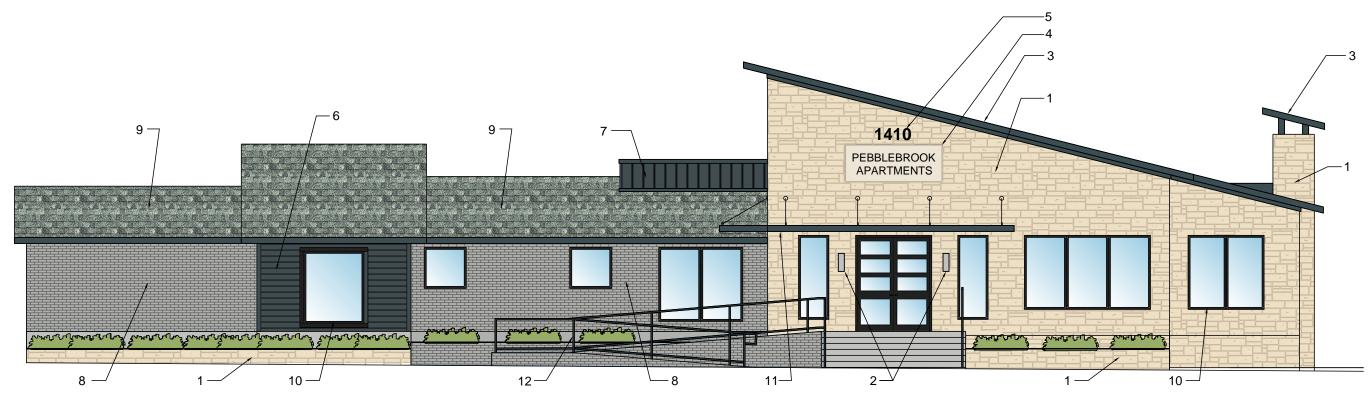


# City of Rockwall Planning & Zoning Department 385 S. Goliad Street

Planning & Zoning Departme 385 S. Goliad Street Rockwall, Texas 75032 (P): (972) 771-7745 (W): www.rockwall.com The City of Rockwall GIS maps are continually under development and therefore subject to change without notice. While we endeavor to provide timely and accurate information, we make no guarantees. The City of Rockwall makes no warranty, express or implied, including warranties of merchantability and fitness for a particular purpose. Use of the information is the sole responsibility of the user.









LUEDER LIMESTONE SONOMA WHITE



2 OUTDOOR WALL SCONCE 20033LEDMG-SAT/FST BAYSIDE



3 STANDING SEAM METAL ROOF MBCI SIGNATURE 200 CHARCOAL GRAY COLOR



5 SIGN: MODERN HOUSE NUMBERS 12" AUSTIN MATTE BLACK OFF SET NUMBER ON LIMESTONE WALL



6 JAMES HARDIE 6" HARDIE PLANK CEDARMILL HORIZONTAL SIDING, IRON GRAY



JAMES HARDIE BOARD AND BATTEN @ 12" VERTICAL SIDING, IRON GRAY (ALL VERTICAL SIDING)



8 EXISTING AND NEW PAINTED BRICK, SW 6234 UNCERTAIN GRAY (FIELD VERIFY COLOR)



9 EXISTING COMPOSITE SHINGLE, GRAY



10 ALUMINUM THERMALLY BROKEN INSULATED GLASS W/ LOW-E WINDOWS, DARK BRONZE ANODIZED, REFER TO ENERGY REPORT FOR U-VALUE

### 11 CUSTOM STEEL CANOPY, ALL PAINTED CHARCOAL GRAY COLOR SAME AS STANDING SEAM METAL ROOF

12 1 1/2" STEEL TUBE HANDRAIL PAINTED IN CHARCOAL GRAY COLOR

FRONT ELEVATION SCALE:  $\frac{1}{8}$ " = 1'-0"

### APPLICANT INFORMATION

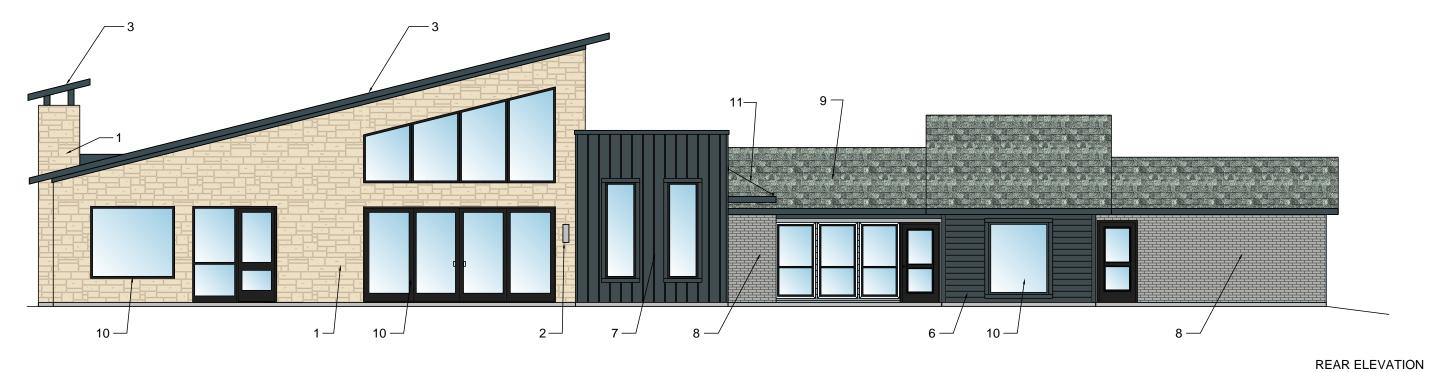
LEE HOFFMAN CAMP CONSTRUCTION SERVICES 5243 BEAR CREEK COURT IRVING, TX 75061 #214-535-5845 LHOFFMAN@CAMPCONSTRUCTION.COM

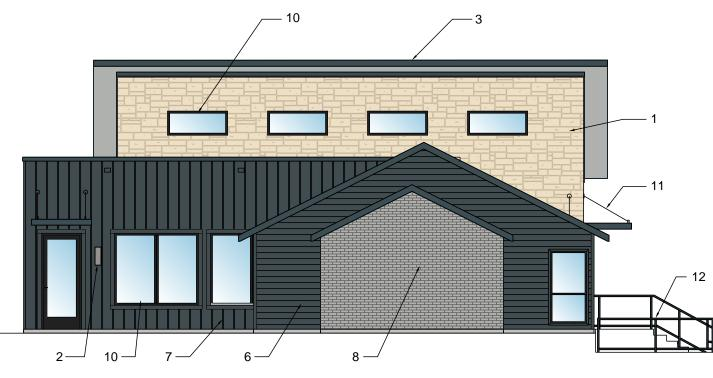
#### **OWNER REP. INFORMATION**

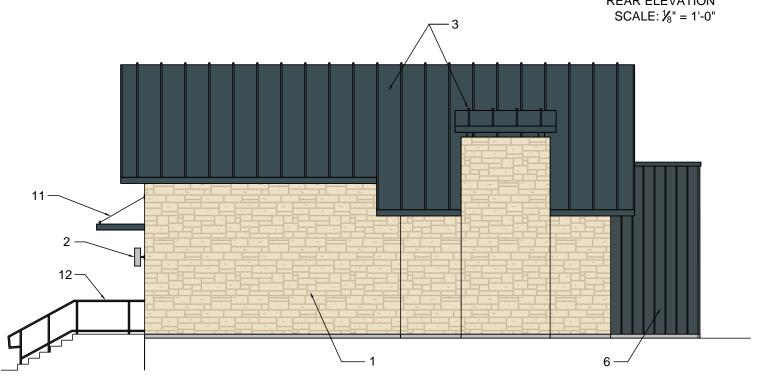
YAO WANG VALIANT ENTERPRISES 8750 N CENTRAL EXPY. SUITE 1010 DALLAS, TX 75231 #214-522-1310 YWANG@VALIANTENTERPRISES.COM

### PEBBLEBROOK APARTMENTS LEASING OFFICE REMODEL

BLD2019-2886







LEFT ELEVATION SCALE: 1/8" = 1'-0"

RIGHT ELEVATION SCALE:  $\frac{1}{8}$ " = 1'-0"

## APPLICANT INFORMATION

LEE HOFFMAN CAMP CONSTRUCTION SERVICES 5243 BEAR CREEK COURT IRVING, TX 75061 #214-535-5845 LHOFFMAN@CAMPCONSTRUCTION.COM

## OWNER REP. INFORMATION

YAO WANG VALIANT ENTERPRISES 8750 N CENTRAL EXPY. SUITE 1010 DALLAS, TX 75231 #214-522-1310 YWANG@VALIANTENTERPRISES.COM

PEBBLEBROOK APARTMENTS LEASING OFFICE REMODEL BLD2019-2886



## CITY OF ROCKWALL PLANNING AND ZONING COMMISSION MEMORANDUM

PLANNING AND ZONING DEPARTMENT 385 S. GOLIAD STREET • ROCKWALL, TX 75087 PHONE: (972) 771-7745 • EMAIL: PLANNING@ROCKWALL.COM

TO:	Planning and Zoning Commission
FROM:	Henry Lee, Planner
DATE:	August 11, 2020
SUBJECT:	SP2020-015; Incidental Display for One-Stop

The applicant, Nate Colbert on behalf of Proton PRC LTD, is requesting approval of an amended site plan to incorporate incidental display in conjunction with an existing retail store with gasoline sales. The One-Stop is located on a 0.483-acre parcel of land identified as a portion of Lot 1 of the Stonebridge Center, Phase 1 Addition. The property is zoned General Retail (GR) District, and is situated within the SH-66 Overlay (SH-66 OV) District. The site currently includes ~10,375.00 SF of parking, ~1,824.00 SF gas canopy, and a ~ 2,187.50 SF convenience store.

Staff was referred this case through the Neighborhood Improvement Services (NIS) Department after it was discovered that the applicant had been doing outside sales and display without seeking the proper approvals. Based on this, Planning and Zoning Department staff informed the applicant that the approved site plan would need to be updated to delineate the outside sales and display area. Staff also indicated to the applicant what the requirements for outside sales and display land use were per the Unified Development Code (UDC). The applicant then asked if they could continue the outside sales and display while the amended site plan was being reviewed. Staff informed the applicant that they could apply for a special event permit, which would be valid for two (2) weeks. The applicant applied for this permit on July 2, 2020, and was issued a special event permit starting on July 2, 2020 and expiring on July 15, 2020. After the special event permit expired, it was brought to staff's attention that the applicant continued the outside sales and display in violation of the UDC.

According to the site plan submitted by the applicant, two (2), 24-foot by 12-foot display areas for home/garden, seasonal plants, and fruits and vegetables will be located under the north side of the gas canopy. Also indicated on this site plan are three (3), four (4) foot by four (4) foot display areas located at each support under the gas canopy intended for water, ice, drinks, and snacks. The site plan also depicts three (3) display areas for home/garden, seasonal plants, and fruits and vegetables along the exterior of the existing building totaling 85-feet by two (2) feet. The total area of the proposed incidental display shown on the site plan is 792 SF.

According to the *Permissible Use Charts* contained in Article 04, *Permissible Uses*, of the Unified Development Code (UDC), the *incidental display* land use is permitted by right in a General Retail (GR) District; however, *incidental display* is subject to the following conditional land use standards:

- (1) Outdoor sales and displays are permitted only in areas designated on the site plan filed with the City.
- (2) Outdoor sales and display may not exceed five (5) percent of the adjacent building floor area (building area is defined as the entirely enclosed portion of the primary building).
- (3) Outdoor sales and display may occupy up to 30% of a covered sidewalk that is located within 20-feet of the building. Such display shall not impede pedestrian use of the sidewalk and at least a five (5) foot passable distance shall be maintained.
- (4) Any outside sales and display not located on a covered sidewalk must be screened from view of adjacent roadways, public areas and adjacent properties.
- (5) Any outside sales and display not located on a covered sidewalk must be located immediately adjacent to or connected to the primary structure.
- (6) No outdoor sales and display may be located in any portion of a parking lot.

In addition, outdoor sales and displays are permitted only in areas designated on a site plan. Based on the site plan submitted by the applicant, staff has identified the following exceptions to the Unified Development Code (UDC):

- (1) The proposed display exceeds five (5) percent of the adjacent building floor area. By right the applicant is allowed 109.4 SF of incidental display; however, the applicant's request exceeds this by 682.5 SF (*i.e. a total of 792 SF is proposed*). This will require approval of an exception by the Planning and Zoning Commission [*Subsection 02.03. F(4)(b), Art. 04, UDC*].
- (2) The proposed display does not allow five (5) feet of passible distance on the sidewalk adjacent to the building. The area occupied by *Section F* on the site plan prohibits five (5) feet of passible distance on the sidewalk. This will require approval of an exception by the Planning and Zoning Commission [*Subsection 02.03. F(4)(c), Art. 04, UDC*].
- (3) The proposed display is not located under a covered walkway and must be screened from view of adjacent roadways, public areas, and adjacent properties. *Sections A, B, G,* and portions of *F* are not located under a covered walkway with no indication of screening. This will require approval of an exception by the Planning and Zoning Commission [*Subsection 02.03. F(4)(d), Art. 04, UDC*].
- (4) The proposed display is not located under a covered walkway and is not adjacent to the building. Sections A, B, and G are not located adjacent to the building and Sections A, B, G, and portions of F are not located under a covered sidewalk. This will require approval of an exception by the Planning and Zoning Commission [Subsection 02.03. F(4)(e), Art. 04, UDC].
- (5) The proposed display is located on a portion of the parking lot. *Sections A, B,* and *G* are located in the parking lot. This will require approval of an exception by the Planning and Zoning Commission [*Subsection 02.03. F(4)(f), Art. 04, UDC*].

Based on this submittal there are five (5) identified exceptions from the UDC. According to Subsection 09.01, *Exceptions to the General Standards*, "...an applicant may request the Planning and Zoning Commission grant an exception to the provisions contained in the Unified Development Code (UDC) where unique or extraordinary conditions exist or where strict adherence to the technical requirements of the Unified Development Code (UDC) would create an undue hardship." In this case the applicant's request does not meet any of the Unified Development Code's incidental display standards. To request an exception, the UDC goes on to require that a minimum of two (2) compensatory measures be provided for each exception requested. The purpose of the compensatory measures is to try to directly off-set the impact of requested exception. The applicant's request <u>does not</u> meet the conditional use standards nor are any compensatory measures being provided to facilitate the requested variances. Staff made these comments to the applicant; however, the applicant did not respond with any changes to staff's comments. With this being said the request of the exceptions are a discretionary matter for the Planning and Zoning Commission. Staff should note that all of the exceptions will require a <sup>3</sup>/<sub>4</sub>-majority vote for approval. Should the Planning and Zoning Commission have any questions concerning this request, staff will be available at the <u>August 11, 2020</u> Planning and Zoning Commission meeting.

	<b>DEVELOPMENT APPLIC</b> City of Rockwall Planning and Zoning Departme 385 S. Goliad Street	ATION PLAN NOT CITY SIGN	FF USE ONLY NNING & ZONING CASE NO. SP2020 - 015 E: THE APPLICATION IS NOT CONSIDERED ACCEPTED BY THE UNTIL THE PLANNING DIRECTOR AND CITY ENGINEER HAVE IED BELOW. ECTOR OF PLANNING:
	Rockwall, Texas 75087	СІТҮ	ENGINEER:
Please check the app	ropriate box below to indicate the type of de	velopment request	SELECT ONLY ONE BOX1:
Platting Application [] Master Plat (\$10 [] Preliminary Plat [] Final Plat (\$300.0) [] Replat (\$300.00 [] Amending or Mi [] Plat Reinstatem Site Plan Applicatio [] Site Plan (\$250.0 [√] Amended Site Plan	n Fees: D0.00 + \$15.00 Acre) <sup>1</sup> (\$200.00 + \$15.00 Acre) <sup>1</sup> 00 + \$20.00 Acre) <sup>1</sup> + \$20.00 Acre) <sup>1</sup> nor Plat (\$150.00) ent Request (\$100.00)	Zoning Applia [ ] Zoning Ch [ ] Specific U [ ] PD Develo Other Applico [ ] Tree Rema [ ] Variance f Notes: <sup>1</sup> : In determining per acre amount	cation Fees: ange (\$200.00 + \$15.00 Acre) <sup>1</sup> se Permit (\$200.00 + \$15.00 Acre) <sup>1</sup> opment Plans (\$200.00 + \$15.00 Acre) <sup>1</sup> ation Fees: oval (\$75.00) Request (\$100.00) g the fee, please use the exact acreage when multiplying by the t. For requests on less than one acre, round up to one (1) acre.
Subdivision	STONEBRIDGE CENTER AH 1, 40		Lot Block
General Location	CORNER OF LAKESHORE DE /	HWY 66	
ZONING, SITE PLA	AN AND PLATTING INFORMATION [PLE		
Current Zoning	GENERAL DETAIL	Current Use	1 - LONVENIENCE SIGHE
Proposed Zoning	GENERAL PETAL	Proposed Use	
Acreage	.483 Lots [Current	:]	Lots [Proposed]
[ ] <u>SITE PLANS AND P</u> process, <sup>*</sup> and failure	<b>LATS:</b> By checking this box you acknowledge that due to address any of staff's comments by the date provided	to the passage of <u>HB310</u> I on the Development Ca	57 the City no longer has flexibility with regard to its approval lendar will result in the denial of your case.
	NT/AGENT INFORMATION [PLEASE PRINT	CHECK THE PRIMARY C	CONTACT/ORIGINAL SIGNATURES ARE REQUIRED]
[🖌] Owner	NATE COBERT	[ ] Applicant	
Contact Person	NATE COREFT	Contact Person	
Address	715 W RUSK	Address	

City, State & Zip	ROCKWAN TX 75087	City, State & Zip	
Phone	214-304-0623	Phone	
E-Mail	COLBERT ILECO @ GMAIL. COM	E-Mail	

Before me, the undersigned authority, on this day personally appeared NATE Colbert [Owner] the undersigned, who stated the information on this application to be true and certified the following:

"I hereby certify that I am the owner for the purpose of this application; all information submitted herein is tru	ie and correct; and the application fee of \$, to
cover the cost of this application, has been paid to the City of Rockwall on this the day of	, 20 By signing this application, I agree
that the City of Rockwall (i.e. "City") is authorized and permitted to provide information contained within the	his application to the public. The City is also authorized and
permitted to reproduce any copyrighted information submitted in conjunction with this application, if such reprint information."	oroduction www.ociated.ooreptatweevenfor public
Given under my hand and seal of office on this the $24^{\text{th}}$ day of $\overline{\text{Juve}}$ , 20,20.	Notary Public, State of Yexas ID # 1171985-7 My Comm. Expires 08-09-2020
Owner's Signature N · CMQ	
Notary Public in and for the State of Texas	My Commission Expires 08-09-2020

DEVELOPMENT APPLICATION + CITY OF ROCKWALL + 385 SOUTH GOLIAD STREET + ROCKWALL, TX 75087 + [P] (972) 771-7745 + [F] (972) 771-7727

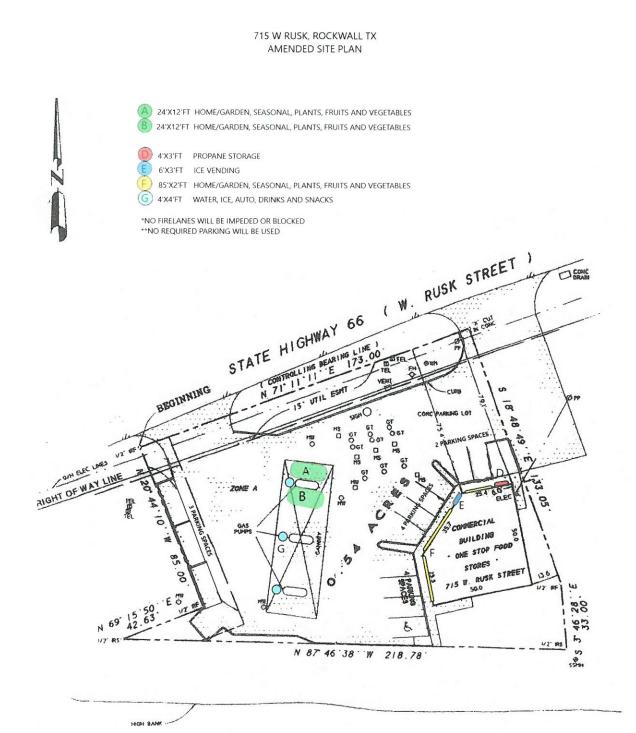




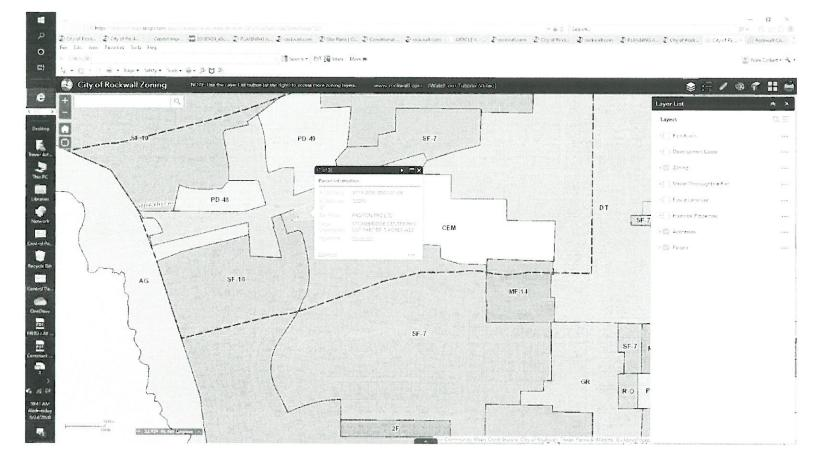
# City of Rockwall Planning & Zoning Department 385 S. Goliad Street

Planning & Zoning Departme 385 S. Goliad Street Rockwall, Texas 75032 (P): (972) 771-7745 (W): www.rockwall.com The City of Rockwall GIS maps are continually under development and therefore subject to change without notice. While we endeavor to provide timely and accurate information, we make no guarantees. The City of Rockwall makes no warranty, express or implied, including warranties of merchantability and fitness for a particular purpose. Use of the information is the sole responsibility of the user.





5.3



715 W RUSK ROCKWAN TX 75087 RCAD 3119-0000-0001-01-0R RCAC PROP 32079