#### AGENDA PLANNING AND ZONING COMMISSION WORK SESSION City Hall, 385 South Goliad, Rockwall, Texas Council Chambers April 30, 2019 6:00 P.M.

#### CALL TO ORDER

#### **CONSENT AGENDA**

1. Approval of Minutes for the *March 26, 2019* Planning and Zoning Commission meeting.

#### 2. P2019-018 (Korey)

Consider a request by Bill Bricker of Columbia Development Company, LLC for the approval of a replat for the Park Place West, Phase III Addition containing 85 single-family lots on a 24.439-acre tract of land being located in the R. Ballard Survey, Abstract No. 29, City of Rockwall, Rockwall County, Texas, zoned Planned Development District 59 (PD-59) for Single-Family 7 (SF-7) District land uses, generally located at the terminus of Park Place Boulevard, and take any action necessary.

#### 3. P2019-019 (David)

Consider a request by Mike Samples for the approval of a final plat for Lot 11, Block A, 205 Business Park Addition being a 1.50-acre tract of land identified as Tract 2-16 of the J. R. Johnson Survey, Abstract No. 128, City of Rockwall, Rockwall County, Texas, zoned Heavy Commercial (HC) District, addressed as 125 National Drive, and take any action necessary.

#### 4. SP2019-008 (David)

Consider a request by Ronny Klingbeil of RLK Engineering, Inc. on behalf of William Salee of Rockwall ISD for the approval of a site plan for a parking area adjacent to an existing public school on a 35.295-acre parcel of land identified as Lot 1, Block A, Rockwall High School Addition, City of Rockwall, Rockwall County, Texas, zoned Commercial (C) District, situated within the IH-30 Overlay (IH-30 OV) District, addressed as 901 W. Yellow Jacket Lane, and take any action necessary.

#### 5. SP2019-011 (David)

Consider a request by Phil Craddock of Craddock Architecture on behalf of the Michael Fisher of 1306 Summer Lee, LLC for the approval of an amended site plan for a medical office building on a 1.082-acre parcel of land identified as Lot 6, Block A, Temunovic Addition, City of Rockwall, Rockwall County, Texas, zoned Planned Development District 9 (PD-9) for General Retail (GR) District land uses, situated within the Scenic Overlay (SOV) District, addressed as 1306 Summer Lee Drive, and take any action necessary.

#### **APPOINTMENTS**

**6.** Appointment with Architectural Review Board representative to receive the Board's recommendations and comments for items on the agenda requiring architectural review.

#### PUBLIC HEARING ITEMS

#### 7. Z2019-005 (Ryan) [REQUEST TO WITHDRAW]

Hold a public hearing to discuss and consider a request by Kent Donahue of Donahue Development Corporation on behalf of the owner Rockwall Highgate LTD for the approval of a zoning change from an Agricultural (AG) District to a Planned Development District for Single Family 7 (SF-7) District land uses on a 264.510-acre tract of land identified as Tracts 17-13 [50.0-acres], 17-14 [26.452-acres], 17-15 [134.33-acres], 17-16 [43.6-acres], & 40-8 [8.79-acres] of the W. W. Ford Survey, Abstract No. 80, City of Rockwall, Rockwall County, Texas, zoned Agricultural (AG) District, located on the east side of SH-205 (S. Goliad Street) south of the intersection of SH-205 and FM-549, and take any action necessary.

#### ACTION ITEMS

#### 8. MIS2019-004 (Korey)

Discuss and consider a request by Lonnie and Amy Herbst for the approval of an exception to the minimum masonry requirements stipulated in Section 3.1, *General Residential District Standards*, of Article V, *District Development Standards*, of the Unified Development Code, for a 0.33-acre parcel of land identified as Lot 8,

Block A, Eagle Point Estates Addition, City of Rockwall, Rockwall County, Texas, zoned Single-Family 10 (SF-10) District, addressed as 1509 S. Alamo Drive, and take any action necessary.

#### 9. MIS2019-005 (David)

Discuss and consider a request by Michael Duval of G & A Consultants on behalf of John Delin of R. W. Ladera, LLC for the approval of an *Alternative Tree Mitigation Settlement Agreement* for a 28.011-acre parcel of land identified as a Tract 5 of the M. B. Jones Survey, Abstract No. 122, City of Rockwall, Rockwall County, Texas, zoned Planned Development District 85 (PD-85), situated within the 205 By-Pass Overlay (205 BY-OV) and the East SH-66 Overlay (E SH-66 OV) District, located at the northeast corner of the intersection of SH-66 and John King Boulevard, and take any action necessary.

#### DISCUSSION ITEMS

#### 10. Z2019-009 (David)

Hold a public hearing to discuss and consider a request by Chris Lam, PE of Lam Consulting Engineering on behalf of Price Pointer of TCB Construction Group, LLC for the approval of a Specific Use Permit (SUP) for a *restaurant less than 2,000 SF without a drive-through or drive-in* on a 0.23-acre parcel of land identified as Block 20B of the Amick Addition, City of Rockwall, Rockwall County, Texas, zoned Planned Development District 50 (PD-50) for Residential Office (RO) District land uses, situated within the North Goliad Corridor Overlay (NGC OV) District, addressed as 505 N. Goliad Street, and take any action necessary.

#### 11. Z2019-010 (Korey)

Hold a public hearing to discuss and consider a request by Dwayne Cain of EVSR (D), LLC for the approval of a Specific Use Permit (SUP) for a *guest quarters/secondary living unit* and *barn or agricultural accessory building* on a 10.61-acre portion of a larger 26.078-acre tract of land identified as Tract 2 & 2-4 of the W. M. Dalton Survey, Abstract No. 72, City of Rockwall, Rockwall County, Texas, zoned Agricultural (AG) District, addressed as 777 & 839 Cornelius Road, and take any action necessary.

#### 12. Z2019-011 (Korey)

Hold a public hearing to discuss and consider a request by Scott Lewis of RRDC, LTD for the approval of an amendment to Planned Development District 47 (PD-47) [*Ordinances 99-17 & 07-04*] being a 14.4715-acre tract of land identified as Tract 104 of the E. Teal Survey, Abstract No. 207 and Lot 1, Block A, First Christian Church, Disciples of Christ Addition, City of Rockwall, Rockwall County, Texas, zoned Planned Development District 47 (PD-47) for Single-Family 10 (SF-10) District land uses, situated within the Scenic Overlay (SOV) District, generally located at the northeast corner of the intersection of Ridge Road [*FM-740*] and White Road, and take any action necessary.

#### 13. P2019-017 (Korey)

Discuss and consider a request by Chase Finch of Corwin Engineering, Inc. on behalf of Suresh Shridharani of Harlan Properties, Inc. for the approval of a preliminary plat for the Emerson Farms Subdivision containing 107 single-family residential lots on a 138.756-acre tract of land identified as Tract 1 of the J. Lockhart Survey, Abstract No. 137, City of Rockwall, Rockwall County, Texas, zoned Planned Development District 76 (PD-76) for Single Family 1 (SF-1) District land uses, generally located on the east side of Dowell Road south of the intersection of SH-276 and Dowell Road, and take any action necessary.

#### 14. SP2019-009 (Korey)

Discuss and consider a request by Cari Foote of Cari Foote & Associates, PLLC for the approval of a site plan for an office building on a one (1) acre parcel of land identified as Lot 1, Block A, Isaac Pena Addition, City of Rockwall, Rockwall County, Texas, zoned Planned Development District 50 (PD-50) for Residential-Office (RO) District land uses, situated in the North Goliad Corridor Overlay (NGC OV) District, addressed as 925 N. Goliad Street, and take any action necessary.

#### 15. SP2019-012 (David)

Discuss and consider a request by Kyle McCullah of Callaway Architecture on behalf of Jason Lee of Lollicup USA, Inc. for the approval of an amended site plan for an existing manufacturing facility on a 34.23acre tract of land identified as Lot 2, Block A, Rockwall Technology Park, Phase 4 Addition, City of Rockwall, Rockwall County, Texas, zoned Light Industrial (LI) District, situated within the FM-549 Overlay (FM-549 OV) District, addressed as 3201 Capital Boulevard, and take any action necessary.

16. Director's Report of post Council meeting outcomes of Planning & Zoning cases (Ryan).

- ✓ P2019-010: Final Plat for Lot 1, Block A and Lot 1, Block B, Ladera Rockwall Addition [Approved]
- ✓ P2019-013: Replat for Lots 3, 4 & 5, Block A, Richard Harris Subdivision No. 3 Addition [*Approved*]

- ✓ P2019-016: Replat for Lot 2 of the Cain Properties #1 Addition [*Approved*]
- ✓ Z2019-005: Zoning Change (AG to PD) for Heritage Park [Postponed to May 20, 2019]
- ✓ Z2019-006: SUP for a Structure Exceeding 60-Feet in a Light Industrial (LI) District (1<sup>st</sup> Reading) [Approved]
- ✓ Z2019-007: SUP for Outdoor Commercial Amusement/Recreation (1<sup>st</sup> Reading) [Approved]
- ✓ Z2019-008: Amended PD Development Plan for Planned Development District 32 (PD-32) (1<sup>st</sup> Reading) [Approved]

#### ADJOURNMENT

This facility is wheelchair accessible and accessible parking spaces are available. Request for accommodations or interpretive services must be made 48 hours prior to this meeting. Please contact the City Secretary's Office at (972) 772-6406 for further information.

I, Laura Morales, Planning and Zoning Coordinator for the City of Rockwall, Texas, do hereby certify that this Agenda was posted at City Hall, in a place readily accessible to the general public at all times, on the 26<sup>th</sup> day of April 2019 at 5:00 p.m., and remained so posted for at least 72 continuous hours preceding the scheduled time of said meeting.

### AGENDA ARCHITECTURAL REVIEW BOARD MEETING City Hall, 385 South Goliad, Rockwall, Texas Council Chambers Conference Room April 30, 2019 5:00 PM

#### **CALL TO ORDER**

#### **CONSENT AGENDA**

#### 1. SP2019-008 (David)

Consider a request by Ronny Klingbeil of RLK Engineering, Inc. on behalf of William Salee of Rockwall ISD for the approval of a site plan for a parking area adjacent to an existing public school on a 35.295-acre parcel of land identified as Lot 1, Block A, Rockwall High School Addition, City of Rockwall, Rockwall County, Texas, zoned Commercial (C) District, situated within the IH-30 Overlay (IH-30 OV) District, addressed as 901 W. Yellow Jacket Lane, and take any action necessary.

#### 2. SP2019-009 (Korey)

Discuss and consider a request by Cari Foote of Cari Foote & Associates, PLLC for the approval of a site plan for an office building on a one (1) acre parcel of land identified as Lot 1, Block A, Isaac Pena Addition, City of Rockwall, Rockwall County, Texas, zoned Planned Development District 50 (PD-50) for Residential-Office (RO) District land uses, situated in the North Goliad Corridor Overlay (NGC OV) District, addressed as 925 N. Goliad Street, and take any action necessary.

#### 3. SP2019-011 (David)

Consider a request by Phil Craddock of Craddock Architecture on behalf of the Michael Fisher of 1306 Summer Lee, LLC for the approval of an amended site plan for a medical office building on a 1.082-acre parcel of land identified as Lot 6, Block A, Temunovic Addition, City of Rockwall, Rockwall County, Texas, zoned Planned Development District 9 (PD-9) for General Retail (GR) District land uses, situated within the Scenic Overlay (SOV) District, addressed as 1306 Summer Lee Drive, and take any action necessary.

#### ACTION ITEMS

#### 4. SP2019-012 (David)

Discuss and consider a request by Kyle McCullah of Callaway Architecture on behalf of Jason Lee of Lollicup USA, Inc. for the approval of an amended site plan for an existing manufacturing facility on a 34.23-acre tract of land identified as Lot 2, Block A, Rockwall Technology Park, Phase 4 Addition, City of Rockwall, Rockwall County, Texas, zoned Light Industrial (LI) District, situated within the FM-549 Overlay (FM-549 OV) District, addressed as 3201 Capital Boulevard, and take any action necessary.

#### ADJOURNMENT

This facility is wheelchair accessible and accessible parking spaces are available. Request for accommodations or interpretive services must be made 48 hours prior to this meeting. Please contact the City Secretary's Office at (972) 772-6406 for further information.

I, Laura Morales, Planning & Zoning Coordinator of the City of Rockwall, Texas, do hereby certify that this Agenda was posted at City Hall, in a place readily accessible to the general public at all times, on the 26<sup>th</sup> day of April 2019, by 5:00 p.m., and remained so posted for at least 72 continuous hours preceding the scheduled time of said meeting.

#### MINUTES PLANNING AND ZONING COMMISSION WORK SESSION City Hall, 385 South Goliad, Rockwall, Texas Council Chambers March 26, 2019 6:00 P.M.

#### I. CALL TO ORDER

Chairman Lyons called the meeting to order at 6:02 p.m. The Commissioners present at the meeting were, Jerry Welch, Mark Moeller, Tracey Logan, and John Womble. Absent from the meeting was Commissioner Eric Chodun and Annie Fishman. Staff members present were Planning Director, Ryan Miller, Planning Manager, David Gonzales, Senior Planer Korey Brooks, Planning Coordinator, Laura Morales, City Engineer, Amy Williams, Civil Engineers, Jeremy White and Sarah Hager.

#### II. CONSENT AGENDA

1. Approval of Minutes for the February 26, 2019 Planning and Zoning Commission meeting.

#### 2. P2019-006

Discuss and consider a request by Debora Allegranti of CBOCS Texas, LLC on behalf of Eric Borkenhagen of Kohls Illinois, Inc. for the approval of a replat for Lots 6 & 7, Market Center East Addition being a 9.012-acre tract of land identified as Lot 1, Market Center East Addition, City of Rockwall, Rockwall County, Texas, zoned Commercial (C) District, situated within the IH-30 Overlay (IH-30 OV) District, addressed as 823 & 845 E. IH-30, and take any action necessary.

#### 3. P2019-014

Discuss and consider a request by Mike Whittle and Randall Noe of Rockwall Rental Properties, LLC for the approval of a replat for Lots 16 & 17, Block 2, Alliance Addition, Phase 2 being a 0.98-acre tract of land identified as Lots 14 & 15, Block 2, Alliance Addition, Phase 2, City of Rockwall, Rockwall County, Texas, zoned Planned Development District 57 (PD-57) for Commercial (C) District land uses, addressed as 6520 & 6530 Alliance Addition, and take any action necessary.

#### 4. P2019-015

Discuss and consider a request by Matt Moore of Claymoore Engineering on behalf of Phil Wagner of the Rockwall Economic Development Corporation for the approval of a replat for Lot 4, Block E, Rockwall Technology Park Addition being a 3.634-acre parcel of land identified as Lot 1, Block E, Rockwall Technology Park Addition, City of Rockwall, Rockwall County, Texas, zoned Light Industrial (LI) District, situated within the FM-549 Overlay (FM-549 OV) District, located at the northwest corner of the intersection of Technology Way and Observation Trail, and take any action necessary.

# Commissioner Welch made a motion to approve the consent agenda. Commissioner Moeller seconded the motion which passed by a vote of 5-0 with Commissioners Chodun and Fishman absent.

#### III. APPOINTMENTS

5. Appointment with Architectural Review Board representative to receive the Board's recommendations and comments for items on the agenda requiring architectural review.

## Architectural Review representative, Julian Meyrat, gave a brief explanation concerning agenda items that were discussed at the Architectural Review Board meeting.

#### IV. ACTION ITEMS

#### 6. SP2017-025

Discuss and consider a request by Greg Wallis of Mershawn Architects on behalf of Doug Fox of Cornerstone Church for the approval of an amended site plan for a church on a six (6) acre parcel of land

identified as Tract 4-07 of the N. Butler Survey, Abstract No. 20, City of Rockwall, Rockwall County, Texas,
zoned Commercial (C) District, situated within the 205 By-Pass Overlay (205 BY-OV) District, addressed
as 1565 Airport Road, and take any action necessary.

68 Senior Planner, Korey Brooks, provided a brief explanation and background of the case. In August 69 2017, the applicant submitted a request for approval of a site plan for an approximately 21,600 70 square foot house of worship. While reviewing the proposed site plan, landscape plan, treescape 71 plan, photometric plan, and building elevations, staff notified the applicant of the variances 72 required to construct the building. At the time of this review, it appeared that the rear of the 73 building did not have a parapet wall providing screening from the mechanical equipment that was 74 thought to be mounted on the roof. In response to this, staff requested that the applicant provide 75 the height of the parapet wall, and indicate how the equipment would be screened. In addition, 76 staff requested that the applicant provide a dash line on the building elevations indicating where 77 the equipment would be located. The applicant submitted revised comments noting that the 78 rooftop units (RTU's) were to be screened utilizing a six foot tall masonry wall matching the 79 exterior materials used on the building: however, the applicant intended for the HVAC system to 80 be on the ground and screened by a six foot wing wall (despite indicating RTU's on the provided 81 comments as opposed to noting HVAC's). Staff was under the impression that the intent of the 82 applicant's comment was to provide a six foot tall masonry wall on the rear of the building where 83 there was no parapet wall. The revised building elevations depicted a sloped dash line on the east 84 and west building elevations, but did not indicate the provision of a parapet wall. At the time of 85 building permit, a comment was made indicating a need to show the parapet wall, but this was 86 never followed up on and a building permit was issued. Based on this issuance the applicant felt 87 like they had addressed all of staff's comments, and the applicant commenced construction of the 88 building. Currently, the building shell has been erected. Recently, it was discovered by staff that 89 the building did not incorporate the required parapet in accordance with the requirements of the 90 Unified Development Code, and that the variance was not requested by the applicant as part of 91 the original case nor was it approved as part of this case. Based on this, staff notified the applicant 92 that this would need to be rectified prior to the City giving final acceptance to the project. 93

Mr. Brooks further noted that since this notification, the applicant has stated that they do not wish to construct the parapet wall citing the cost required to retrofit the building as being the main reason. Based on this, the applicant has submitted an application requesting the approval of a variance for this issue. As a compensatory measure the applicant is requesting that the Planning and Zoning Commission accept one of the following alternatives: (1) Grant a variance to the requirement and leave the building as-is since the City issued a permit in error; (2) Grant variance to utilize trees to partially screen the parapet walls at the rear; or (3)Grant a variance to paint the back of the parapet walls that are visible from John King Boulevard a color to match the stucco on the front façades and provide the additional trees mentioned in Option 2 above. The rear of this building is highly visible from John King Boulevard and both staff and the applicant have provided pictures of the visibility of the building. The Planning and Zoning Commission is not limited to approving the variance as presented, and retains discretion with regard to the request. Based on the requirements of the Unified Development Code, since the four sided parapet wall is a requirement of the overlay district it will require a super-majority vote of the Planning and Zoning Commission for approval. If the request is approved, the applicant would be required to amend the existing site plan and provide staff with new documents reflecting the changes required by the Planning and Zoning Commission.

- 112Mr. Brooks advised the Commission that the applicant was present and available for questions as113well as staff.
  - Chairman Lyons asked the applicant to come forward and speak.
- 117Wayne Mershawn1182313 Ridge Road119Rockwall, TX
- 120
   Greg Wallis

   121
   Greg Wallis

   122
   2313 Ridge Road

94

95

96

97

98

99

100

101

102

103

104

105

106

107

108

109

110

111

114 115

116

124

123 Rockwall, TX

Mr. Mershawn came forward and provided additional comments in regards to the case. He shared that they received the quote for the price of parapet wall and it is very cost prohibitive to the project and is the reason they are proposing other options. He added that they are currently 65% complete on the project which also adds to it being even more problematic to try and add the parapet wall at this point.

Mr. Wallis came forward and shared during the comments that were given to them by staff the main focus was in regards to screening the HVAC mechanical system which they addressed and responded to. They feel the intent of the parapet wall was met.

Chairman Lyons brought the item back to the Commission for further discussion or action.

General discussion took place between the Commission in regards to the options that were provided by the applicant and which would better suited.

Commissioner Womble made a motion to approve SP2017-025 to include the recommendations of the Architectural Review Board to paint the back of the parapets and provide landscape screening as presented. Commissioner Logan seconded the motion which passed by a vote of 5-0 with Commissioners Chodun and Fishman absent.

#### V. DISCUSSION ITEMS

7. Z2019-004

Hold a public hearing to discuss and consider a request by Sandie Wood for the approval of a Specific Use Permit (SUP) for a *guest quarters/secondary living unit* that does not meet the minimum requirements as stipulated by Article IV, *Permissible Uses*, of the Unified Development Code (UDC) on a 3.574-acre parcel of land identified as Lot 1, Block A, Wood Estates Addition, City of Rockwall, Rockwall County, Texas, zoned Single-Family 7 (SF-7) District, addressed as 207 Nash Street, and take any action necessary.

Senior Planner, Korey Brooks, advised the Commission that the applicant was present and would provide details of the case.

Mike Reed Reed Homes 307 S. Nash Rockwall, TX

Mr. Reed came forward and indicated he is the builder working on the project. He shared that the property being discussed had been used as a dump for many years and they have been hauling large amounts of trash and items left behind as well as trimmed trees.

Sandy Wood 8718 Clearlake Drive Rowlett, TX

Ms. Wood came forward came forward and provided a brief explanation of the request. She shared her son has down syndrome and the area they are trying to get the Specific Use Permit approved for would serve as an area that her son and his friends with special needs could use as an additional independent space to allow independence for her son.

Mr. Brooks added that the request contains two uses, it contains a detached garage use and also a living quarter's use which are two different uses. For the detached garage if it exceeds the maximum square footage for that district it is required to go before the Board of Adjustments first to request a variance to the maximum square footage. Following that it would come before the Planning and Zoning Commission for a masonry exception if it does not meet the masonry requirement which would be an SUP process. In this case, the guest quarters is an SUP process however the detached garage is not. The Commission would be looking at separating the two uses because it would be hard to regulate in the future to ensure compliance with the SUP if all is in one building. 

Chairman Lyons brought the item back to the Commission for questions or discussion.

188 Commissioner Womble asked for clarification as to what is being proposed. Ms. Wood stated it is
 189 for a house and a garage that will contain the secondary living quarters that she intends to use
 190 for a play area for her son.
 191

Commissioner Moeller asked in regards to the material of the main structure. Mr. Reed indicated it would be stone and hardyboard. Commissioner Moeller asked if they have considered those same materials for the secondary quarter's space rather than metal which is what they are proposing. Mr. Reed shared that they had looked into it, would rather not due to the cost, but would go with that option if they had to. Commissioner Moeller shared he does not have a problem with the concept however there are rules that need to be abided by, that being one of them.

Mr. Brooks added that should the request be approved for the use, it would then have to go before the Board of adjustments for a variance for the maximum size of the entire structure and would then come back to the Planning and Zoning Commission for a masonry exception.

# There being no further questions Chairman Lyons indicated the case will return to the Commission for action at the next scheduled meeting.

8. Z2019-005

Hold a public hearing to discuss and consider a request by Kent Donahue of Donahue Development Corporation on behalf of the owner Rockwall Highgate LTD for the approval of a zoning change from an Agricultural (AG) District to a Planned Development District for Single Family 7 (SF-7) District land uses on a 264.510-acre tract of land identified as Tracts 17-13 [50.0-acres], 17-14 [26.452-acres], 17-15 [134.33-acres], 17-16 [43.6-acres], & 40-8 [8.79-acres] of the W. W. Ford Survey, Abstract No. 80, City of Rockwall, Rockwall County, Texas, zoned Agricultural (AG) District, located on the east side of SH-205 (S. Goliad Street) south of the intersection of SH-205 and FM-549, and take any action necessary.

Planning Director, Ryan Miller, indicated that the applicant was present and would provide information in regards to the request.

Kent Donahue 15443 Noel Trail Dallas, TX

Mr. Donahue came forward and provided a brief explanation of the case. He shared the subject property is a unique site with a beautiful creek in the shape of the state of Texas. He has been working with Planning and Parks staff on ideas to not only add amenities to the creek area but also do a regional park which the south side of town is in great need of. The original plan had 39 acres of creek area with hike and bike trails and the lake area with 15 acres of high and dry land however as they got into it they understood that there was a need for a regional park which has a minimum requirement of 50 acres. This allowed them to propose a much bigger park by combining the floodplain area along with 55 acres of high and dry areas. He went on to share that they have been working diligently with staff and will be discussing three different plans with the Parks Department to get their feedback as to which plan they prefer. He provided a brief power point presentation that detailed the concept plan of their proposal for the park amenities as well as the balance of the property which would be residential land use for a subdivision. He indicated they have reviewed staff's comments and are in agreement with the majority of those, he feels they have met all the base standards the City of Rockwall has.

- 238 Mr. Miller added that staff checked for conformance against the newly adopted Comprehensive
   239 Plan and for the most part the majority of the plan does conform to it as well as the Future Land
   240 Use and the Land Use Plan, however staff made a few recommendations to the applicant.
   241
  - Chairman Lyons brought the item back to the Commission for questions or discussion.

Commissioner Welch asked if it would be developed in two different phases with the creek dividing
 the two where one couldn't drive all the way across it. Mr. Donahue indicated there will be
 pedestrian access with pedestrian bridges but no vehicular.

247
248 Commissioner Logan asked if there would be multiple entrances coming off of SH-205. Mr.
249 Donahue indicated there will be two points of entry. Mr. Miller added that they will be required to do a traffic impact study.

# There being no further questions Chairman Lyons indicated the case will return to the Commission for action at the next scheduled meeting.

#### 9. Z2019-006

 Hold a public hearing to discuss and consider a request by Mark W. Pross of Pross Design Group, Inc. on behalf of Carolina Molina of Alvaplast US (SPR Packaging) for the approval of a Specific Use Permit (SUP) for a structure that exceeds 60-feet in a Light Industrial (LI) District on a 42.61-acre tract of land identified as Tract 7 of the N. Butler Survey, Abstract No. 20 (*11.3736-acres*); Tract 31 of the R. Ballard Survey, Abstract No. 29 (*8.197-acres*); and, Lot 1-01, Block 1, Indalloy Addition (*14.53-acres*), City of Rockwall, Rockwall County, Texas, zoned Light Industrial (LI) District, situated at the terminus of Aluminum Plant Road, and take any action necessary.

Planning Manager, David Gonzales, advised the Commission that the applicant was present and would be presenting the case and added that a site plan was approved last month and part of that site plan was a landscape screening plan that was approved as well.

Chairman Lyons asked the applicant to come forward.

Ignacio Echavarri President of SPR Packaging 1480 Justin Road Rockwall, TX

Mr. Echavarri came forward and stated that they are requesting a Specific Use Permit for a height variance on the three tracts of land that they own north of the railroad track. He shared that they met with neighboring Park Place residents and discussed with them in great detail what they are proposing. Mr. Echavarri then provided a lengthy power point presentation that detailed SPR's background, their vision for their business expansion plans for the future, visual mitigation and renderings of what they plan to provide, what the company is about and what they do, their development plans and the reason for the need of the height variance that they are requesting.

Chairman Lyons brought the item back to the Commission for discussion/questions.

Commissioner Womble asked if the rooflines vary with the phases as they are developed or will they keep a continuous roof line throughout the whole thing. Mr. Echavarri indicated that technically they will vary. Commissioner Womble asked if there would be any steam or smoke coming out of the facilities. Mr. Echavarri explained that they are very careful with what they emit and their systems are energy efficient state of the art and do not emit any type of steam or smoke.

Commissioner Welch asked if this would be the largest company that currently is in Rockwall. Mr. Gonzales indicated that it would be the largest of its kind there are big facilities within the Technology Park but not nearly of this size. Commissioner Welch shared his appreciation to the applicant for providing the master plan for the development in its entirety. Commissioner Logan asked if there are any air quality issues with EPA. Mr. Echavarri explained that they have a very clean record with TECQ who regulates air quality for the State.

298 Commissioner Moeller asked in regards to the FFA requirements since they are in proximity of the
 299 airport. Mr. Echavarri shared that they have done their due diligence and are in compliance with
 300 FFA requirements.

There being no further questions Chairman Lyons indicated the case will return to the Commission for action at the next scheduled meeting.

Chairman Lyons called a recess at 7:55 p.m.

Chairman Lyons called the meeting back to order at 8:04 p.m.

#### 10. Z2019-007

Hold a public hearing to discuss and consider a request by Ruben Garcia and Brandon Mullins on behalf
of Forrest B. Davis Jr. for the approval of a Specific Use Permit (SUP) for *outdoor commercial amusement/recreation* in conjunction with an existing Craft/Micro Brewery on a 1.215-acre parcel of land
identified as Lot 1-F, Bodin Industrial Addition, City of Rockwall, Rockwall County, Texas, zoned Light

314	Industrial (LI) District, situated within the IH-30 Overlay (IH-30 OV) District, addressed as 2015 Kristy
315	Lane, and take any action necessary.
316	
317	Planning Manager, David Gonzales, advised the Commission that the applicant was present and
318 319	would be discussing the case.
320	Chairman Lyons asked the applicant to come forward and speak.
321	onaiman Lyons asked the applicant to come forward and speak.
322	Mike Rictor
323	Mingling Mouth
324	Rockwall, TX
325	
326	Mr. Rictor came forward and shared he provides the food for the brewery. He added that the events
327	they host have been gaining popularity and they've outgrown the area on the inside. They would
328	like to have the stage in the back which will be fenced in to allow additional entertainment area for
329	their patrons.
330 331	Prenden Mulling
332	Brandon Mullins 2015 Kristy Lane
333	Rockwall, TX
334	
335	Mr. Mullins came forward and provided a brief explanation of the request. They are requesting a
336	Specific Use Permit for an outdoor amusement area. They hold events such as trivia, open mic
337	and karaoke as well as charity events. They would like to get a small stage in the back area of the
338	brewery to for the entertainment events they host.
339	
340	Ruben Garcia
341	2015 Kristy Lane
342	Rockwall, TX
343 344	Mr. Garcia came forward and shared that with the numerous charity events they host as well as
345	other events they've outgrown the area they're in currently and by opening and fencing in the back
346	area would give them the much needed space to continue hosting and providing entertainment
347	for the patrons as well as their numerous charity events.
348	
349	Chairman Lyons brought the item back to the Commission for questions or discussion.
350	
351	Commissioner Welch asked if the parking requirement would be impacted by expanding to the
352	backyard where they will have more capacity. Mr. Gonzales explained that since it is just
353 354	concerning a use for the outdoor area it does not require any additional parking built in the ordinance.
355	orumance.
356	There being no further questions Chairman Lyons indicated the case will return to the
357	Commission for action at the next scheduled meeting.
358	j
359	11. Z2019-008
360	Hold a public hearing and consider a request by James Ziegler of PegasusAblon on behalf of Rockwall
361	Rental Properties, LP for the approval of a PD Development Plan amending Ordinance 17-64 and in
362	accordance with Ordinance No. 17-22, for a 7.344-acre tract of land identified as Lot 9, Block A, Harbor-
363	Rockwall Addition and Tract 16 of the M. J. Barksdale Survey, Abstract No. 11, City of Rockwall, Rockwall
364 365	County, Texas, zoned Planned Development District 32 (PD-32), situated within the IH-30 (IH-30) Overlay District, located at the southwest corner of the intersection of the IH-30 frontage road and Lakefront Trail,
366	and take any action necessary.
367	and take any dotton necessary.
368	Planning Director, Ryan Miller, provided a brief explanation and background of the request. He
369	shared that recently the applicants purchased the Harbor Retail and they came before the
370	Commission and got a site plan approved for the property. It is tied to a PD Development Plan that
371	has certain time limits associated with it and upon finding out that the particular site plan hindered
372	some circulation to other properties in the District, Mr. Ziegler has chosen to come back and
373	amend the PD Development Plan to incorporate a roadway that would provide access to those
374	properties. He advised the Commission that the applicant was present and available for questions
375	as well as staff.

**375** as well as staff.

Chairman Lyons asked the applicant to come forward. Jim Ziegler 8222 Douglas Ave. Dallas, TX Mr. Ziegler came forward and provided a brief explanation of the request. He shared that currently they own the Harbor retail and have the adjoining site, north of the fountain, under contract for a multi-family project for which a site plan has been approved. In going thru that process they realized that with the construction of the IH-30 expansion at the road coming down onto the lake will turn into a one way road going back to the east causing anybody going into their adjoining properties to have to go back on IH-30 to the Dalrock exit and make a U-turn and back to be able to get into the property. The view corridor to the fountain is a wide open area and in the approved site plan had that as an emergency access point for fire trucks to be able to get around the entire project however in looking at how they can help the circulation to allow better access, they are asking to make that an actual drive that the public could access those other properties without having to go back across the lake and turn around and come back. He added that it will be a private drive not a public street and will have landscape to it to allow the visual of it to look pedestrian as well as possibly adding sidewalk between the project and that drive with identified crosswalks in the pavement such as pavers that would allow pedestrians to cross safely. Mr. Miller added that one other aspect of this case is since the applicant has had to change the plan it puts them out past their timelines and will be requesting a year extension. Chairman Lyons brought the item back to the Commission for discussion/questions. Commissioner Womble asked for clarification if it would be a one way street. Mr. Ziegler indicated that it would be a one way coming from the east coming down the drive and going back out to the service road. He added that they feel the overall traffic will be minor. 

There being no further questions Chairman Lyons indicated the case will return to the Commission for action at the next scheduled meeting.

#### 12. P2019-010

 Discuss and consider a request by Michael Duval of G&A/McAdams on behalf of John Delin of RW Ladera, LLC for the approval of a final plat for Lot 1, Block A and Lot 1, Block B, Ladera Rockwall Addition being a 47.694-acre tract of land identified as a portion of Tract 4-01 and all of Tract 5 of the M. B. Jones Survey, Abstract No. 122, City of Rockwall, Rockwall County, Texas, zoned Planned Development District 85 (PD-85) for General Retail (GR) and Single-Family 7 (SF-7) District land uses, situated within the 205 By-Pass Overlay (205 BY-OV) and the East SH-66 Overlay (E SH-66 OV) District, located at the northeast and northwest corners of the intersection of SH-66 and John King Boulevard, and take any action necessary.

Planning Manager, David Gonzales, provided a brief explanation of the case. The only purpose the case is coming before the Commission is because it has to go before the Parks Board.

Michael Duval 111 Hillside Drive Lewisville, TX

Mr. Duval came forward and indicated he was available for questions.

There being no questions Chairman Lyons indicated the case will return to the Commission for action at the next scheduled meeting.

13. P2019-013

Hold a public hearing to discuss and consider a request by Dean Cathey of Dean Cathey Custom Homes,
Inc. for the approval of a replat for Lots 3, 4 & 5, Block A, Richard Harris Subdivision No. 3 Addition being
a 0.57-acre tract of land identified as Lots 1 & 2, Block A, Richard Harris Subdivision No. 3 Addition, City
of Rockwall, Rockwall County, Texas, zoned Single Family 7 (SF-7) District, addressed as 705 & 707
Hartman Street, and take any action necessary.

Senior Planner, Korey Brooks, provided a brief explanation of the request. The case is coming
before the Commission because it has to go before the Parks Board to access fees and in addition
since it is going from two lots to three lots, a residential replat increasing the number of lots
requires a public hearing and notifications were sent out to properties 200 feet within the subject
property.

There being no further questions Chairman Lyons indicated the case will return to the Commission for action at the next scheduled meeting.

#### 14. SP2019-006

Discuss and consider a request by Marla Mauricio of Kimley-Horn and Associates, Inc. on behalf of Steve Russell of Excel Rockwall, LLC (ShopCore Properties, LLC) for the approval of a site plan for a commercial retail building on a 0.69-acre portion of a larger 11.125-acre parcel of land being identified as Lot 11, Block A, Rockwall Business Park East Addition, City of Rockwall, Rockwall County, Texas, zoned Commercial (C) District, situated within the IH-30 Overlay (IH-30 OV) District, addressed as 1041 E. IH-30, and take any action necessary.

Chairman Lyons asked the applicant to come forward and speak in regards to the case.

Steve Russell 233 S. Wacker Chicago, III

Mr. Russell came forward and provided a brief explanation of the case. They are proposing a 9,800 square foot building. Current uses include proposed restaurants and a soft goods retailer.

Senior Planner, Korey Brooks, provided additional information pertaining to the request. There are a couple of variances associated with the request for horizontal and vertical articulation as well as some material variances however those are in order to match the surrounding buildings. A site plan was approved for the tract of land in 2007 and an area between the two buildings was placed for the purpose of a large park and in 2010 the site plan was amended making the park smaller and into more of an alley. This proposed site plan shows that area more narrow however the applicant is proposing a small park area off to the side. The applicant met with the Architectural Review Board and it was discussed how to make it wider to not have the entire walkway eliminated with this development. Mr. Russell added that in the ARB discussion the Board requested some modifications to the alleyway which included movement of some existing trees into tree wells inside the alley way and some relocating of some lighting as well as some realignment of some of the side walls. He indicated they are exploring those options and generally agreeable to making. Mr. Brooks stated that the applicant will be bringing revised elevations as well as renderings of the proposed alleyway modifications at the next scheduled meeting after having addressed both staff and the ARB's comments.

Chairman Lyons brought the item back to the Commission for discussion/questions.

There being no further questions Chairman Lyons indicated the case will return to the Commission for action at the next scheduled meeting.

15. Director's Report of post Council meeting outcomes of Planning & Zoning cases.

Planning Director, Ryan Miller, provided a brief update about the outcome of the above referenced case at the City Council meeting.

- ✓ P2019-008: Replat for Lots 1 & 2, Block A, N. E. & J. O. Addition [Approved]
- ✓ P2019-009: Replat for Lot 1, Block A, Brakes Plus Addition [Approved]
- ✓ SP2019-004: Alternative Tree Mitigation Plan for SPR [Approved]
- ✓ Z2019-003: SUP for a Private Sports Arena, Stadium or Track (1<sup>st</sup> Reading) [Approved]

500 501	VI.	ADJOURNMENT
502 503 504 505 506		Chairman Lyons adjourned the meeting at 8:31 p.m.
507		PASSED AND APPROVED BY THE PLANNING & ZONING COMMISSION OF THE CITY OF
508		ROCKWALL, Texas, this day of, 2019.
509 510 511		
512 513		Johnny Lyons, Chairman
514 515		Attest:
516 517 518		Laura Morales, Planning Coordinator



### **CITY OF ROCKWALL**

PLANNING AND ZONING COMMISSION CASE MEMO

PLANNING AND ZONING DEPARTMENT 385 S. GOLIAD STREET • ROCKWALL, TX 75087 PHONE: (972) 771-7745 • EMAIL: PLANNING@ROCKWALL.COM

TO:	Planning and Zoning Commission
DATE:	April 30, 2019
APPLICANT:	Bill Bricker, Columbia Development Company, LLC
CASE NUMBER:	P2019-018; Park Place West, Phase III Addition

#### **SUMMARY**

Consider a request by Bill Bricker of Columbia Development Company, LLC for the approval of a replat for the Park Place West, Phase III Addition containing 85 single-family lots on a 24.439-acre tract of land being located in the R. Ballard Survey, Abstract No. 29, City of Rockwall, Rockwall County, Texas, zoned Planned Development District 59 (PD-59) for Single-Family 7 (SF-7) District land uses, generally located at the terminus of Park Place Boulevard, and take any action necessary.

#### PLAT INFORMATION

- ☑ The applicant is requesting to replat Park Place West, Phase III Addition for the purpose of combining four (4) lots (*i.e. Lots 13 & 14, Block C and Lots 7 & 8, Block D*) into two (2) lots (*i.e. Lots 25, Block C, and Lot 14, Block D*), and to adjust various drainage and sanitary sewer easements (*i.e. re-align the easements*) in the subdivision.
- ☑ On October 18, 2004, the City Council approved Ordinance 04-59 [Case No. Z2004-034], which established the development standards for the Park Place Subdivision (*i.e. Planned Development District 59 (PD-59*). This was amended on December 11, 2006, by Ordinance 06-51 [Case No. Z2006-023].
- ☑ On April 16, 2018, the City Council approved a final plat laying out 82 lots and establishing the Park Place West, Phase III Addition.
- ☑ The proposed replat generally conforms to the concept plan approved by the City Council on December 11, 2006 under *Case No. Z2006-023* [*Ordinance No. 06-51*].
- ☑ The surveyor has completed the majority of the technical revisions requested by staff, and this plat conforming to the requirements for replats as stated in the Subdivision Ordinance in the Municipal Code of Ordinances -- is recommended for conditional approval pending the completion of final technical modifications and submittal requirements.
- ☑ Conditional approval of this plat by the City Council shall constitute approval subject to the conditions stipulated in the *Conditions of Approval* section below.
- ☑ With the exception of the items listed in the *Conditions of Approval* section of this case memo, this plat is in substantial compliance with the requirements of the *Subdivision Ordinance* in the Municipal Code of Ordinances.

#### **CONDITIONS OF APPROVAL**

If the Planning and Zoning Commission chooses to recommend approval of the *replat* for *Park Place West, Phase III Addition,* staff would propose the following conditions of approval:

- (1) The Replat shall conform to all requirements stipulated by the Planning, Engineering and Fire Departments;
- (2) Any construction resulting from the approval of this replat shall conform to the requirements set forth by the Unified Development Code (UDC), the International Building Code (IBC), the Rockwall Municipal Code of Ordinances, city adopted engineering and fire codes and with all other applicable regulatory requirements administered and/or enforced by the state and federal government.

### **City of Rockwall**

**Project Plan Review History** 



Project Name Type Subtype	P2019-018 Park Place West III Addition PLAT FINAL Staff Review		Owne Appli		LUMBIA, EXT	RUSION CO	DRP	Applied Approved Closed Expired Status	4/12/2019	LM
Site Address		City, State Zi	р							
1200 E WASHINGT	ON	ROCKWALL	TX 75087					Zoning		
Subdivision INDALLOY ADDITIO	N	Tract 31		Blo	ck Lot 31	No	Parcel No 0029-0000-0031-00-0	<b>General Pla</b> R	in	
Type of Review / Not BUILDING	tes Contact Russell McDowell	Sent 4/12/2019	Due 4/19/2019	<b>Received</b> 4/18/2019		d Status APPROVI	ED	Remarks		
ENGINEERING (4/18/2019 11:3	Sarah Hager	4/12/2019	4/19/2019	4/18/2019	6	COMMEI	NTS			
- Too much of th - Need cross sec - Sheet 4 of 4 - N	he easements are being rem ctions for floodplain and the Note 7 should read, "Propert moved down under the para	detention ea y owner is re	sement. sponsible for	maintenan	ce, repair an	d reconstru		nd drainage	facilities in ea	asements."
FIRE	Ariana Hargrove	4/12/2019	4/19/2019	4/22/2019	10	APPROVE	ED			
GIS	Lance Singleton	4/12/2019	4/19/2019	4/18/2019	6	APPROVE	ED			
PLANNING	Korey Brooks	4/12/2019	4/19/2019	4/25/2019	13	COMME	NTS	Comment	5	

Type of Review / Notes Contact Sent Due Received Elapsed Status Remarks	
-------------------------------------------------------------------------	--

P2019-018 Park Place West, Phase III Addition

Please address the following comments (M= Mandatory Comments; I = Informational Comments).

I.1 This is a request by Bill Bricker of Columbia Development Company, LLC for the approval of a replat for the Park Place West, Phase III Addition containing 85 single-family lots on a 24.439-acre tract of land being located in the R. Ballard Survey, Abstract No. 29, City of Rockwall, Rockwall County, Texas, zoned Planned Development District 59 (PD-59) for Single-Family 7 (SF-7) District land uses, generally located at the terminus of Park Place Boulevard.

1.2 For questions or comments concerning this case, please contact Korey Brooks in the Planning Department at (972) 772-6434 or email kbrooks@rockwall.com.

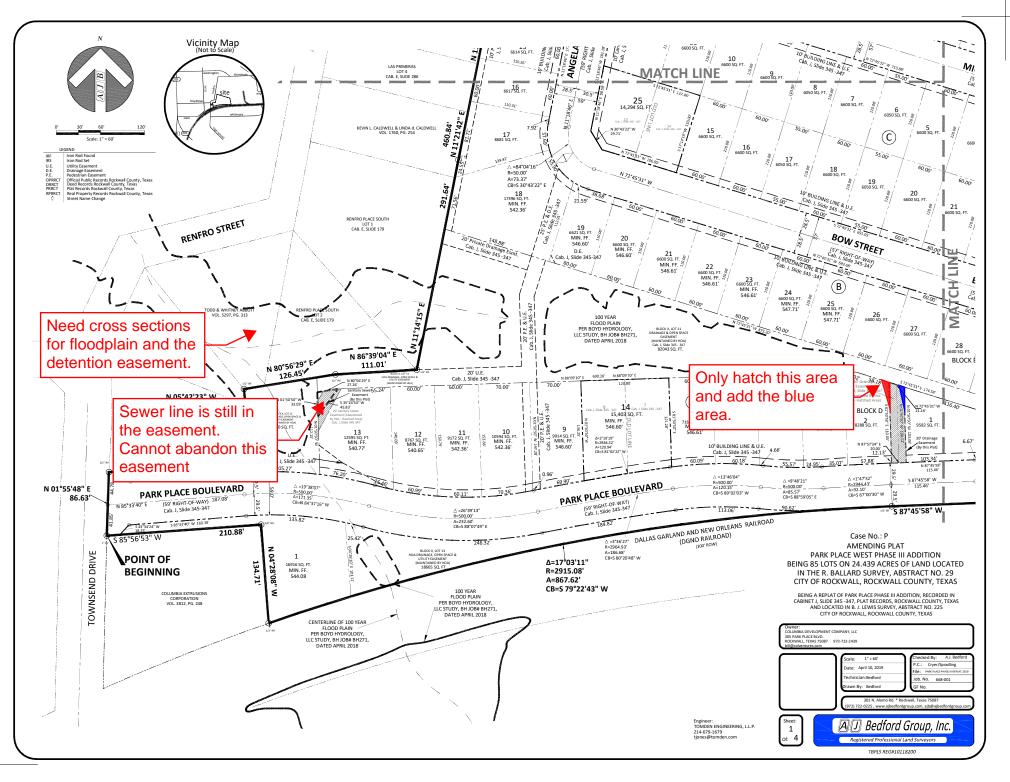
M.3 For reference, include the case number (P2019-018) in the lower right hand corner of all pages on future submittals.

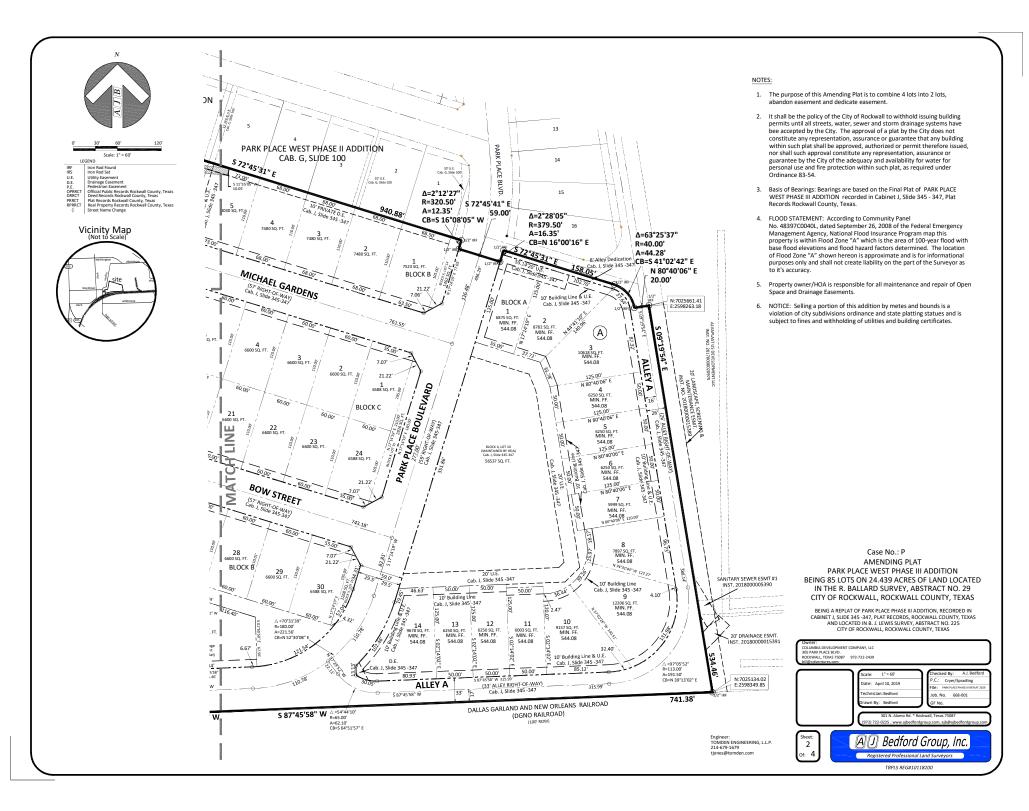
M.4 Please provide a note of the purpose of the replat.

M.5 Please provide a clouded version of the replat that indicate the changes in a cloud around each specific change.

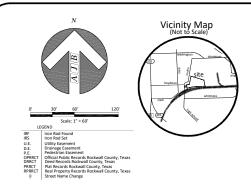
M.6 Please revise Note 1 on page 2 to provide more details of the purpose of the replat (i.e. which lots are being combined, what block, what type and number of easements being abandoned and created)

I.7 Staff has identified the aforementioned items necessary to continue the submittal process. Please make these revisions and corrections, and provide any additional information that is requested by May 7, 2019. The Planning and Zoning Meeting for this case is April 30, 2019 and the City Council Meeting is May 6, 2019.
I.8 This is scheduled to be on the Consent Agenda; however, any consent item has the possibility of being pulled for discussion.





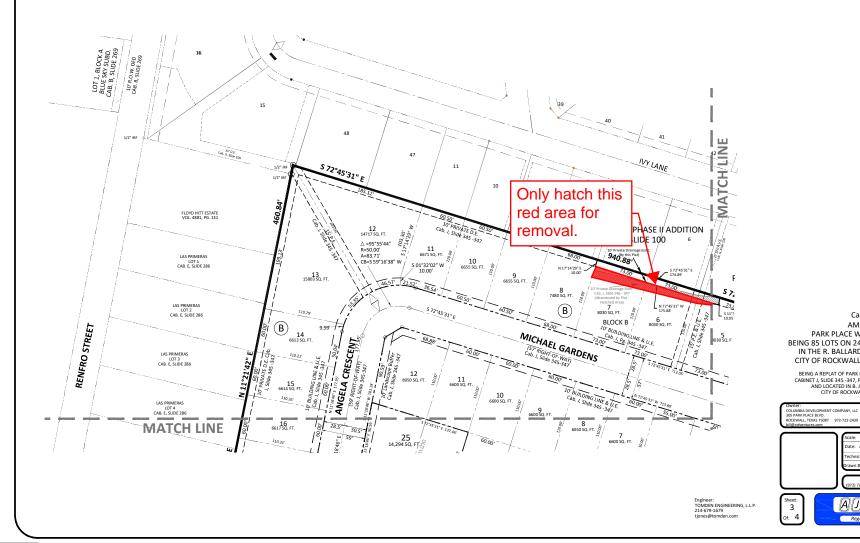
I\Park Place\Park Place WEST - PHASE II\PHASE III 2019\PARK PLACE PHASE III REPLAT 2019.dwg, AMENDING PLAT PAGES, 4/1



1/12/2019 8:49:32 AM

ALL V

	BLOCK "X" LOT	AREAS
LOT #	AREA	DESCRIPTION
LOT 10	56,532 SQ. FT. 1.298 AC	HOA PARK AREA
LOT 11	82,045 SQ. FT. 1.883 AC	DRAINAGE & OPEN SPACE ESMT
LOT 12	14,713 SQ. FT. 0.338 AC	DRAINAGE, UTILITY & OPEN SPACE ESMT
LOT 13	18,666 SQ. FT. 0.428 AC	DRAINAGE, UTILITY & OPEN SPACE ESMT
LOT 14	1,462 SQ. FT. 0.034 AC	HOA LANDSCAPE AREA
LOT 15	2,926 SQ. FT. 0.067 AC	HOA LANDSCAPE AREA
LOT 16	1,267 SQ. FT. 0.029 AC	HOA LANDSCAPE AREA



Case No.: P AMENDING PLAT PARK PLACE WEST PHASE III ADDITION BEING 85 LOTS ON 24.439 ACRES OF LAND LOCATED IN THE R. BALLARD SURVEY, ABSTRACT NO. 29 CITY OF ROCKWALL, ROCKWALL COUNTY, TEXAS

BEING A REPLAT OF PARK PLACE PHASE III ADDITION, RECORDED IN CABINET J, SLIDE 345-347, PLAT RECORDS, ROCKWALL COUNTY, TEXAS AND LOCATED IN B. J. LEWIS SURVEY, ABSTRACT NO. 225 CITY OF ROCKWALL, ROCKWALL COUNTY, TEXAS

Date: April 10, 2019

cked By:

P.C.: Cryer/Spradling

ob. No. 668-001

fordgroup.com, ajb@ajb

A D Bedford Group, Inc.

Registered Professional Land Surveyors TBPLS REG#10118200

#### OWNER'S CERTIFICATE

STATE OF TEXAS COUNTY OF ROCKWALL

WHEREAS COLUMBIA DEVELOPMENT COMPANY, LLC, are the owners of a 24.439 acre tract of land situated in the R. Ballard Survey, Abstract Number 29, in the City of Rockwall, Rockwall County, Texas and being all of the FINAL PLAT for PARK PLACE WEST PHASE III ADDITION according to the plat recorded in Cabinet J. Slide 348 of Official Public Records of Rockwall. County Texas and being more particularly described as follows:

BEGINNING at a 1" iron pipe found for the westerly southwest corner of said PARK PLACE WEST PHASE III ADDITION and being located in the east line of T. L. TOWNSEN DRIVE (variable width);

THENCE along the east line of said T.L. TOWNSEND DRIVE, NORTH 01°55'48" EAST a distance of 86.63 feet to a 1/2 inch iron rod found for corner:

THENCE departing the east line of said T.L. TOWNSEND DRIVE, NORTH 85°33'40" EAST a distance of 182.12 feet to a ½ inch iron rod found for the southeast corner of Lot 1. Block A of Richard Harris Subdivision No. 6 recorded in Cabinet B. Slide 340. Official Public Records of Rockwall County.

THENCE NORTH 04°30'38" WEST a distance of 69 54 feet to a ½ inch iron rod found for corner

THENCE NORTH 05°42'23" WEST a distance of 29.95 feet to a ½ inch iron rod found for corner;

THENCE NORTH 80°56'29" EAST a distance of 126.45 feet to a ½ iron rod found for corner;

THENCE NORTH 86°39'04" EAST a distance 111.01 feet to a ½ inch iron rod found for corner;

THENCE NORTH 11°14'14" EAST a distance of 291.65 feet to a ½ inch iron rod found for corner;

THENCE NORTH 11°11'42" EAST a distance of 460.84 feet to a ½ inch iron rod found for the westerly northwest corner of said PARK PLACE WEST PHASE III, ADDITION;

THENCE along the north line of said PARK PLACE WEST PHASE III, ADDITION as follows:

SOUTH 72°45'31" EAST a distance of 940.88 feet to a ½ inch iron rod found for the beginning of a non-tangent curve to the right having a radius of 320.50 feet and a chord bearing of South 16°08'05" West:

Continuing said non-tangent curve to the right through a central angle of 02°12'27" for an arc length of 12.35 feet to a ½ inch iron rod found for corner:

NORTH 17°08'59" EAST a distance of 59.00 feet to a 1/2 inch iron rod found for the beginning of a non-tangent curve to the left having a radius of 379.50 feet and a chord bearing of North 16°00'16" Fast:

Continuing with said non-tangent curve to the left through a central angle of 02°28'02" for an arc length of 16.35 feet to a 1/2 inch iron rod found in the south line of an alley dedication for PARK PLACE PHASE III:

THENCE along the south line of said alley dedication, SOUTH 72°45'31" EAST a distance of 158.05 feet to a ½ inch iron rod found for the beginning of a curve to the right having radius of 40.00 feet and a chord bearing of South 41°02'42" East;

THENCE with said curve to the right through a central angle of 63°25'37" for an arc length of 44.28 feet to a 1/2 inch iron found for corner;

THENCE NORTH 80°40'06" EAST a distance of 20.00 feet to ½ inch iron rod found for corner

THENCE SOUTH 09°19'54" EAST a distance of 534.46 feet to a ½ inch iron rod found for the southeast corner of said PARK PLACE PHASE III and being located in the north line of DALLAS GARLAND AND NEW ORLEANS RAILROAD (100' wide);

THENCE along the south line of said PARK PLACE PHASE III and the north line of said DALLAS GARLAND AND NEW ORLEANS RAILROAD, SOUTH 87°45'58" WEST a distance of 741.38 feet to ½ inch iron rod found for the beginning of a curve to the left having a radius of 2915.08 and a chord bearing of South 79°22'43" West:

THENCE continuing with the south line of said PARK PLACE PHASE III and the north line of said DALLAS GARLAND AND NEW ORLEANS RAILROAD said curve to the left through a central angle of 17°03'11" for an arc length of 867.62 feet to a 1/2 inch iron rod found for the southerly southwest corner of said PARK PLACE PHASE III:

THENCE departing the north line of said DALLAS GARLAND AND NEW ORLEANS RAILROAD and continuing with the south line of said PARK PLACE PHASE III, NORTH 04°28'08" WEST a distance of 134.71 feet to a 5/8 inch iron rod set for corner;

THENCE continuing with the south line of said PARK PLACE PHASE III, SOUTH 85°56'53" WEST a distance of 210.88 feet to the PLACE OF BEGINNING;

CONTAINING within these metes and bounds 24.439 acres or 1,064,546 square feet of land more or less

NOW, THEREFORE, KNOW ALL MEN BY THESE PRESENTS: STATE OF TEXAS COUNTY OF ROCKWALL

We, COLUMBIA DEVELOPMENT COMPANY, LLC, the undersigned owners of the land shown on this plat, and designated herein as PARK PLACE PHASE III ADDITION subdivision to the City of Rockwall, Texas, and whose name is subscribed hereto, hereby dedicate to the use of the public forever all streets, alleys, parks, water courses, drains, easements and public places thereon shown on the purpose and consideration therein expressed. We further certify that all other parties who have a mortgage or lien interest in the **PARK PLACE PHASE III ADDITION** subdivision hav been notified and signed this plat. We understand and do hereby reserve the easement strips shown on this plat for the purposes stated and for the mutual use and accommodation of all utilities desiring to use or using same. We also understand the followine:

1. No buildings shall be constructed or placed upon, over, or across the utility easements as described herein.

2. Any public utility shall have the right to remove and keep removed all or part of any buildings, fences, trees, shrubs, 2.2.40 you down an average of the set of patrolling, maintaining, and either adding to or removing all or part of their respective system without the necessity of, at any time, procuring the permission of anyone.

3. The City of Rockwall will not be responsible for any claims of any nature resulting from or occasioned by the establishment of grade of streets in the subdivision

4. The developer and subdivision engineer shall bear total responsibility for storm drain improvements

5. The developer shall be responsible for the necessary facilities to provide drainage patterns and drainage controls such that properties within the drainage area are not adversely affected by storm drainage from the devel

6. No house dwelling unit, or other structure shall be constructed on any lot in this addition by the owner or any other person until the developer and/or owner has complied with all requirements of the Subdivision Regulations of the City of Rockwall regarding improvements with respect to the entire block on the street or streets on which property abuts, including the actual installation of streets with the required base and paving, curb and gutter, water and sewe drainage structures, storm structures, storm sewers, and alleys, all according to the specifications of the City of

7. Property owner is responsible for maintenance, repair, and replacement of all detention/drainage facilities in

Until an escrow deposit, sufficient to pay for the cost of such improvements, as determined by the city's engineer and/or city administrator, computed on a private commercial rate basis, has been made with the city secretary. accompanied by an agreement signed by the developer and/or owner, authorizing the city to make such improvements at prevailing private commercial rates, or have the same made by a contractor and pay for the same out of the escrow deposit, should the developer and/or owner fail or refuse to install the required improvements within the time stated in such written agreement, but in no case shall the City be obligated to make such improvements itself. Such deposit may be used by the owner and/or developer as progress payments as the work progresses in making such improvements by making certified requisitions to the city secretary, supported by evidence of work done; or

Until the developer and/or owner files a corporate surety bond with the city secretary in a sum equal to the cost of such improvements for the designated area, guaranteeing the installation thereof within the time stated in the bond, which time shall be fixed by the city council of the City of Rockwall.

We further acknowledge that the dedications and/or exaction's made herein are proportional to the impact of the Subdivision upon the public services required in order that the development will comport with the present and future growth needs of the City; We, my (our) successors and assigns hereby waive any claim, damage, or cause of action that We may have as a result of the dedication of exactions made herein.

COLUMBIA DEVELOPMENT COMPANY, LLC



STATE OF TEXAS COUNTY OF ROCKWALL

Before me, the undersigned authority, on this day personally appeared . known to me to be the person whose name is subscribed to the foregoing instrument, and acknowledged to me that he executed the same for the purpose and consideration therein stated.

Given upon my hand and seal of office this \_\_\_\_\_ day of \_\_\_

Notary Public in and for the State of Texas

RECOMMENDED FOR FINAL A	PPROVAL	
Planning and Zoning Commiss	ion Date	
APPROVED		
		dition to the City of Rockwall, Texas, was approved b f, 2019.
		such addition is recorded in the office of the County ty (180) days from said date of final approval.
WITNESS OUR HANDS, this	day of	, 2019.
Mayor, City of Rockwall	City Secretary	City Engineer

Note 7 should read. "Property owner is responsible for maintenance, repair and reconstruction of all detention and drainage facilities in easements." Note 7 must be moved down here.

Engineer: TOMDEN ENGINEERING, L.L.P 214-679-1679

HESE PRESENTS:

ecorded

ewed or

o. 4132

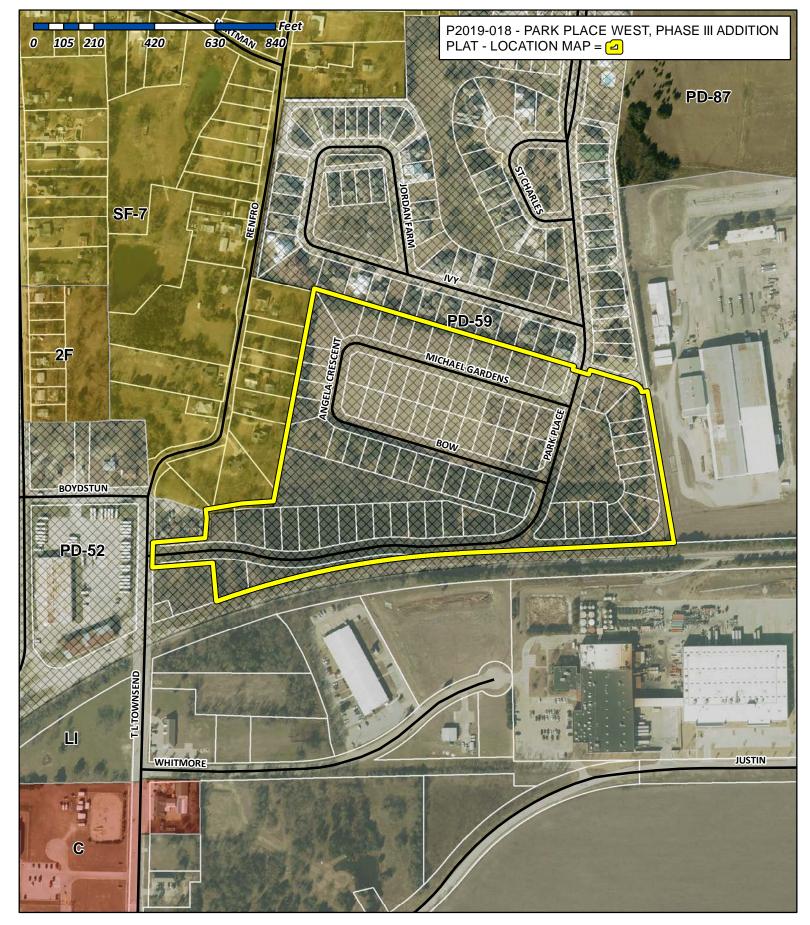
ify that I prepared this plat e land, and that the corner rly placed under my

Case No.: P AMENDING PLAT PARK PLACE WEST PHASE III ADDITION BEING 85 LOTS ON 24.439 ACRES OF LAND LOCATED IN THE R. BALLARD SURVEY, ABSTRACT NO. 29 CITY OF ROCKWALL, ROCKWALL COUNTY, TEXAS

BEING A REPLAT OF PARK PLACE PHASE III ADDITION, RECORDED IN CABINET L SLIDE 345 -347 PLAT RECORDS ROCKWALL COUNTY TEXAS AND LOCATED IN B. J. LEWIS SURVEY, ABSTRACT NO. 225 CITY OF ROCKWALL, ROCKWALL COUNTY, TEXAS

 Scale: 1" = 60'	Checked By: A.J. Ber
Date: April 10, 2019	P.C.: Cryer/Spradling File: PARKPLACE PHASE II REP.
Technician: Bedford	Job. No. 668-001
Drawn By: Bedford	GF No.
	Rockwall, Texas 75087 ordgroup.com, ajb@ajbedfordgro

TBPLS REG#10118200





### City of Rockwall Planning & Zoning Department 385 S. Goliad Street

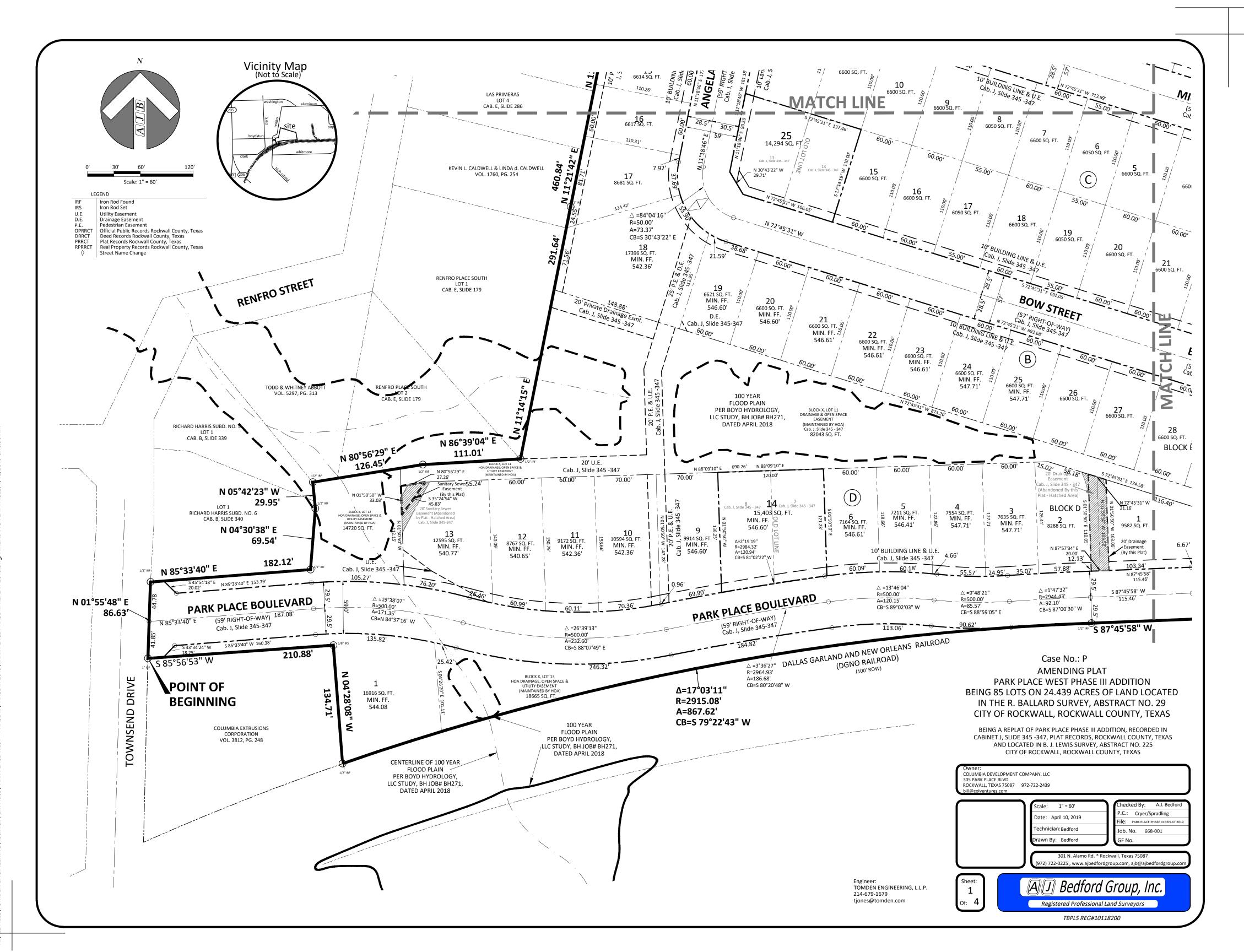
Rockwall, Texas 75032

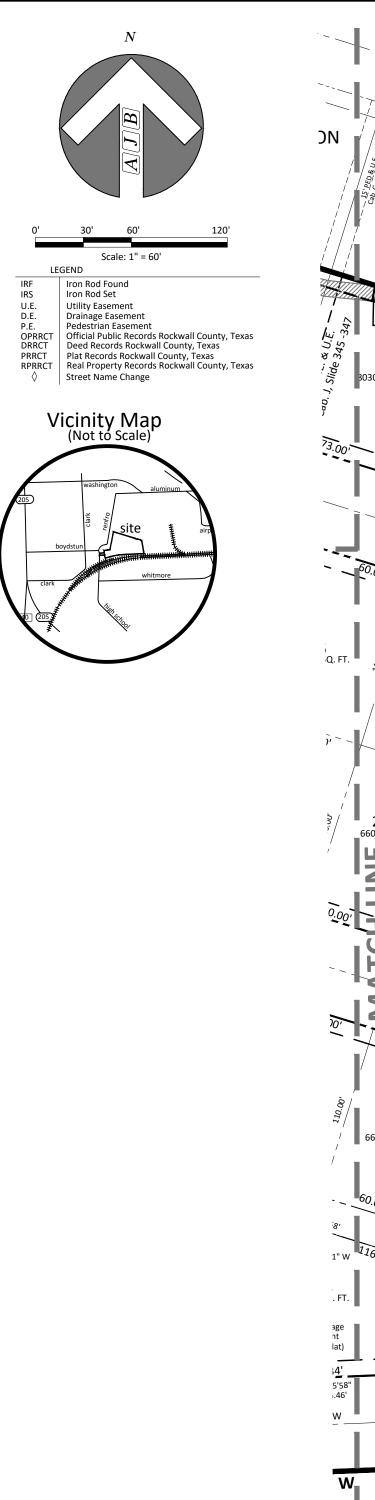
(W): www.rockwall.com

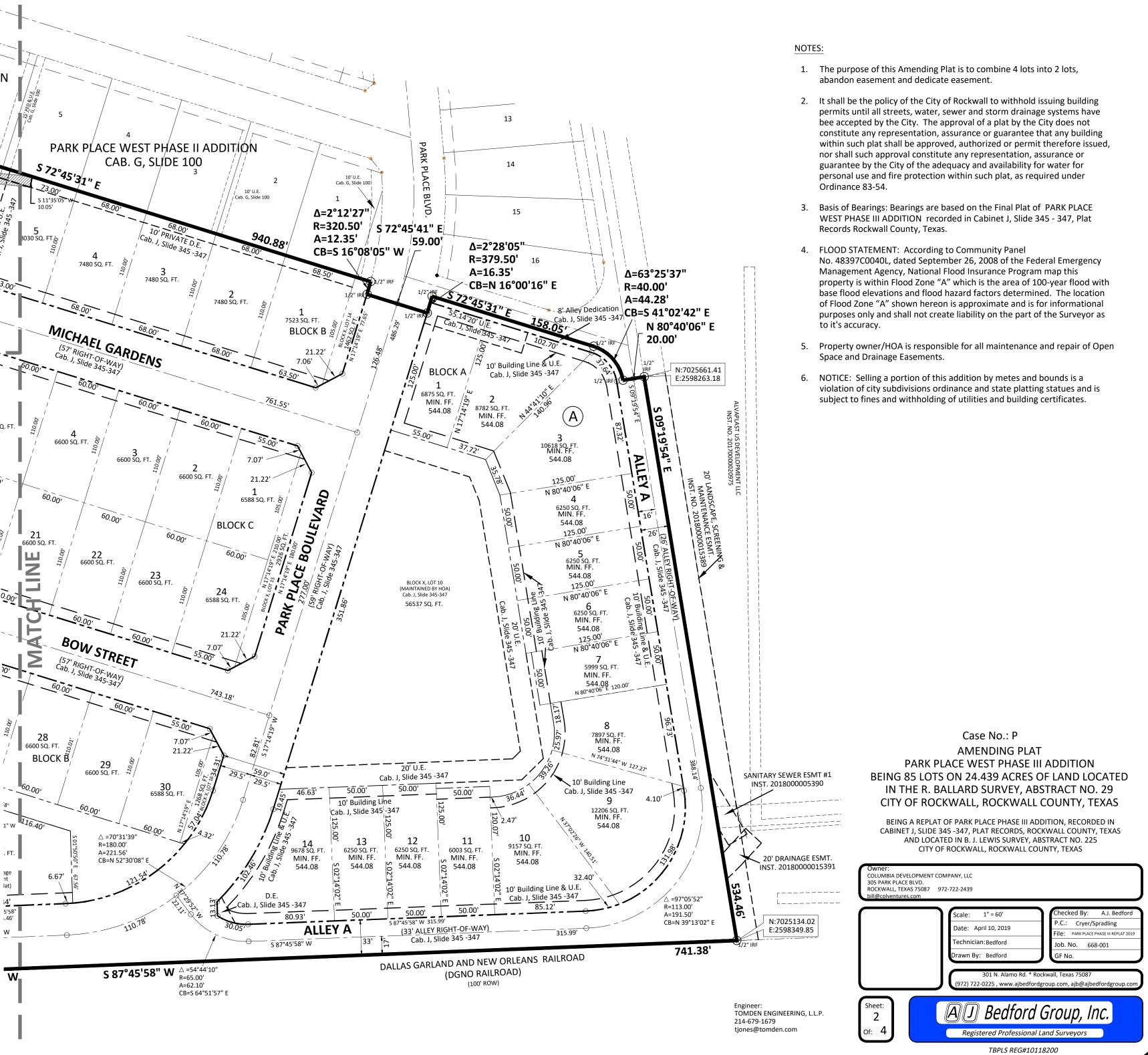
(P): (972) 771-7745

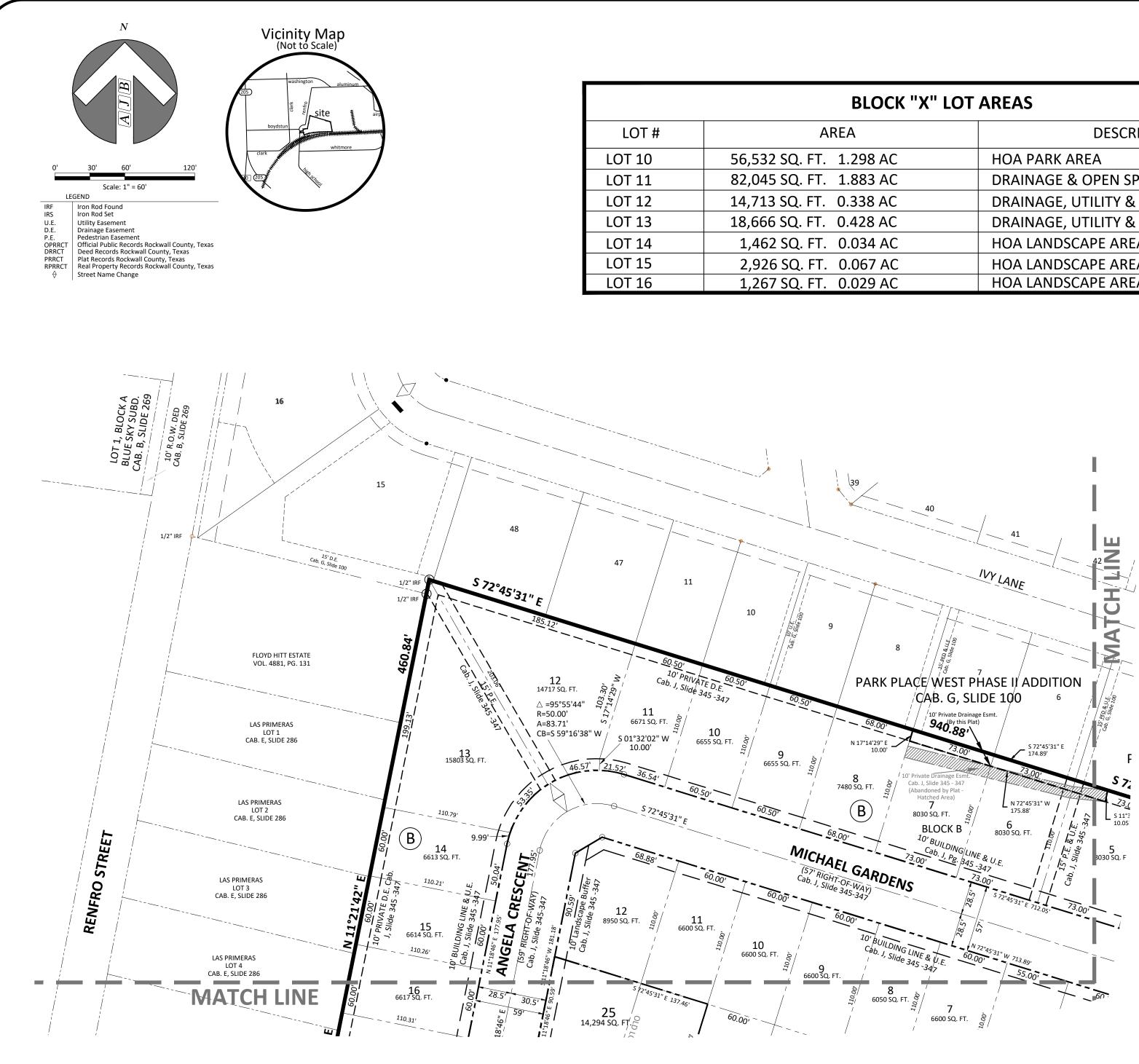
The City of Rockwall GIS maps are continually under development and therefore subject to change without notice. While we endeavor to provide timely and accurate information, we make no guarantees. The City of Rockwall makes no warranty, express or implied, including warranties of merchantability and fitness for a particular purpose. Use of the information is the sole responsibility of the user.












BLOCK "X" LOT	AREAS
AREA	DESCRIPTION
Q. FT. 1.298 AC	HOA PARK AREA
Q. FT. 1.883 AC	DRAINAGE & OPEN SPACE ESMT
Q. FT. 0.338 AC	DRAINAGE, UTILITY & OPEN SPACE ESMT
Q. FT. 0.428 AC	DRAINAGE, UTILITY & OPEN SPACE ESMT
Q. FT. 0.034 AC	HOA LANDSCAPE AREA
Q. FT. 0.067 AC	HOA LANDSCAPE AREA
Q. FT. 0.029 AC	HOA LANDSCAPE AREA

Engineer: TOMDEN ENGINEERING, L.L.P. 214-679-1679 tjones@tomden.com



#### **OWNER'S CERTIFICATE**

**STATE OF TEXAS COUNTY OF ROCKWALL** 

WHEREAS COLUMBIA DEVELOPMENT COMPANY, LLC, are the owners of a 24.439 acre tract of land situated in the R. Ballard Survey, Abstract Number 29, in the City of Rockwall, Rockwall County, Texas and being all of the FINAL PLAT for PARK PLACE WEST PHASE III ADDITION according to the plat recorded in Cabinet J, Slide 348 of Official Public Records of Rockwall, County Texas and being more particularly described as follows:

BEGINNING at a 1" iron pipe found for the westerly southwest corner of said PARK PLACE WEST PHASE III ADDITION and being located in the east line of T. L. TOWNSEN DRIVE (variable width);

THENCE along the east line of said T.L. TOWNSEND DRIVE, NORTH 01°55'48" EAST a distance of **86.63** feet to a ½ inch iron rod found for corner;

THENCE departing the east line of said T.L. TOWNSEND DRIVE, NORTH 85°33'40" EAST a distance of **182.12** feet to a ½ inch iron rod found for the southeast corner of Lot 1, Block A of Richard Harris Subdivision No. 6 recorded in Cabinet B, Slide 340, Official Public Records of Rockwall County, Texas:

THENCE NORTH 04°30'38" WEST a distance of 69.54 feet to a ½ inch iron rod found for corner;

THENCE NORTH 05°42'23" WEST a distance of 29.95 feet to a ½ inch iron rod found for corner;

THENCE NORTH 80°56'29" EAST a distance of 126.45 feet to a ½ iron rod found for corner;

**THENCE NORTH 86°39'04" EAST** a distance **111.01** feet to a ½ inch iron rod found for corner;

**THENCE NORTH 11°14'14" EAST** a distance of **291.65** feet to a ½ inch iron rod found for corner;

THENCE NORTH 11°11'42" EAST a distance of 460.84 feet to a ½ inch iron rod found for the westerly northwest corner of said PARK PLACE WEST PHASE III, ADDITION;

**THENCE** along the north line of said **PARK PLACE WEST PHASE III, ADDITION** as follows:

**SOUTH 72°45'31" EAST** a distance of **940.88** feet to a ½ inch iron rod found for the beginning of a non-tangent curve to the right having a radius of 320.50 feet and a chord bearing of South 16°08'05" West:

**Continuing** said non-tangent curve to the right through a central angle of **02°12'27**" for an arc length of **12.35** feet to a ½ inch iron rod found for corner;

**NORTH 17°08'59" EAST** a distance of **59.00** feet to a ½ inch iron rod found for the beginning of a non-tangent curve to the left having a radius of 379.50 feet and a chord bearing of North 16°00'16" East;

**Continuing** with said non-tangent curve to the left through a central angle of **02°28'02**" for an arc length of **16.35** feet to a  $\frac{1}{2}$  inch iron rod found in the south line of an alley dedication for PARK PLACE PHASE III;

THENCE along the south line of said alley dedication, SOUTH 72°45'31" EAST a distance of **158.05** feet to a ½ inch iron rod found for the beginning of a curve to the right having radius of 40.00 feet and a chord bearing of South 41°02'42" East;

**THENCE** with said curve to the right through a central angle of **63°25'37**" for an arc length of **44.28** feet to a ½ inch iron found for corner;

**THENCE NORTH 80°40'06" EAST** a distance of **20.00** feet to ½ inch iron rod found for corner;

THENCE SOUTH 09°19'54" EAST a distance of 534.46 feet to a ½ inch iron rod found for the southeast corner of said PARK PLACE PHASE III and being located in the north line of DALLAS GARLAND AND NEW ORLEANS RAILROAD (100' wide):

**THENCE** along the south line of said PARK PLACE PHASE III and the north line of said DALLAS GARLAND AND NEW ORLEANS RAILROAD, SOUTH 87°45'58" WEST a distance of 741.38 feet to 1/2 inch iron rod found for the beginning of a curve to the left having a radius of 2915.08 and a chord bearing of South 79°22'43" West;

**THENCE** continuing with the south line of said *PARK PLACE PHASE III* and the north line of said DALLAS GARLAND AND NEW ORLEANS RAILROAD said curve to the left through a central angle of **17°03'11**" for an arc length of **867.62** feet to a ½ inch iron rod found for the southerly southwest corner of said PARK PLACE PHASE III:

THENCE departing the north line of said DALLAS GARLAND AND NEW ORLEANS RAILROAD and continuing with the south line of said PARK PLACE PHASE III, NORTH 04°28'08" WEST a distance of **134.71** feet to a 5/8 inch iron rod set for corner;

THENCE continuing with the south line of said PARK PLACE PHASE III, SOUTH 85°56'53" WEST a distance of 210.88 feet to the PLACE OF BEGINNING;

CONTAINING within these metes and bounds 24.439 acres or 1.064.546 square feet of land more or less.

NOW, THEREFORE, KNOW ALL MEN BY THESE PRESENTS: STATE OF TEXAS COUNTY OF ROCKWALL

We, COLUMBIA DEVELOPMENT COMPANY, LLC, the undersigned owners of the land shown on this plat, and designated herein as PARK PLACE PHASE III ADDITION subdivision to the City of Rockwall, Texas, and whose name is subscribed hereto, hereby dedicate to the use of the public forever all streets, alleys, parks, water courses, drains, easements and public places thereon shown on the purpose and consideration therein expressed. We further certify that all other parties who have a mortgage or lien interest in the PARK PLACE PHASE III ADDITION subdivision have been notified and signed this plat. We understand and do hereby reserve the easement strips shown on this plat for the purposes stated and for the mutual use and accommodation of all utilities desiring to use or using same. We also understand the following:

1. No buildings shall be constructed or placed upon, over, or across the utility easements as described herein.

2. Any public utility shall have the right to remove and keep removed all or part of any buildings, fences, trees, shrubs, or other growths or improvements which in any way endanger or interfere with construction, maintenance or efficiency of their respective system on any of these easement strips; and any public utility shall at all times have the right of ingress or egress to, from and upon the said easement strips for purpose of construction, reconstruction, inspecting, patrolling, maintaining, and either adding to or removing all or part of their respective system without the necessity of, at any time, procuring the permission of anyone.

3. The City of Rockwall will not be responsible for any claims of any nature resulting from or occasioned by the establishment of grade of streets in the subdivision.

4. The developer and subdivision engineer shall bear total responsibility for storm drain improvements.

5. The developer shall be responsible for the necessary facilities to provide drainage patterns and drainage controls such that properties within the drainage area are not adversely affected by storm drainage from the development.

6. No house dwelling unit, or other structure shall be constructed on any lot in this addition by the owner or any other person until the developer and/or owner has complied with all requirements of the Subdivision Regulations of the City of Rockwall regarding improvements with respect to the entire block on the street or streets on which property abuts, including the actual installation of streets with the required base and paving, curb and gutter, water and sewer, drainage structures, storm structures, storm sewers, and alleys, all according to the specifications of the City of Rockwall:

7. Property owner is responsible for maintenance, repair, and replacement of all detention/drainage facilities in easements;

Until an escrow deposit, sufficient to pay for the cost of such improvements, as determined by the city's engineer and/or city administrator, computed on a private commercial rate basis, has been made with the city secretary, accompanied by an agreement signed by the developer and/or owner, authorizing the city to make such improvements at prevailing private commercial rates, or have the same made by a contractor and pay for the same out of the escrow deposit, should the developer and/or owner fail or refuse to install the required improvements within the time stated in such written agreement, but in no case shall the City be obligated to make such improvements itself. Such deposit may be used by the owner and/or developer as progress payments as the work progresses in making such improvements by making certified requisitions to the city secretary, supported by evidence of work done; or

Until the developer and/or owner files a corporate surety bond with the city secretary in a sum equal to the cost of such improvements for the designated area, guaranteeing the installation thereof within the time stated in the bond, which time shall be fixed by the city council of the City of Rockwall.

We further acknowledge that the dedications and/or exaction's made herein are proportional to the impact of the Subdivision upon the public services required in order that the development will comport with the present and future growth needs of the City; We, my (our) successors and assigns hereby waive any claim, damage, or cause of action that We may have as a result of the dedication of exactions made herein.

COLUMBIA DEVELOPMENT COMPANY, LLC

Name: Title:

STATE OF TEXAS COUNTY OF ROCKWALL

Before me, the undersigned authority, on this day personally appeared \_\_\_\_ , known to me to be the person whose name is subscribed to the foregoing instrument, and acknowledged to me that he executed the same for the purpose and consideration therein stated.

Given upon my hand and seal of office this \_\_\_\_\_ day of \_\_\_\_\_

Notary Public in and for the State of Texas

RECOMMENDED FOR FINAL A	PPROVAL
Planning and Zoning Commiss	ion Date
APPROVED	
	e and foregoing plat of an addition Rockwall on the day of
	unless the approved plat for such (as, within one hundred eighty (1)
WITNESS OUR HANDS, this	day of
Mayor, City of Rockwall	City Secretary

. 2019

on to the City of Rockwall, Texas, was approved by . 2019

addition is recorded in the office of the County 80) days from said date of final approval.

, 2019.

City Engineer

#### SURVEYOR'S CERTIFICATE

NOW, THEREFORE KNOW ALL MEN BY THESE PRESENTS:

THAT I, Austin J. Bedford, do hereby certify that I prepared this plat from an actual and accurate survey of the land, and that the corner monuments shown thereon were properly placed under my personal supervision.

"Preliminary, this document shall not be recorded for any purpose and shall not be used or viewed or relied upon as a final survey document"

Austin J. Bedford Registered Professional Land Surveyor No. 4132 jay@ajbedfordgroup.com A.J. Bedford Group, Inc. 301 North Alamo Road Rockwall, Texas 75087

> Case No.: P AMENDING PLAT PARK PLACE WEST PHASE III ADDITION BEING 85 LOTS ON 24.439 ACRES OF LAND LOCATED IN THE R. BALLARD SURVEY, ABSTRACT NO. 29 CITY OF ROCKWALL, ROCKWALL COUNTY, TEXAS

BEING A REPLAT OF PARK PLACE PHASE III ADDITION, RECORDED IN CABINET J, SLIDE 345 -347, PLAT RECORDS, ROCKWALL COUNTY, TEXAS AND LOCATED IN B. J. LEWIS SURVEY, ABSTRACT NO. 225 CITY OF ROCKWALL, ROCKWALL COUNTY, TEXAS



Engineer: TOMDEN ENGINEERING, L.L.P. 214-679-1679 tjones@tomden.con



### CITY OF ROCKWALL

PLANNING AND ZONING COMMISSION CASE MEMO

PLANNING AND ZONING DEPARTMENT 385 S. GOLIAD STREET • ROCKWALL, TX 75087 PHONE: (972) 771-7745 • EMAIL: PLANNING@ROCKWALL.COM

TO:	Planning and Zoning Commission
DATE:	April 30, 2019
APPLICANT:	Mike Samples
CASE NUMBER:	P2019-019; Lot 11, Block A, 205 Business Park Addition

#### <u>SUMMARY</u>

Consider a request by Mike Samples for the approval of a final plat for Lot 11, Block A, 205 Business Park Addition being a 1.50-acre tract of land identified as Tract 2-16 of the J. R. Johnson Survey, Abstract No. 128, City of Rockwall, Rockwall County, Texas, zoned Heavy Commercial (HC) District, addressed as 125 National Drive, and take any action necessary.

#### PLAT INFORMATION

- ☑ The objective of this request is to final plat Lot 11, Block A, of the 205 Business Park Addition for the purpose of constructing a 4,837 SF metal building, and to add the necessary drainage easements for the development of this site. The subject property is a 1.50-acre tract of land identified as Tract 2-16 of the J. R. Johnson Survey, Abstract No. 128 and is addressed as 125 National Drive. According to the City's historic zoning maps, the property has been zoned Heavy Commercial (HC) District since at least April 5, 2005.
- ☑ On August 31, 1999, the City Council approved an ordinance [*i.e. Ordinance No. 99-33*] annexing the subject property, and other properties along National Drive.
- ☑ On July 10, 2018, the Planning and Zoning Commission approved a site plan [*i.e. Case No. SP2018-018*] and forwarded a recommendation of approval for certain variances associated with the material composition and articulation of the structure. These variances were approved by the City Council on July 16, 2018.
- ☑ The surveyor has completed the majority of the technical revisions requested by staff, and this plat conforming to the requirements for final plats as stated in the Subdivision Ordinance in the Municipal Code of Ordinances -- is recommended for conditional approval pending the completion of final technical modifications and submittal requirements.
- ☑ Conditional approval of this plat by the City Council shall constitute approval subject to the conditions stipulated in the *Conditions of Approval* section below.
- ☑ With the exception of the items listed in the *Conditions of Approval* section of this case memo, this plat is in substantial compliance with the requirements of the *Subdivision Ordinance* in the *Municipal Code of Ordinances*.

#### CONDITIONS OF APPROVAL

If the Planning and Zoning Commission chooses to recommend approval of the final plat for *Lot 11, Block A, 205 Business Park Addition,* staff would propose the following conditions of approval:

- (1) All technical comments from the Engineering, Planning and Fire Departments shall be addressed prior to the filing of this plat;
- (2) Any construction resulting from the approval of this site plan shall conform to the requirements set forth by the Unified Development Code (UDC), the International Building Code (IBC), the Rockwall Municipal Code of Ordinances, city adopted engineering and fire codes and with all other applicable regulatory requirements administered and/or enforced by the state and federal government.

### **City of Rockwall**

### Project Plan Review History



Project Name Type Subtype	P2019-019 Lot 11, Block A, 205 Busine PLAT FINAL P&Z HEARING	ess Park	Owne Appli		K, PARTNERS LTD E SAMPLES		Applied Approved Closed Expired Status	4/16/2019 4/25/2019	LM DG
Site Address 125 NATIONAL DR		<b>City, State Zi</b> ROCKWALL,	•				Zoning		
Subdivision		<b>Tract</b> 2-16		Block	x Lot No 2-16	Parcel No 0128-0000-0002	General Pla -16-0R	n	
Type of Review / Not	tes Contact	Sent	Due	Received	Elapsed Status		Remarks		
Type of Review / Not BUILDING	tes Contact Russell McDowell	Sent 4/16/2019	Due 4/23/2019	Received 4/18/2019	Elapsed Status 2 APPRO	VED	Remarks		
BUILDING ENGINEERING (4/18/2019 11:3	Russell McDowell Sarah Hager 36 AM SH)	4/16/2019 4/16/2019	4/23/2019 4/23/2019	4/18/2019 4/18/2019	2 APPRO 2 COMM	ENTS		ns in easemen	
BUILDING ENGINEERING (4/18/2019 11:3	Russell McDowell Sarah Hager	4/16/2019 4/16/2019 be responsible	4/23/2019 4/23/2019	4/18/2019 4/18/2019 renance, repa	2 APPRO 2 COMM	ENTS n of all drainage and		ns in easemen	ts."
BUILDING ENGINEERING (4/18/2019 11:3 Note 4 should re	Russell McDowell Sarah Hager 36 AM SH) ead, "Property owner shall	4/16/2019 4/16/2019 be responsible 4/16/2019	4/23/2019 4/23/2019 for all maint	4/18/2019 4/18/2019 cenance, repa 4/22/2019	2 APPRO 2 COMM ir, and reconstructio	ENTS n of all drainage and VED		ns in easemen	ts."

Type of Review / Notes Contact

Due

Remarks

Consider a request by Mike Samples for the approval of a final plat for Lot11, Block A, 205 Business Park Addition being a 1.50-acre tract of land identified as Tract 2-16 of the J. R. Johnson Survey, Abstract No. 128, City of Rockwall, Rockwall County, Texas, zoned Heavy Commercial (HC) District, addressed as 125 National Drive, and take any action necessary.

Received

The following staff comments are to be addressed and resubmitted no later than Tuesday May 7, 2019. Please provide one (1) large copy [24" X 36" FOLDED] and one PDF version for a final review by staff:

\*\* Planning Department General Comments to be addressed:

 The final plat shall conform to all standards and requirements of the Unified Development Code(UDC), the staff comments provided by the Planning Engineering, Building Inspection, and Fire Departments as indicated in this Project Plan Review document
 Provide a label indicating "Case No. P2019-019" on the lower right corner on all pages of the revised final plat submittal
 Correct Title Block to read as follows:
 Final Plat
 Lot 11, Block A, 205 Business Park Addition
 being a 1.50-acres or 65,338 SF (1-Lot),
 Identifed as Tract2-16 of the J.R. Johnson Survey, A-128
 An Addition to the City of Rockwall, Rockwall County, Texas

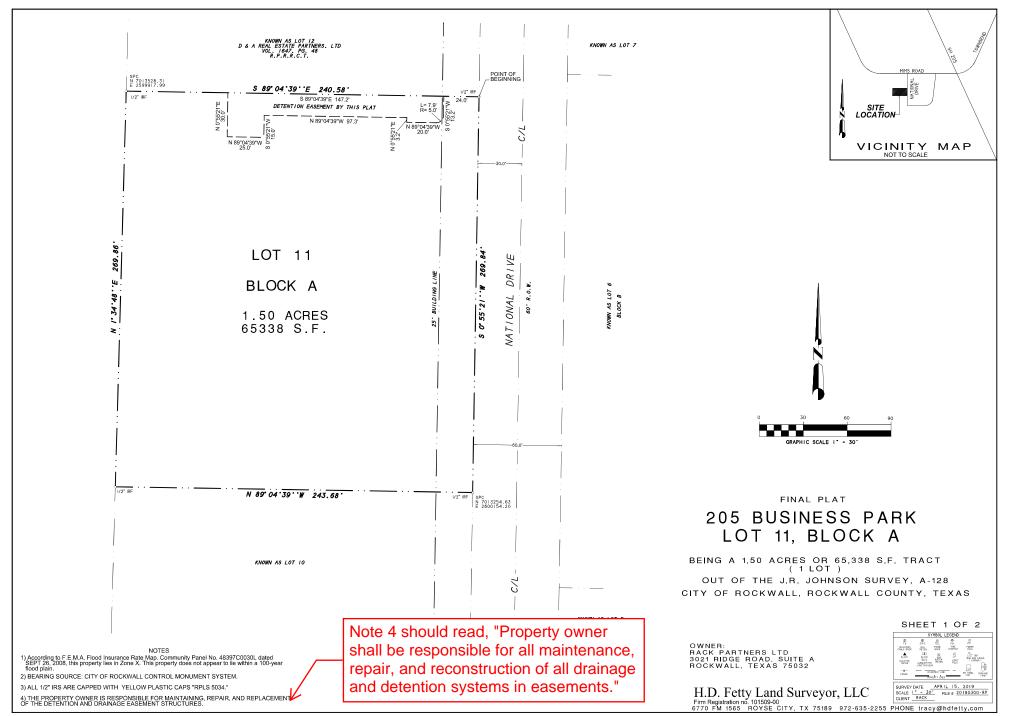
\*\*As a note and once the plat has been approved by the Planning and Zoning Commission and City Council, all staff comments are to be addressed and all revisions resubmitted and approved (by staff) prior to plat submittal on mylar for filing purposes. \*\*

Although this case is scheduled for consent, staff recommends thata representative be present for the meetings as listed below. If you have any questions regarding this case, please feelfree to contact David Gonzales, AICP with the Planning Department at 972-771-7745.

Scheduled Meeting Dates to Attend

Planning - Consent Agenda: April 30, 2019 (Tuesday at 6:00p.m.)

City Council - Consent Agenda: May 6, 2019 (Monday at 6:00 p.m.)



#### OWNER'S CERTIFICATE (Public Dedication)

STATE OF TEXAS COUNTY OF ROCKWALL

WHEREAS RACK PARTNERS LTD, BEING THE OWNER OF A TRACT OF land in the County of Rockwall, State of Texas, said tract being described as follows:

All that certain lot, tract or parcel of land situated in the J.R. JOHNSON SURVEY, ABSTRACT NO. 126, City of Rockwall, Rockwall County, Texas, and being known as Lot J.H. Block A of ROCKWALL 205 BUSINESS PARK ADDITION, and being the same fract of land as described in a Warramy deed to RACK PARTNERS LTD, dated September 14, 2006 and being recorded in Volume 4757, Page 139 of the Real Property Records of Rockwall County, Texas, and being more particularly described as follows:

BEGINNING at 1/2" iron rod found for corner in the west right-of-way line of National Drive, a 60 foot right-of-way at the northeast corner of Lot 11, Block A, said Rack Partners LTD tract;

THENCE S. 00 deg. 55 min. 21 sec. W. along said right-of-way line, a distance of 269.84 feet to a 1/2" iron rod found for corner.

THENCE N. 89 deg. 04 min. 39 sec. W. along the south line of Lot 11, a distance of 243.68 feet to a 1/2" iron rod found for corner at the southwest corner of Lot 11;

THENCE N. 01 deg. 34 min. 48 sec. E. a distance of 269.86 feet to a 1/2" iron rod found for corner at the northwest corner of Lot 11;

THENCE S. 89 deg. 04 min. 39 sec. E. along the north line of Lot 3, a distance of 240.58 feet to the POINT OF BEGINNING and containing 65,338 square feet or 1.50 acres of land.

NOW, THEREFORE, KNOW ALL MEN BY THESE PRESENTS:

STATE OF TEXAS COUNTY OF ROCKWALL

Life undersigned exerts of the band shown on this plat, and designated herein as 2006 BUSINESS. PARK L. OT J. BLOCK A, and Addiunt to the City of Rocknet (Fasts, and whose name is subscribed hereito, hereby dedicate to the use of the public forever all streets, alleys, parts, water courses, drains, easements and public places thereon shown on the purpose and consideration therein expressed. I further certify that all other parties who have a mortgage or lien interest in the subdivision have been notified and signed this plat.

I understand and do hereby reserve the easement strips shown on this plat for the purposes stated and for the mutual use and accommodation of all utilities desiring to use or using same.

Lalso understand the following:

No buildings shall be constructed or placed upon, over, or across the utility easements as described herein.

2. Any public utility shall have the right to remove and keep removed all or part of any buildings, tences, trees, shrubs, or other growths or improvements which in any way endarger or interfere with construction, maintenance or efficiency of the trespective system on any of these easement strips, and any public utility shall at all times have the right of ingress or egress to, from and upon the said easement strips, for purpose of construction, reconstruction, many buildings, buildings, which are the right of ingress or encoded to the said easement strips, for purpose of construction, reconstruction, respective system without the necessity of, at any time, procuring the permission of anyone.

The City of Rockwall will not be responsible for any claims of any nature resulting from or occasioned by the establishment of grade of streets in the subdivision.

The developer and subdivision engineer shall bear total responsibility for storm drain improvements

5 The developer shall be responsible for the necessary facilities to provide drainage patterns and drainage controls such that properties within the drainage area are not adversely affected by storm drainage from the development.

No house dwelling unit, or other structure shall be constructed on any lot in this 5 details of house availing allic, do the resolucit and an obscolution of the data of the specific and th

Unlil an escrow deposit, sufficient to pay for twowar, of Unlil an escrow deposit, sufficient to pay for the cost of such improvements, as determined by the city's engineer and/or city administrator, computed on a private commercial rate basis, has been made with the city secretary, accompanied by an agreement signed by the developer and/or or have the same made by a contractor and pay for the same out of the escrow deposit. Should the developer an d/or owner fail or refuse to install the required improvements within the time stated in such written agreement, but in no case shall the City be obligated to make such improvements itself. Such deposit may be used by the owner and/or developer as progress payments as the work progresses in making such improvements by making certified requisitions to the city secretary. Supported by evidence of work done; or

Until the developer and/or owner files a corporate surety bond with the city secretary in a sum equal to the cost of such improvements for the designated area, guaranteeing the installation thereof within the time stated in the bond, which time shall be fixed by the city council of the City of Rockwall.

I further acknowledge that the dedications and/or exaction's made herein are proportional to the impact of the subdivision upon the public services required in order that the development will comport with the present and future growth meeds of the City ( 1 my successors and assigns hereby waive any claim, damage, or cause of action that I may have as a result of the dedication of exaction's made herein.

DAVID OSBORN

#### STATE OF TEXAS COUNTY OF ROCKWALL

Before me, the undersigned authority, on this day personally appeared DAVID OSBORN known to me to be the person whose name is subscribed to the foregoing instrument, and acknowledged to me that he executed the same for the purpose and consideration therein stated.

Given upon my hand a	ind seal of office this	s day of	

Notary Public in and for the State of Texas My Commission Expires: NOTE: It shall be the policy of the City of Rockwall to withhold issuing building permits until all streets, water, sewer and storm drainage systems have been accepted by the City. The approval of a plat by the City does not consitule any representation, assurance or guarantee that any building within such plat shall be approved, authorized or permit therefore issued, as required under Ordnance 83-54.

SURVEYOR'S CERTIFICATE NOW, THEREFORE KNOW ALL MEN BY THESE PRESENTS: THAT I, Harold D. Fetty, III, R.P.L.S. No. 5034, do hereby certify that I prepared this plat from an actual and accurate survey of the land, and that the corner monuments shown thereon were properly placed under my personal supervision. Harold D. Fetty, III Registered Professional Land Surveyor No. 5034 RECOMMENDED FOR FINAL APPROVAL Planning and Zoning Commission Date APPROVED I hereby certify that the above and foregoing plat of 205 BUSINESS PARK, LOT 11, BLOCK A, an addition to the City of Rockwall, Texas, and addition to the City of Rockwall, Texas, was approved by the City council of the City of Rockwall on the \_\_\_\_\_ day of \_\_\_\_\_. This approval shall be invalid unless the approved plat for such addition is recorded in the office of the County Clerk of Rockwall, County, Texas, within one hundred eighty (180) days from said date of final approval. Said addition shall be subject to all the requirements of the Subdivision Regulations of the City of Rockwall. WITNESS OUR HANDS, this \_\_\_\_\_ day of \_\_ Mayor City of Rockwall City Secretary City of Rockwall

City Engineer

#### FINAL PLAT

Date

#### 205 BUSINESS PARK LOT 11. BLOCK A

BEING A 1.50 ACRES OR 65,338 S.F. TRACT ( 1 LOT ) OUT OF THE J.R. JOHNSON SURVEY, A-128 CITY OF ROCKWALL, ROCKWALL COUNTY, TEXAS

SHEET	2	OF	2
-------	---	----	---



H.D. Fetty Land Surveyor, LLC



Firm Registration no. 101509-00 6770 FM 1565 ROYSE CITY, TX 75189 972-635-2255 PHONE tracy@hdfetty.com





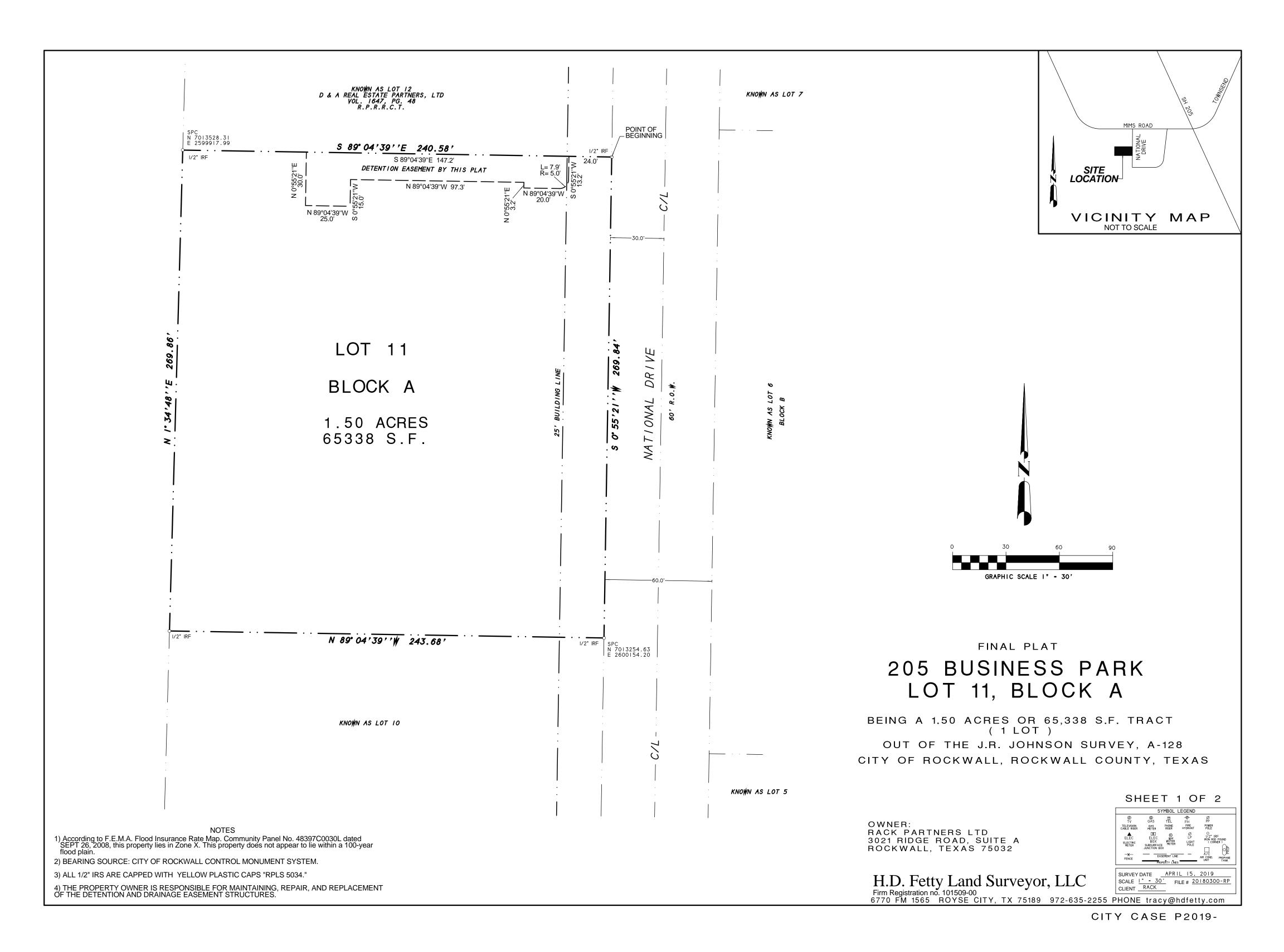
### City of Rockwall Planning & Zoning Department 385 S. Goliad Street

Rockwall, Texas 75032 (P): (972) 771-7745

(W): www.rockwall.com

The City of Rockwall GIS maps are continually under development and therefore subject to change without notice. While we endeavor to provide timely and accurate information, we make no guarantees. The City of Rockwall makes no warranty, express or implied, including warranties of merchantability and fitness for a particular purpose. Use of the information is the sole responsibility of the user.





#### OWNER'S CERTIFICATE (Public Dedication)

#### STATE OF TEXAS COUNTY OF ROCKWALL

WHEREAS RACK PARTNERS LTD, BEING THE OWNER OF A TRACT OF land in the County of Rockwall, State of Texas, said tract being described as follows:

All that certain lot, tract or parcel of land situated in the J.R. JOHNSON SURVEY, ABSTRACT NO. 126, City of Rockwall, Rockwall County, Texas, and being known as Lot 11, Block A of ROCKWALL 205 BUSINESS PARK ADDITION, and being the same tract of land as described in a Warramty deed to RACK PARTNERS LTD, dated September 14, 2006 and being recorded in Volume 4757, Page 139 of the Real Property Records of Rockwall County, Texas, and being more particularly described as follows:

BEGINNING at 1/2" iron rod found for corner in the west right-of-way line of National Drive, a 60 foot right-of-way at the northeast corner of Lot 11, Block A, said Rack Partners LTD tract;

THENCE S. 00 deg. 55 min. 21 sec. W. along said right-of-way line, a distance of 269.84 feet to a 1/2" iron rod found for corner;

THENCE N. 89 deg. 04 min. 39 sec. W. along the south line of Lot 11, a distance of 243.68 feet to a 1/2" iron rod found for corner at the southwest corner of Lot 11;

THENCE N. 01 deg. 34 min. 48 sec. E. a distance of 269.86 feet to a 1/2" iron rod found for corner at the northwest corner of Lot 11:

THENCE S. 89 deg. 04 min. 39 sec. E. along the north line of Lot 3, a distance of 240.58 feet to the POINT OF BEGINNING and containing 65,338 square feet or 1.50 acres of land.

NOW, THEREFORE, KNOW ALL MEN BY THESE PRESENTS:

## STATE OF TEXAS COUNTY OF ROCKWALL

I the undersigned owner of the land shown on this plat, and designated herein as 205 BUSINESS PARK, LOT 11, BLOCK A, an Addition to the City of Rockwall, Texas, and whose name is subscribed hereto, hereby dedicate to the use of the public forever all streets, alleys, parks, water courses, drains, easements and public places thereon shown on the purpose and consideration therein expressed. I further certify that all other parties who have a mortgage or lien interest in the subdivision have been notified and signed this plat.

I understand and do hereby reserve the easement strips shown on this plat for the purposes stated and for the mutual use and accommodation of all utilities desiring to use or using same.

#### I also understand the following;

1. No buildings shall be constructed or placed upon, over, or across the utility easements as described herein.

2. Any public utility shall have the right to remove and keep removed all or part of any buildings, fences, trees, shrubs, or other growths or improvements which in any way endanger or interfere with construction, maintenance or efficiency of their respective system on any of these easement strips; and any public utility shall at all times have the right of ingress or egress to, from and upon the said easement strips for purpose of construction, reconstruction, inspecting, patrolling, maint aining, and either adding to or removing all or part of their respective system without the necessity of, at any time, procuring the permission of anyone.

3. The City of Rockwall will not be responsible for any claims of any nature resulting from or occasioned by the establishment of grade of streets in the subdivision.

4. The developer and subdivision engineer shall bear total responsibility for storm drain improvements.

5. The developer shall be responsible for the necessary facilities to provide drainage patterns and drainage controls such that properties within the drainage area are not adversely affected by storm drainage from the development.

6. No house dwelling unit, or other structure shall be constructed on any lot in this addition by the owner or any other person until the developer and/or owner has complied with all requirements of the Subdivision Regulations of the City of Roc kwall regarding improvements with respect to the entire block on the street or streets on which property abuts, including the actual installation of streets with the required base and paving, curb and gutter, water and sewer, drainage structures, sto rm structures, storm sewers, and alleys, all according to the specifications of the City of Rockwall; or

Until an escrow deposit, sufficient to pay for the cost of such improvements, as determined by the city's engineer and/or city administrator, computed on a private commercial rate basis, has been made with the city secretary, accompanied by an agreement signed by the developer and/or owner, authorizing the city to make such improvements at prevailing private commercial rates, or have the same made by a contractor and pay for the same out of the escrow deposit, should the developer an d/or owner fail or refuse to install the required improvements within the time stated in such written agreement, but in no case shall the City be obligated to make such improvements itself. Such deposit may be used by the owner and/or developer as p rogress payments as the work progresses in making such improvements by making certified requisitions to the city secretary, supported by evidence of work done; or

Until the developer and/or owner files a corporate surety bond with the city secretary in a sum equal to the cost of such improvements for the designated area, guaranteeing the installation thereof within the time stated in the bond, which time shall be fixed by the city council of the City of Rockwall.

I further acknowledge that the dedications and/or exaction's made herein are proportional to the impact of the subdivision upon the public services required in order that the development will comport with the present and future growth needs of the City; I, my successors and assigns hereby waive any claim, damage, or cause of action that I may have as a result of the dedication of exaction's made herein.

## DAVID OSBORN FOR RACK PARTNERS LTD

### STATE OF TEXAS COUNTY OF ROCKWALL

Before me, the undersigned authority, on this day personally appeared DAVID OSBORN known to me to be the person whose name is subscribed to the foregoing instrument, and acknowledged to me that he executed the same for the purpose and consideration therein stated.

Given upon my hand and seal of office this \_\_\_\_\_day of \_

Notary Public in and for the State of Texas

My Commission Expires:

NOTE: It shall be the policy of the City of Rockwall to withhold issuing building permits until all streets, water, sewer and storm drainage systems have been accepted by the City. The approval of a plat by the City does not constitute any representa tion, assurance or guarantee that any building within such plat shall be approved, authorized or permit therefore issued, as required under Ordinance 83-54.

NOW, THEREFORE KNOW ALL	'S CERTIFICATE L MEN BY THESE PRESENTS:	
THAT I, Harold D. Fetty, III, R.P.	L.S. No. 5034, do hereby certify that	I prepared this plat onuments shown thereon
were properly placed under my p	bersonal supervision.	OF TE
		C REGISTER RO
Harold D. Fetty, III Registered Professional Land Su		HAROLD D. FETTY III
		Softess Vor
		VO SURVEY DA
RECOMMENDED FOR FINAL A	APPROVAL	
Dianning and Zaning Commissi	on Data	-
Planning and Zoning Commission	on Date	
APPRO		
an addition to the City of Rockwal was approved by the City Council	d foregoing plat of 205 BUSINESS P/ II, Texas, an addition to the City of R I of the City of Rockwall on the da	ockwall, Texas, ay of,
This approval shall be invalid unle office of the County Clerk of Rock	ess the approved plat for such additio wall, County, Texas, within one hund	n is recorded in the Ired eighty (180) days
Said addition shall be subject to a	all the requirements of the Subdivisior	
City of Rockwall.		
WITNESS OUR HANDS, this	day of ,	·
Mayor, City of Rockwall	City Secretary City	of Rockwall
City Engineer	Date	
City Engineer		
	FINAL PLAT	
		PARK
205 E	FINAL PLAT	
205 E LOT	FINAL PLAT BUSINESS 11, BLOC	CKA
205 E LOT	FINAL PLAT	CKA
205 E LOT BEING A 1.50	FINAL PLAT BUSINESS 11, BLOC	CK A 338 S.F. TRACT
205 E LOT BEING A 1.50 OUT OF T	FINAL PLAT <b>BUSINESS</b> <b>11, BLOC</b> 0 ACRES OR 65,3 ( 1 LOT ) THE J.R. JOHNSON	CK A 338 S.F. TRACT
205 E LOT BEING A 1.50 OUT OF T	FINAL PLAT <b>BUSINESS</b> <b>11, BLOC</b> 0 ACRES OR 65,3 ( 1 LOT ) THE J.R. JOHNSON	<b>CK A</b> 338 S.F. TRACT N SURVEY, A-128
205 E LOT BEING A 1.50 OUT OF T	FINAL PLAT <b>BUSINESS</b> <b>11, BLOC</b> 0 ACRES OR 65,3 ( 1 LOT ) THE J.R. JOHNSON	<b>CK A</b> 338 S.F. TRACT N SURVEY, A-128
205 E LOT BEING A 1.50 OUT OF T CITY OF ROC	FINAL PLAT <b>BUSINESS</b> <b>11, BLOC</b> 0 ACRES OR 65,3 ( 1 LOT ) THE J.R. JOHNSON	CK A 338 S.F. TRACT N SURVEY, A-128 ALL COUNTY, TEXAS SHEET 2 OF 2 SHEET 2 OF 2
DWNER: RACK PARTNER	FINAL PLAT <b>SUSINESS</b> <b>JUSINESS</b> <b>JUSINESS</b> <b>JUSINES</b> <b>O</b> ACRES OR 65,3 ( 1 LOT ) THE J.R. JOHNSON KWALL, ROCKWA	SAR S.F. TRACT N SURVEY, A-128 ALL COUNTY, TEXAS SHEET 2 OF 2 SHEET 2 OF 2
OWNER:	FINAL PLAT <b>SUSINESS</b> <b>JUSINESS</b> <b>JUSINESS</b> <b>JUSINES</b> <b>JUSINE</b> <b>JUSINE</b> <b>JUSINE</b> <b>JUSINE</b> <b>JUSINE</b> <b>JUSINE</b> <b>JUSINE</b> <b>JUSINE</b> <b>JUSINE</b> <b>JUSINE</b> <b>JUSINE</b> <b>JUSINE</b> <b>JUSINE</b> <b>JUSINE</b> <b>JUSINE</b> <b>JUSINE</b> <b>JUSINE</b> <b>JUSINE</b> <b>JUSINE</b> <b>JUSINE</b> <b>JUSINE</b> <b>JUSINE</b> <b>JUSINE</b> <b>JUSINE</b> <b>JUSINE</b> <b>JUSINE</b> <b>JUSINE</b> <b>JUSINE</b> <b>JUSINE</b> <b>JUSINE</b> <b>JUSINE</b> <b>JUSINE</b> <b>JUSINE</b> <b>JUSINE</b> <b>JUSINE</b> <b>JUSINE</b> <b>JUSINE</b> <b>JUSINE</b> <b>JUSINE</b> <b>JUSINE</b> <b>JUSINE</b> <b>JUSINE</b> <b>JUSINE</b> <b>JUSINE</b> <b>JUSINE</b> <b>JUSINE</b> <b>JUSINE</b> <b>JUSINE</b> <b>JUSINE</b> <b>JUSINE</b> <b>JUSINE</b> <b>JUSINE</b> <b>JUSINE</b> <b>JUSINE</b> <b>JUSINE</b> <b>JUSINE</b> <b>JUSINE</b> <b>JUSINE</b> <b>JUSINE</b> <b>JUSINE</b> <b>JUSINE</b> <b>JUSINE</b> <b>JUSINE</b> <b>JUSINE</b> <b>JUSINE</b> <b>JUSINE</b> <b>JUSINE</b> <b>JUSINE</b> <b>JUSINE</b> <b>JUSINE</b> <b>JUSINE</b> <b>JUSINE</b> <b>JUSINE</b> <b>JUSINE</b> <b>JUSINE</b> <b>JUSINE</b> <b>JUSINE</b> <b>JUSINE</b> <b>JUSINE</b> <b>JUSINE</b> <b>JUSINE</b> <b>JUSINE</b> <b>JUSINE</b> <b>JUSINE</b> <b>JUSINE</b> <b>JUSINE</b> <b>JUSINE</b> <b>JUSINE</b> <b>JUSINE</b> <b>JUSINE</b> <b>JUSINE</b> <b>JUSINE</b> <b>JUSINE</b> <b>JUSINE</b> <b>JUSINE</b> <b>JUSINE</b> <b>JUSINE</b> <b>JUSINE</b> <b>JUSINE</b> <b>JUSINE</b> <b>JUSINE</b> <b>JUSINE</b> <b>JUSINE</b> <b>JUSINE</b> <b>JUSINE</b> <b>JUSINE</b> <b>JUSINE</b> <b>JUSINE</b> <b>JUSINE</b> <b>JUSINE</b> <b>JUSINE</b> <b>JUSINE</b> <b>JUSINE</b> <b>JUSINE</b> <b>JUSINE</b> <b>JUSINE</b> <b>JUSINE</b> <b>JUSINE</b> <b>JUSINE</b> <b>JUSINE</b> <b>JUSINE</b> <b>JUSINE</b> <b>JUSINE</b> <b>JUSINE</b> <b>JUSINE</b> <b>JUSINE</b> <b>JUSINE</b> <b>JUSINE</b> <b>JUSINE</b> <b>JUSINE</b> <b>JUSINE</b> <b>JUSINE</b> <b>JUSINE</b> <b>JUSINE</b> <b>JUSINE</b> <b>JUSINE</b> <b>JUSINE</b> <b>JUSINE</b> <b>JUSINE</b> <b>JUSINE</b> <b>JUSINE</b> <b>JUSINE</b> <b>JUSINE</b> <b>JUSINE</b> <b>JUSINE</b> <b>JUSINE</b> <b>JUSINE</b> <b>JUSINE</b> <b>JUSINE</b> <b>JUSINE</b> <b>JUSINE</b> <b>JUSINE</b> <b>JUSINE</b> <b>JUSINE</b> <b>JUSINE</b> <b>JUSINE</b> <b>JUSINE</b> <b>JUSINE</b> <b>JUSINE</b> <b>JUSINE</b> <b>JUSINE</b> <b>JUSINE</b> <b>JUSINE</b> <b>JUSINE</b> <b>JUSINE</b> <b>JUSINE</b> <b>JUSINE</b> <b>JUSINE</b> <b>JUSINE</b> <b>JUSINE</b> <b>JUSINE</b> <b>JUSINE</b> <b>JUSINE</b> <b>JUSINE</b> <b>JUSINE</b> <b>JUSINE</b> <b>JUSINE</b> <b>JUSINE</b> <b>JUSINE</b> <b>JUSINE</b> <b>JUSINE</b> <b>JUSINE</b> <b>JUSINE</b> <b>JUSINE</b> <b>JUSINE</b> <b>JUSINE</b> <b>JUSINE</b> <b>JUSINE</b> <b>JUSINE</b> <b>JUSINE</b> <b>JUSINE</b> <b>JUSINE</b> <b>JUSINE</b> <b>JUSINE</b> <b>JUSINE</b> <b>JUSINE</b> <b>JUSINE</b> <b>JUSINE</b> <b>JUSINE</b>	CK A 338 S.F. TRACT N SURVEY, A-128 ALL COUNTY, TEXAS SHEET 2 OF 2 SHEET 2 OF 2 SHEET 2 OF 2 SHEET 2 OF 2
OWNER: RACK PARTNER 3021 RIDGE RO ROCKWALL, TE	FINAL PLAT <b>SUSINESS</b> <b>JUSINESS</b> <b>JUSINESS</b> <b>JUSINES</b> <b>JUSINE</b> <b>JUSINE</b> <b>JUSINE</b> <b>JUSINE</b> <b>JUSINE</b> <b>JUSINE</b> <b>JUSINE</b> <b>JUSINE</b> <b>JUSINE</b> <b>JUSINE</b> <b>JUSINE</b> <b>JUSINE</b> <b>JUSINE</b> <b>JUSINE</b> <b>JUSINE</b> <b>JUSINE</b> <b>JUSINE</b> <b>JUSINE</b> <b>JUSINE</b> <b>JUSINE</b> <b>JUSINE</b> <b>JUSINE</b> <b>JUSINE</b> <b>JUSINE</b> <b>JUSINE</b> <b>JUSINE</b> <b>JUSINE</b> <b>JUSINE</b> <b>JUSINE</b> <b>JUSINE</b> <b>JUSINE</b> <b>JUSINE</b> <b>JUSINE</b> <b>JUSINE</b> <b>JUSINE</b> <b>JUSINE</b> <b>JUSINE</b> <b>JUSINE</b> <b>JUSINE</b> <b>JUSINE</b> <b>JUSINE</b> <b>JUSINE</b> <b>JUSINE</b> <b>JUSINE</b> <b>JUSINE</b> <b>JUSINE</b> <b>JUSINE</b> <b>JUSINE</b> <b>JUSINE</b> <b>JUSINE</b> <b>JUSINE</b> <b>JUSINE</b> <b>JUSINE</b> <b>JUSINE</b> <b>JUSINE</b> <b>JUSINE</b> <b>JUSINE</b> <b>JUSINE</b> <b>JUSINE</b> <b>JUSINE</b> <b>JUSINE</b> <b>JUSINE</b> <b>JUSINE</b> <b>JUSINE</b> <b>JUSINE</b> <b>JUSINE</b> <b>JUSINE</b> <b>JUSINE</b> <b>JUSINE</b> <b>JUSINE</b> <b>JUSINE</b> <b>JUSINE</b> <b>JUSINE</b> <b>JUSINE</b> <b>JUSINE</b> <b>JUSINE</b> <b>JUSINE</b> <b>JUSINE</b> <b>JUSINE</b> <b>JUSINE</b> <b>JUSINE</b> <b>JUSINE</b> <b>JUSINE</b> <b>JUSINE</b> <b>JUSINE</b> <b>JUSINE</b> <b>JUSINE</b> <b>JUSINE</b> <b>JUSINE</b> <b>JUSINE</b> <b>JUSINE</b> <b>JUSINE</b> <b>JUSINE</b> <b>JUSINE</b> <b>JUSINE</b> <b>JUSINE</b> <b>JUSINE</b> <b>JUSINE</b> <b>JUSINE</b> <b>JUSINE</b> <b>JUSINE</b> <b>JUSINE</b> <b>JUSINE</b> <b>JUSINE</b> <b>JUSINE</b> <b>JUSINE</b> <b>JUSINE</b> <b>JUSINE</b> <b>JUSINE</b> <b>JUSINE</b> <b>JUSINE</b> <b>JUSINE</b> <b>JUSINE</b> <b>JUSINE</b> <b>JUSINE</b> <b>JUSINE</b> <b>JUSINE</b> <b>JUSINE</b> <b>JUSINE</b> <b>JUSINE</b> <b>JUSINE</b> <b>JUSINE</b> <b>JUSINE</b> <b>JUSINE</b> <b>JUSINE</b> <b>JUSINE</b> <b>JUSINE</b> <b>JUSINE</b> <b>JUSINE</b> <b>JUSINE</b> <b>JUSINE</b> <b>JUSINE</b> <b>JUSINE</b> <b>JUSINE</b> <b>JUSINE</b> <b>JUSINE</b> <b>JUSINE</b> <b>JUSINE</b> <b>JUSINE</b> <b>JUSINE</b> <b>JUSINE</b> <b>JUSINE</b> <b>JUSINE</b> <b>JUSINE</b> <b>JUSINE</b> <b>JUSINE</b> <b>JUSINE</b> <b>JUSINE</b> <b>JUSINE</b> <b>JUSINE</b> <b>JUSINE</b> <b>JUSINE</b> <b>JUSINE</b> <b>JUSINE</b> <b>JUSINE</b> <b>JUSINE</b> <b>JUSINE</b> <b>JUSINE</b> <b>JUSINE</b> <b>JUSINE</b> <b>JUSINE</b> <b>JUSINE</b> <b>JUSINE</b> <b>JUSINE</b> <b>JUSINE</b> <b>JUSINE</b> <b>JUSINE</b> <b>JUSINE</b> <b>JUSINE</b> <b>JUSINE</b> <b>JUSINE</b> <b>JUSINE</b> <b>JUSINE</b> <b>JUSINE</b> <b>JUSINE</b> <b>JUSINE</b> <b>JUSINE</b> <b>JUSINE</b> <b>JUSINE</b> <b>JUSINE</b> <b>JUSINE</b> <b>JUSINE</b> <b>JUSINE</b> <b>JUSINE</b> <b>JUSINE</b> <b>JUSINE</b> <b>JUSINE</b> <b>JUSINE</b> <b>JUSINE</b> <b>JUSINE</b> <b>JUSINE</b> <b>JUSINE</b> <b>JUSINE</b> <b>JUSINE</b> <b>JUSINE</b> <b>JUSINE</b> <b>JUSINE</b> <b>JUSINE</b> <b>JUSINE</b>	SAR S.F. TRACT SAR S.F. TRACT N SURVEY, A-128 ALL COUNTY, TEXAS SHEET 2 OF 2 SHEET 2 OF 2

CITY CASE P2019-

### **CITY OF ROCKWALL**

PLANNING AND ZONING COMMISSION MEMORANDUM

PLANNING AND ZONING DEPARTMENT 385 S. GOLIAD STREET • ROCKWALL, TX 75087 PHONE: (972) 771-7745 • EMAIL: PLANNING@ROCKWALL.COM

TO:	Planning and Zoning Commission
FROM:	Ronny Klingbeil, RLK Engineering, Inc.
DATE:	April 30, 2019
SUBJECT:	SP2019-008; Site Plan for Rockwall High School Parking Area

On April 20, 2019, the applicant -- *William Salee of Rockwall ISD* -- submitted an application requesting approval of a site plan for the purpose of expanding the existing parking lot for Rockwall High School. The proposed 36 parking space addition will have access from two (2) points of entry (*i.e. ingress/egress*) along W. Yellow Jacket Lane. The subject property is zoned Commercial (C) District, located within the IH-30 Overlay (IH-30 OV) District, and is addressed as 901 W. Yellow Jacket Lane.

The site plan submitted by the applicant could have been approved administratively; however, the plan required the removal of primary protected trees that require approval from the Planning and Zoning Commission prior to removal. The treescape plan indicates a total of 77-caliper inches to be removed from the site, which consists of Live Oak, Red Oak, and Eastern Red Cedar trees. As a note, primary protected trees are any tree that has a diameter of four (4)-inch caliper dbh or greater, with the exception of Bois d'Arc, Willow, Cottonwood, Locust, and Chinaberry. The applicant has provided a landscape plan indicating 20, four (4)-inch trees [*i.e. six (6) Live Oak, eleven (11) Pistachio, and three (3) Red Oak trees*] totaling 80-caliper inches being provided on site in order to satisfy the mitigation balance. No additional mitigation is required. According to Section 3.4, *Treescape Plan Review Process*, of Article IX, *Tree Preservation,* of the Unified Development Code (UDC), the Planning and Zoning Commission is responsible for reviewing and approving or disapproving the treescape plan. The decision of the Planning and Zoning Commission may be appealed to the City Council.

With the exception of the discretionary approval for the treescape plan, the site plan, landscape plan, and photometric plan conform to the technical requirements and standards of the IH-30 Overlay (IH-30) District and the Unified Development Code (UDC). Should the Planning and Zoning Commission have any questions staff will be available at the <u>April 30, 2019</u> meeting.

### **City of Rockwall**

**Project Plan Review History** 



Project Name Type Subtype	SP2019-008 Rockwall High School SITE PLAN ADMINISTRATIVE P&Z HEARING		Own Appli		/ALL, I S D GINEERING, INC.		Applied Approved Closed Expired Status	4/5/2019 4/25/2019	LM DG
Site Address 901 YELLOWJACKE	ΓRD	<b>City, State Z</b> ROCKWALL	•				Zoning		
Subdivision ROCKWALL HIGH SO	CHOOL	Tract 1		<b>Block</b> A	Lot No 1	<b>Parcel No</b> 4823-000A-0001-00	General Pla -OR	in	
Type of Review / Not	es Contact	Sent	Due	Received	Elapsed Status		Remarks		
BUILDING	Russell McDowell	4/5/2019	4/12/2019	4/5/2019	APPRO	/ED			
ENGINEERING (4/5/2019 11:22 Contingent on fo	Amy Williams AM AW) ollowing Rockwall Enginee	4/5/2019 Pring Standards	4/12/2019		APPRO	/ED	Contingen	t	
FIRE	Ariana Hargrove	4/5/2019		4/12/2019	7 APPROV	/ED			
GIS	Lance Singleton	4/5/2019	4/12/2019	4/18/2019	13 APPROV	/ED			

Due

Elapsed Status

Remarks

Consider a request by Ronny Klingbeil of RLK Engineering, Inc. on behalf of William Salee of Rockwall ISD for the approval of a site plan for a parking area adjacent to an existing public school on a 35.295-acre parcel of land identified as Lot 1, Block A, Rockwall High School Addition, City of Rockwall, Rockwall County, Texas, zoned Commercial (C) District, situated within the IH-30 Overlay (IH-30 OV) District, addressed as 901 W. Yellow Jacket Lane, and take any action necessary.

Received

The following staff comments are to be addressed and resubmitted no later than Tuesday May 7, 2019. Please provide one (1) large copy [24" X 36" FOLDED] and one PDF version for a final review by staff:

\*\* Planning Department General Comments to be addressed:

1. Adherence to Engineering and Fire Department standards shall be required

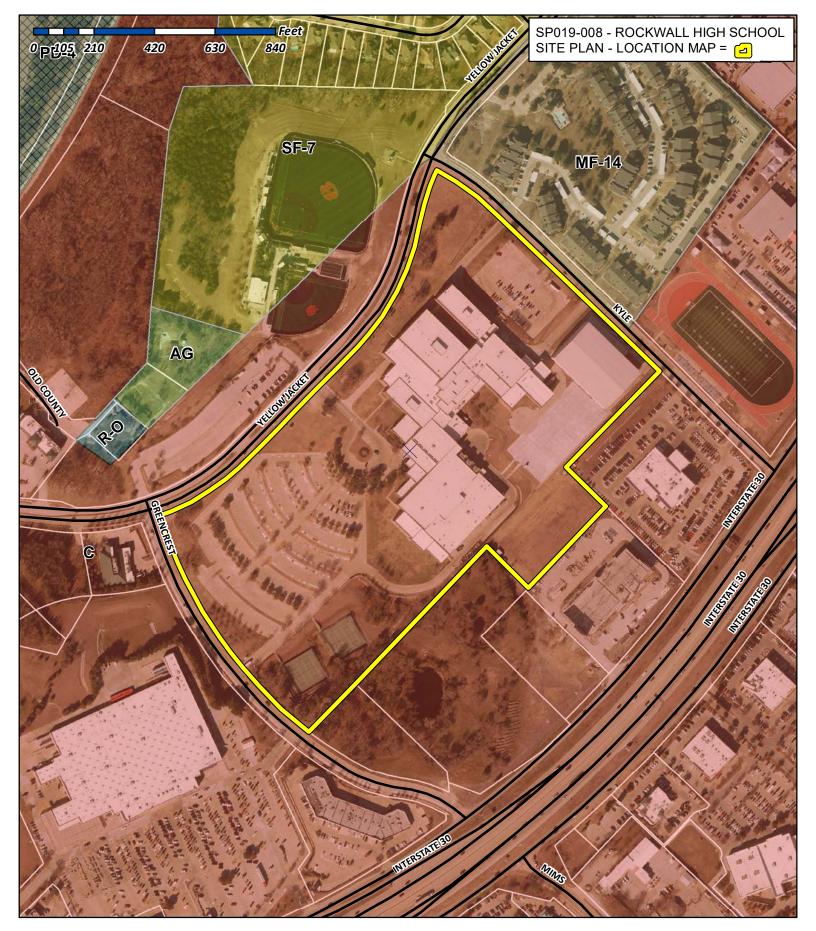
2. Submital and approval of a building permit prior to construction of the parking lot.

3. Provide lighting cut sheets for proposed light fixtures

\*\* Although on this case is on the Consent Agenda, staff would recommend that you and/or your representative(s) are in attendance for this request. If you have any questions regarding this case, please feel free to contact David Gonzales, AICP with the Planning Department at 972-771-7745.

Meeting Dates to Attend

Planning - Consent Agenda: April 30, 2019 (6:00p.m.) [P&Z to take action]






#### City of Rockwall Planning & Zoning Department 385 S. Goliad Street

Planning & Zoning Departme 385 S. Goliad Street Rockwall, Texas 75032 (P): (972) 771-7745 (W): www.rockwall.com The City of Rockwall GIS maps are continually under development and therefore subject to change without notice. While we endeavor to provide timely and accurate information, we make no guarantees. The City of Rockwall makes no warranty, express or implied, including warranties of merchantability and fitness for a particular purpose. Use of the information is the sole responsibility of the user.

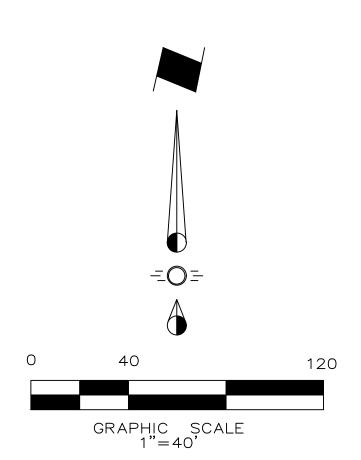




MISC. INFORMATION	REVISION	DATE	
NOTE:			
Prior to beginning any construction or construction			
staking, it shall be the Contractor's responsibility to contact the civil engineer to insure that all			Γ
parties are in possession of the most current set of construction documents.			

RLK ENGINEERING, INC. 111 West Main Allen, Texas 75013 (972) 359-1733 Off (972) 359-1833 Fax Texas Registration No. 579

DESCRIPTION



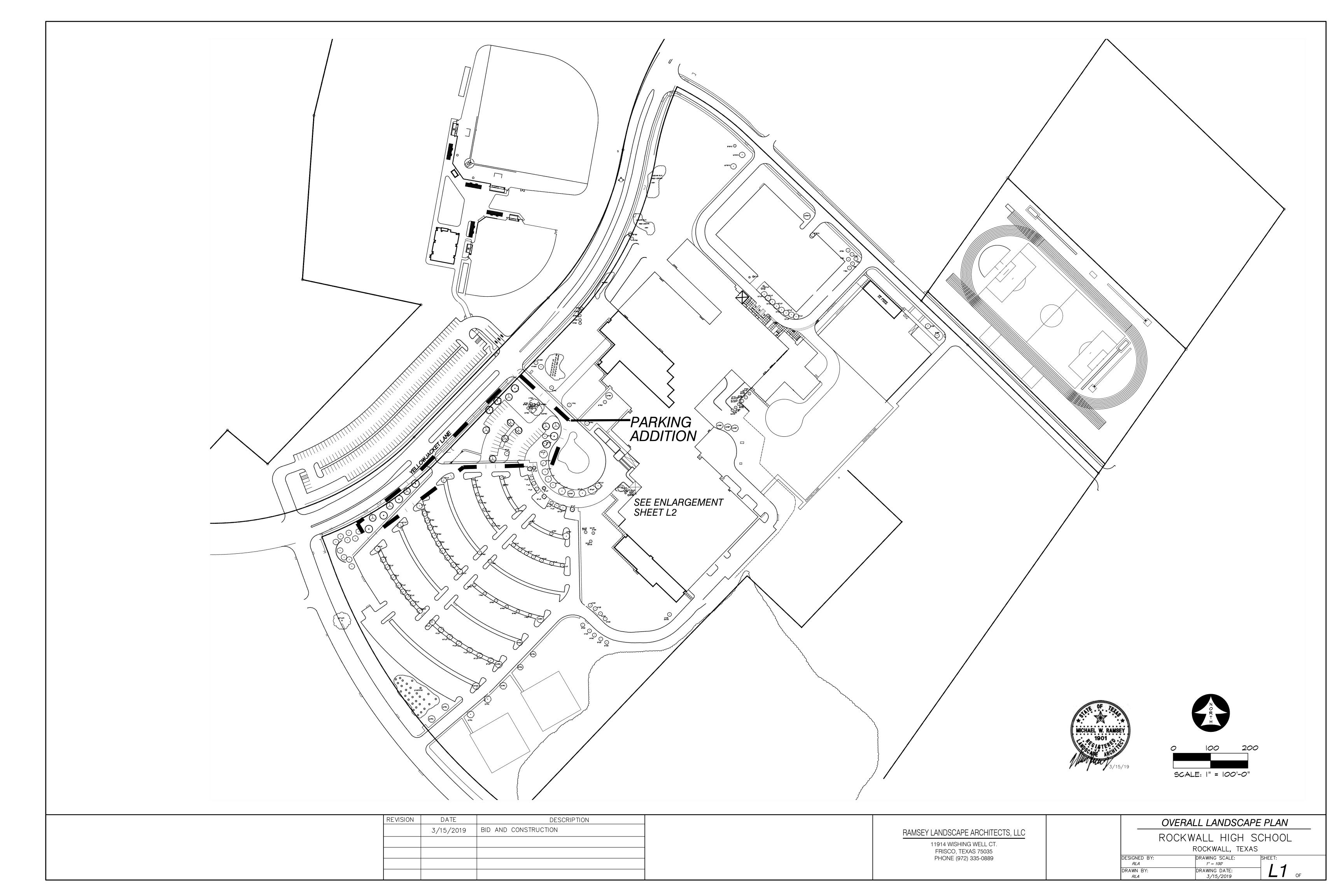
This Plan Is To Be Used For Reference Only. Not To Be Used For Construction Or Engineering Purposes.

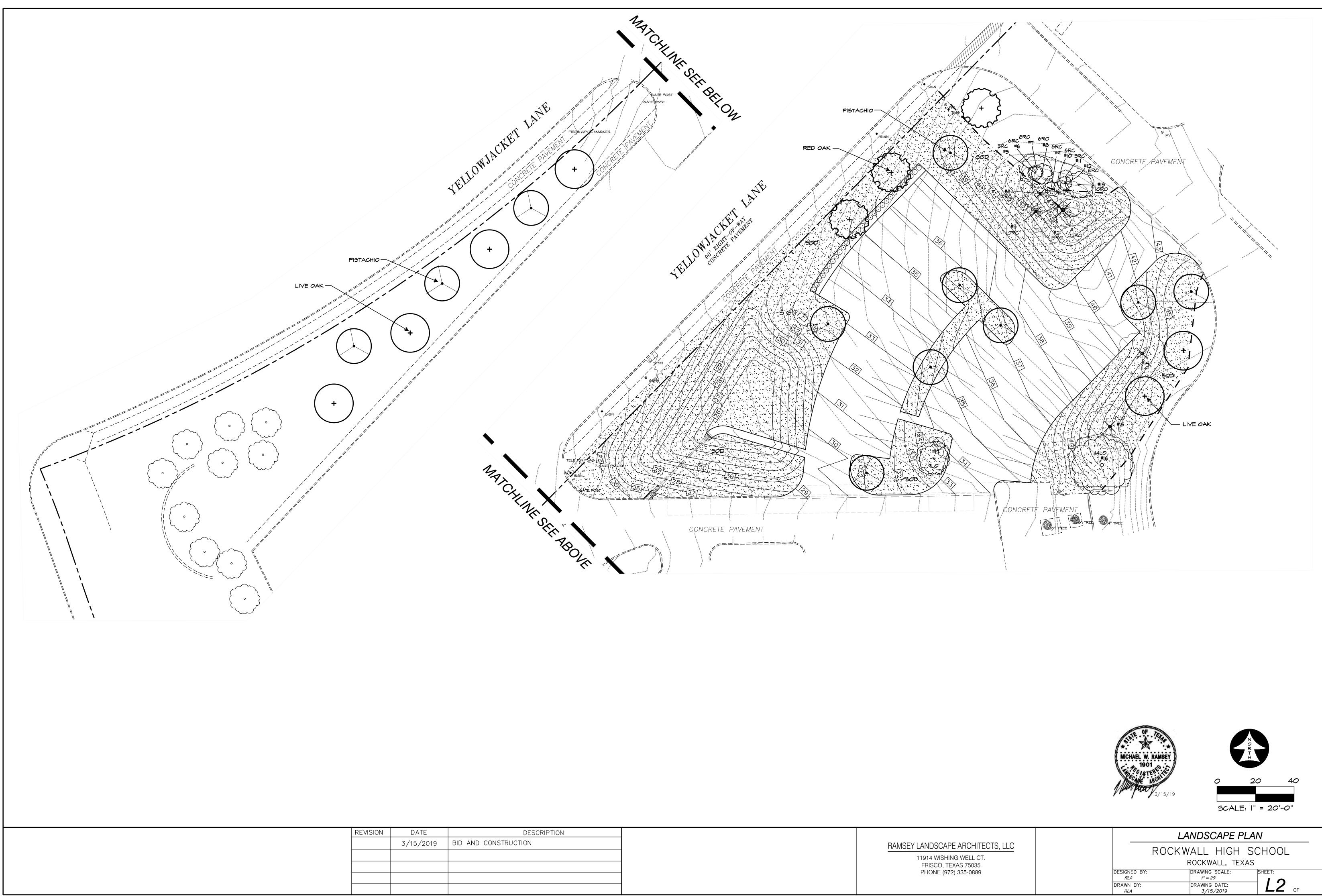
LEGEND

\_\_\_\_\_ 7

7"3,600 PSI Reinf. Conc. Pavement (Min. 6.5 Sack Mix) No. 3 Bars 18"OCEW With 6" Compacted Subgrade

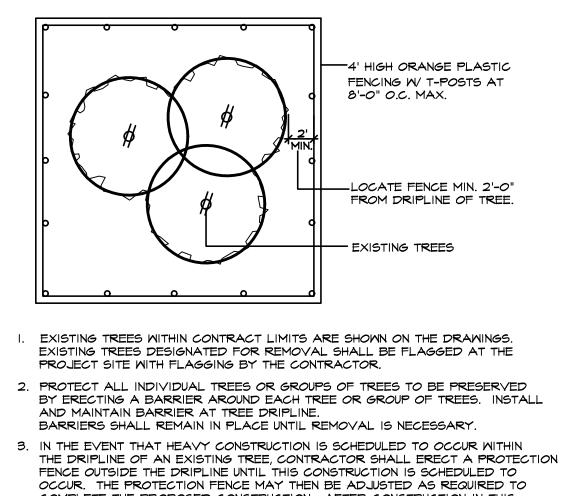
SITE PLAN						
ROCKWALL HIGH SCHOOL						
		ROCKWALL, TEXAS				
DESIGNED BY: RLK Engineering	TECH REVIEW: RLK	DRAWING FILE: 18108 Site Plan.dwg	DRAWING SCALE: As Noted	SHEET:		
DRAWN BY: RLK Engineering	PEER REVIEW: RLK	DRAWING DATE: 4-2-19	PROJECT NUMBER: RLK: 18108			





DESCRIPTION
BID AND CONSTRUCTION

EXISTING TREE CHART									
TREE #	SIZE	TYPE	DEM/SAVE	MITIGATE	CREDIT	MITIGATE			
I	22	RED OAK	DEMO	-22	-	-22			
2	13	RED OAK	DEMO	-13	-	-13			
з	0	RED CEDAR	DEMO	-10	-	-10			
4	10	RED CEDAR	DEMO	-10	-	-10			
5	5	RED CEDAR	SAVE	-	-	0"			
6	6	RED CEDAR	SAVE	-	-	0"			
7	8	RED OAK	SAVE	-	-	0"			
8	6	RED OAK	SAVE	-	-	0"			
व	6	RED CEDAR	SAVE	-	-	0"			
10	6	RED CEDAR	SAVE	-	-	0"			
II	5	RED CEDAR	SAVE	-	-	0"			
12	6	RED CEDAR	SAVE	-	-	0"			
13	10	RED OAK	SAVE	-	-	0"			
14		LIVE OAK	DEMO	-11	-	-11			
15		LIVE OAK	DEMO	-11	-	-11			
16	4	LIVE OAK	SAVE	-	-	0"			
דו	٩	LIVE OAK	SAVE	-	-	0"			
				MITIGATE	CREDIT	MITIGATE			
				-77	0"	-דד-			
	PRO	OPOSED TR	REES (20	× 4" = )		+80			



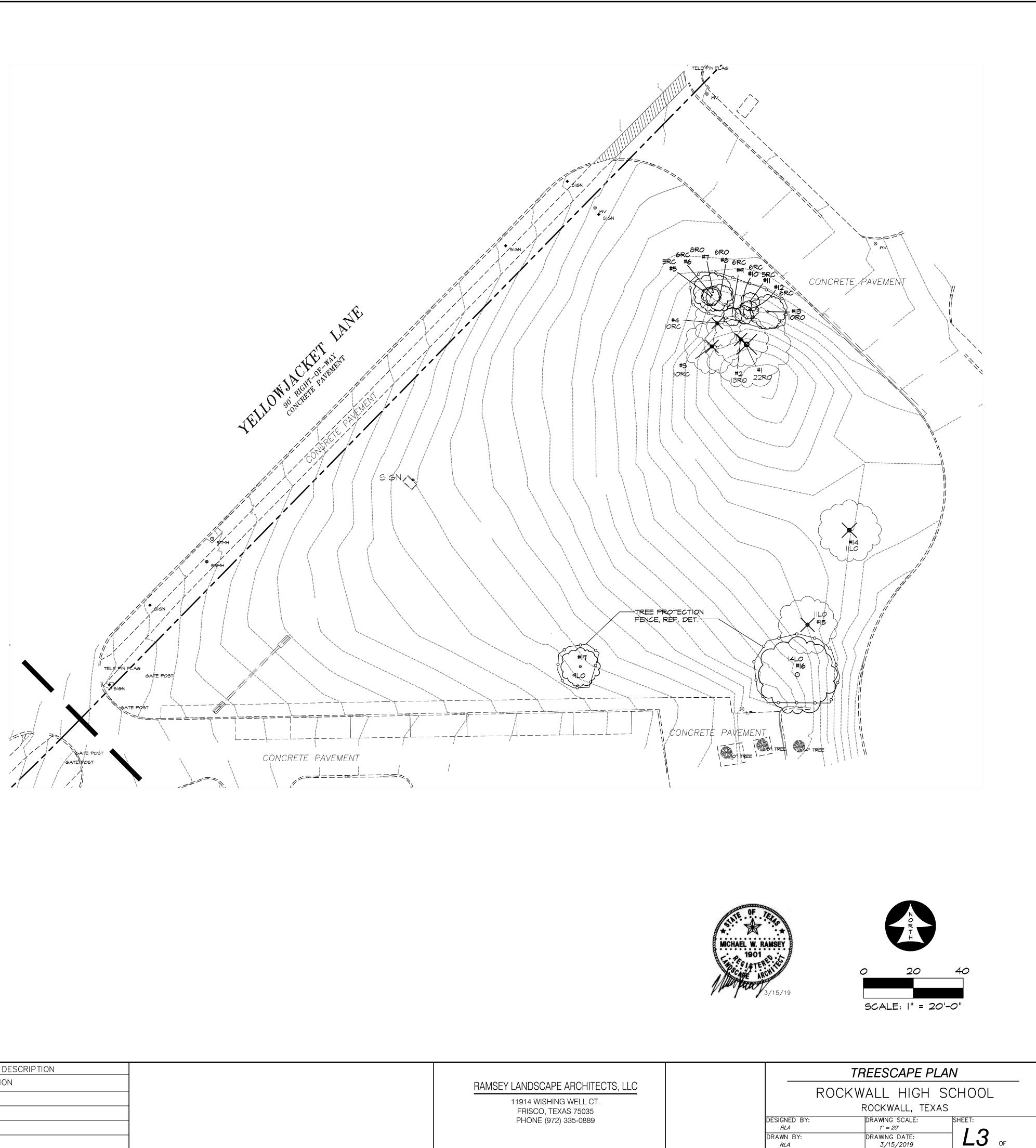
- COMPLETE THE PROPOSED CONSTRUCTION. AFTER CONSTRUCTION IN THIS AREA IS COMPLETED, THE PROTECTION FENCE SHALL BE ADJUSTED TO IT'S ORIGINAL LOCATION. 4. CONTRACTORS SHALL NOT PARK, CLEAN TOOLS AND EQUIPMENT OR STORE MATERIALS WITHIN THE DRIPLINE OF ANY TREE.
- 5. ALL ROOTS OVER I" IN DIAMETER SHALL BE CUT CLEAN WITH A HAND SAW. TREE PROTECTION FENCE AND NOTES

REVISION	DATE	DESCRIPTION	
	3/15/2019	BID AND CONSTRUCTION	RAMSEY LAI
			RAMSEY LAN
			FI PH

-4' HIGH ORANGE PLASTIC FENCING W/ T-POSTS AT 8'-0" O.C. MAX.

-LOCATE FENCE MIN. 2'-0" FROM DRIPLINE OF TREE.

SCALE: N.T.S.



DRAWN BY:

RLA

DRAWING DATE:

3/15/2019

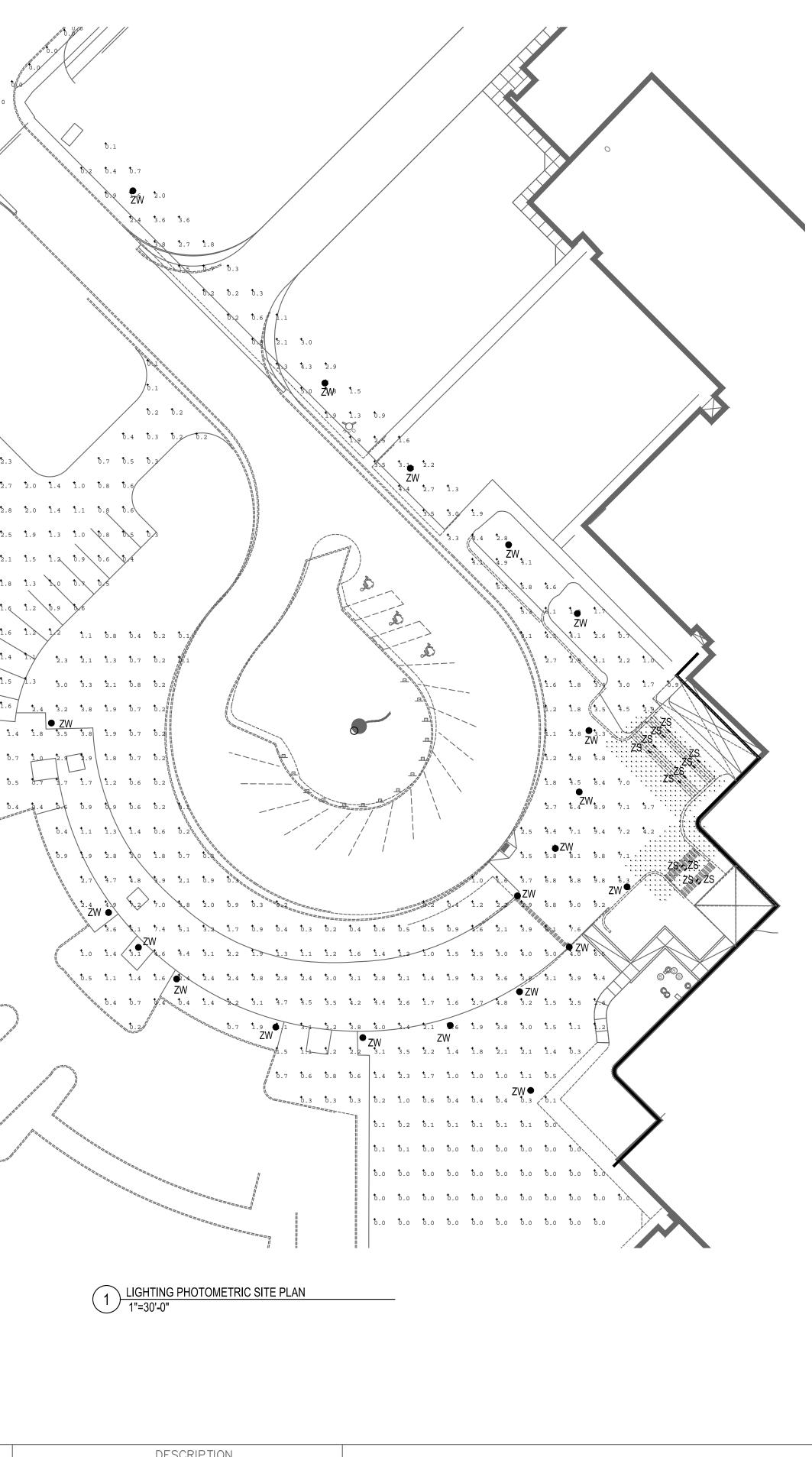
•.0 **ð**.o 0.5 0.6 0.8 0.4 0.6 0.8 1.0 1.1 b.4 b.6 b.8 1.0 1.3 1.6 1.6 0.6 0.8 1.0 1.3 1.7 2.2 2.4 2.2 b.6 b.8 1.1 1.3 1.7 2.3 2.8 3.0 1.4 2.3 
 5
 5.8
 1.0
 1.2
 1.6
 2.2
 2.8
 2.9
 2.8
 2.9
 2.7
 2.0
 1.4
 1.0
 5.8
 5.6

 1.2
 1.4
 1.7
 2.3
 3.0
 3.1
 2.9
 3.0
 2.8
 2.0
 1.4
 1.1
 5.8
 5.6
 d.5 / 1.1 1.3 1.6 1.8 2.3 2.8 1 3.3 3.1 / 2.5 1.9 1.3 1.0 0.8 0.6 0.9 1.2 1.5 1.8 1.9 2/1 1.6 2.0 3.1 2.8 2.1 1.5 1.2 0.9 0.6 10.5 0.7 1.0 1.3 1.6 1.8 2.0 2.1 2.4 2.6 2.6 2.3 1.8 1.3 1.00.5 0.8 1.1 1.4 1.7 2.0 2/1 2/3 2.4 2.4 2.2 2.0 1.6 1.2 0.9 b.6 b.9 1.2 1.6 2.0 2.5 2.6 2.7 2.6 2.3 2.0 1.9 1.6 1.2 1/2 1.1 b.8 b.4 b.2 b.10.6 0.9 1.2 1.8 2.5 3.0 1.7 3.2 2.9 2.4 2.0 1.8 1.4 1.1 2.3 2.1 1.3 0.7 0.2 0.4 0.6 0.9 1.3 1.9 2.7 2.0 1.6 3.3 3.1 2.4 1.9 1.6 1.5 1.3 3.0 3.3 2.1 0.8 0.2) 1.0 1.4 2.1 2.8 2.8 2.9 3.0 2/9 2.1 1.6 1.4 1.6 2.4 3.2 3.8 1.9 0.7 0.2 1.0 1.4 2.0 2.7 2.9 2.9 2.6 1.8 1.4 1.8 3.5 3.8 1.9 0.7 0.2 0.7 1.0 1.2 1.6 2.2 2.5 2.6 2.5 2.1 1.6 1.2 0.9 0.7 1.0 2.9 2.9 1.8 0.7 0.2<u>5.4</u> 5.6 5.8 1.0 1.3 <u>1.6</u> 1.7 1.8 1.8 1.5 1.3 1.1 5 8 5.5 <del>5.7</del> 1.7 1.7 1.2 5.6 5.2

NOTE:

REVISION DATE

Prior to beginning any construction or construction staking, it shall be the Contractor's responsibility to contact the civil engineer to insure that all parties are in possession of the most current set of construction documents.




Label East Stair North Stair Parking Lo Property L Walkway

DESCRIPTION

Engineering

RLK ENGINEERING, INC. Alexing Holling 111 West Main Allen, Texas 75013 (972) 359-1733 Off (972) 359-1833 Fax Texas Registration No. 579



#### PHOTOMETRIC CALCULATIONS GENERAL NOTES (SOME NOTES MAY NOT BE USED)

- 1. THESE PLANS ARE ACCURATE AND DESIGNED IN COMPLIANCE WITH AND MEET THE REQUIREMENTS OF THE <u>CITY OF ROCKWALL</u> OUTDOOR LIGHTING ORDINANCE IN EFFECT AT THE TIME OF THE SUBMISSION OF PLANS.
- 2. ALL CALCULATIONS SHOWN ARE AT THE GROUND LEVEL AND ARE MEASURED HORIZONTALLY.
- 3. LIGHTING CALCULATIONS HAVE BEEN PRODUCED USING AGI32 LIGHTING SOFTWARE BY LIGHTING ANALYSTS, INC.


#### Calculation Summary

,						
	CalcType	Units	Avg	Max	Min	Max/Min
lir	Illuminance	Fc	3.10	21.7	0.4	54.25
air	Illuminance	Fc	5.02	86.3	0.1	863.00
Lot	Illuminance	Fc	1.59	3.3	0.1	33.00
' Line	Illuminance	Fc	0.00	0.0	0.0	N.A.
у	Illuminance	Fc	2.14	9.8	0.0	N.A.



EMA Engineering and Consulting yler = Austin = Houston Phone: 1-800-933-0538 BPE Firm Registration No. F-893 www.estesmcclure.com

SUBMISSION OF BID WILL BE CONSIDERED ACKNOWLEDGMENT THAT THE CONTRACTOR HAS VISITED THE SITE AND HAS VERIFIED ALL EXISTING JOB CONDITIONS AND INCLUDED ANY NECESSARY MODIFICATION TO EXISTING AND NEW WORK REQUIRED FOR INSTALLATION OF A COMPLETE AND WORKING SYSTEM



ROCKWALL	HIGH	SCHOOL
ROCK	WALL, TE	EXAS

DRAWING FILE:

LIGHTING PHOTOMETRIC SITE PLAN

DRAWING DATE: 02-28-19

TECH REVIEW:

PEER REVIEW:

RLK

RLK

DRAWING SCALE: SHEET: PROJECT NUMBER: RLK: 18108

### CITY OF ROCKWALL

PLANNING AND ZONING COMMISSION MEMORANDUM

PLANNING AND ZONING DEPARTMENT 385 S. GOLIAD STREET • ROCKWALL, TX 75087 PHONE: (972) 771-7745 • EMAIL: PLANNING@ROCKWALL.COM

то:	Planning and Zoning Commission
FROM:	Phil Craddock, Craddock Architecture
DATE:	April 30, 2019
SUBJECT:	SP2019-011; Amended Site Plan for Medical Office Building

On September 26, 2019, the Planning and Zoning Commission approved a site plan [*i.e.* SP2017-023] for the proposed development. On April 20, 2019, the applicant -- *Phil Craddock of Craddock Architects* -- submitted an application requesting approval of an amended site plan for the purpose of proposing changes to the façade of the approved building elevations. These changes include replacing portions of the brick and stone with stucco in certain areas of all sides of the building elevations. The upper portions of the tower elements, between the cast stone sills, are cladded with brick. These areas will be replaced with stucco as indicated on the revised building elevations. Additionally, the rear façade (*i.e. north elevation*) is composed primarily of stone, which exceeds the Scenic Overlay (SOV) District standards. The applicant is requesting to allow for portions of the rear façade (*i.e. north elevation*) to be replaced with stucco. Despite the changes, the building will maintain conformance with the SOV standard of a minimum of 20% natural stone. The Architectural Review Board (ARB) will provide a recommendation to the Planning and Zoning Commission at the <u>April 30, 2019</u> meeting. Staff will also be available at this meeting.

### **City of Rockwall**

**Project Plan Review History** 



Project Number Project Name Type Subtype Status	SP2019-011 1306 Summer Lee Drive SITE PLAN AMENDING P&Z HEARING		Owner Applicant		JMMER LEE LLC DCK ARCHITECTUR	E	Applied Approved Closed Expired Status	4/12/2019 4/25/2019	LM DG
Site Address		City, State Zip							
1306 SUMMER I	EE DR	ROCKWALL, TX 7	5032				Zoning		
Subdivision		Tract		Block	Lot No	Parcel No	General Pla	in	
HORIZON RIDGE	ADDITION	6		А	6	5151-000A-0006-00-0	R		

Type of Review / Notes	Contact	Sent	Due	Received	Elapsec	Status	Remarks
BUILDING	Russell McDowell	4/12/2019	4/19/2019	4/18/2019	6	APPROVED	
ENGINEERING	Sarah Hager	4/12/2019	4/19/2019	4/18/2019	6	APPROVED	
FIRE	Ariana Hargrove	4/12/2019	4/19/2019	4/22/2019	10	APPROVED	
GIS	Lance Singleton	4/12/2019	4/19/2019	4/18/2019	6	APPROVED	
PLANNING	David Gonzales	4/12/2019	4/19/2019	4/25/2019	13	COMMENTS	See comments

Type of Review	/ Notes	Contact
----------------	---------	---------

Received Elapsed Status

Remarks

Consider a request by Phil Craddock of Craddock Architecture on behalf of the Michael Fisher of 1306 Summer Lee, LLC for the approval of an amended site plan for a medical office building on a 1.082-acre parcel of land identified as Lot 6, Block A, Temunovic Addition, City of Rockwall, Rockwall County, Texas, zoned Planned Development District 9 (PD-9) for General Retail (GR) District land uses, situated within the Scenic Overlay (SOV) District, addressed as 1306 Summer Lee Drive, and take any action necessary.

The following staff comments are to be addressed and resubmitted no later than Tuesday May 7, 2019 or prior to the release of a building permit. Please provide one (1) large copy [24" X 36" FOLDED] and one PDF version for a final review by staff:

\*\* Planning Department General Comments to be addressed:

1. Adherence to Engineering and Fire Department standards shall be required

2. Re-label revised building elevation plan documents with "Case No. SP2019-011" at the lower right corner of each plan.

Due

3. Provide building elevations that do not have color codes, rather represent what is to be built

4. RTU's must be screened and not visible from public rights-of-way and adjacent properties. Will the RTU's be visible from the drainage area or is there appropriate screening? Provide detail.

5. All exterior signage requires submittal and approval of a separate building permit through the building inspections department

\*\* Although on this case is on the Consent Agenda, staff would recommend that you and/or your representative(s) are in attendance for this request. If you have any questions regarding this case, please feel free to contact David Gonzales, AICP with the Planning Department at 972-771-7745.

Meeting Dates to Attend

Planning - Consent: April 30, 2019 (6:00p.m.) [P&Z to take action]

Police Department	David Gonzales	4/25/2019 5/2/2	019 4/25/2019	COMMENTS	See comments	
(4/25/2019 6:11 PI	M DG)					
SP 2019-011 Amen	ded Plan					
Considerations:						
<ul> <li>Place lighting on</li> </ul>	or around structure th	nat will illuminate all are	as and is aesthetically	compliant with the structure an	d code. LEDs are recommend.	

Captain Edward Fowler Rockwall Police Department

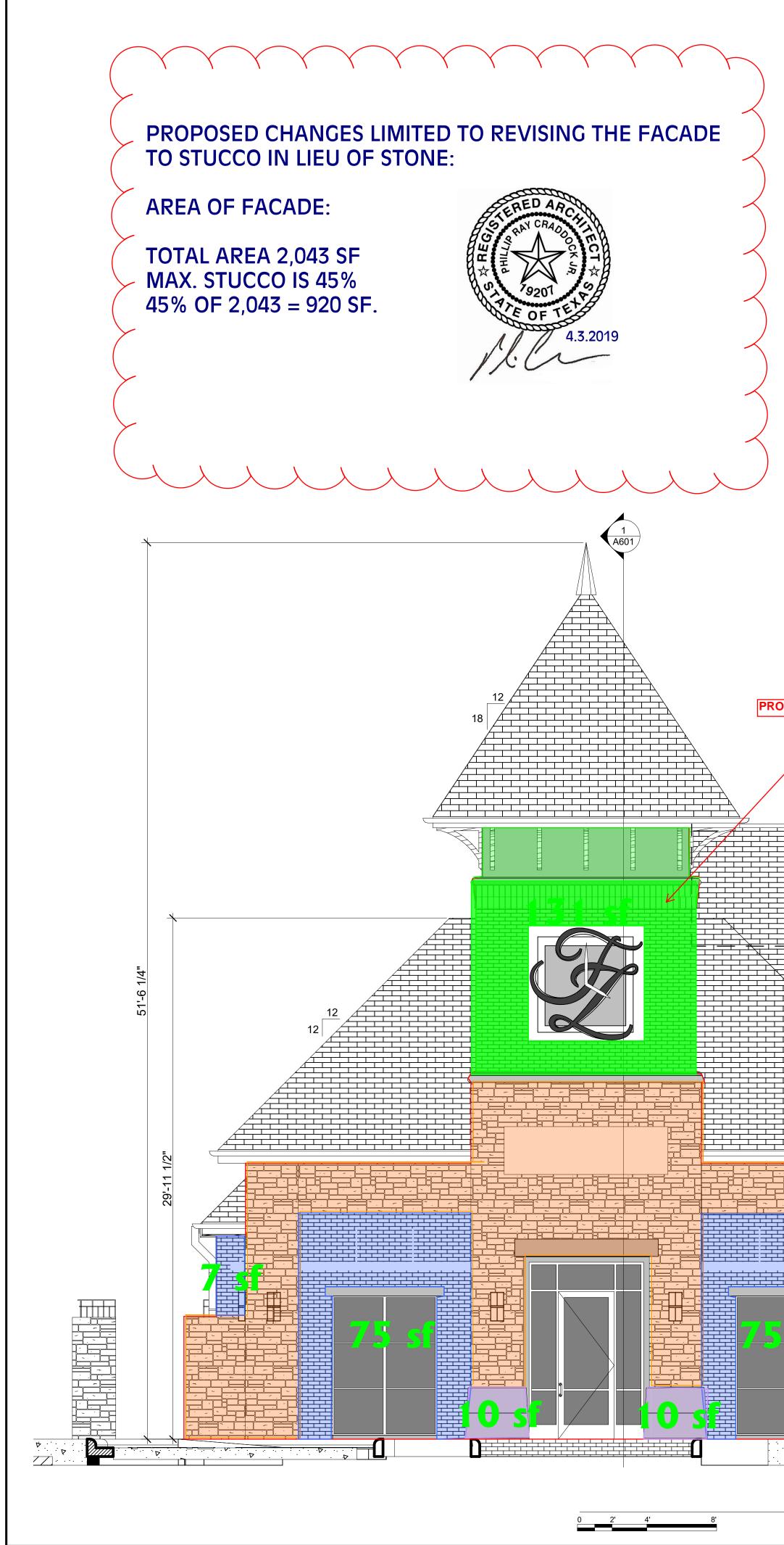




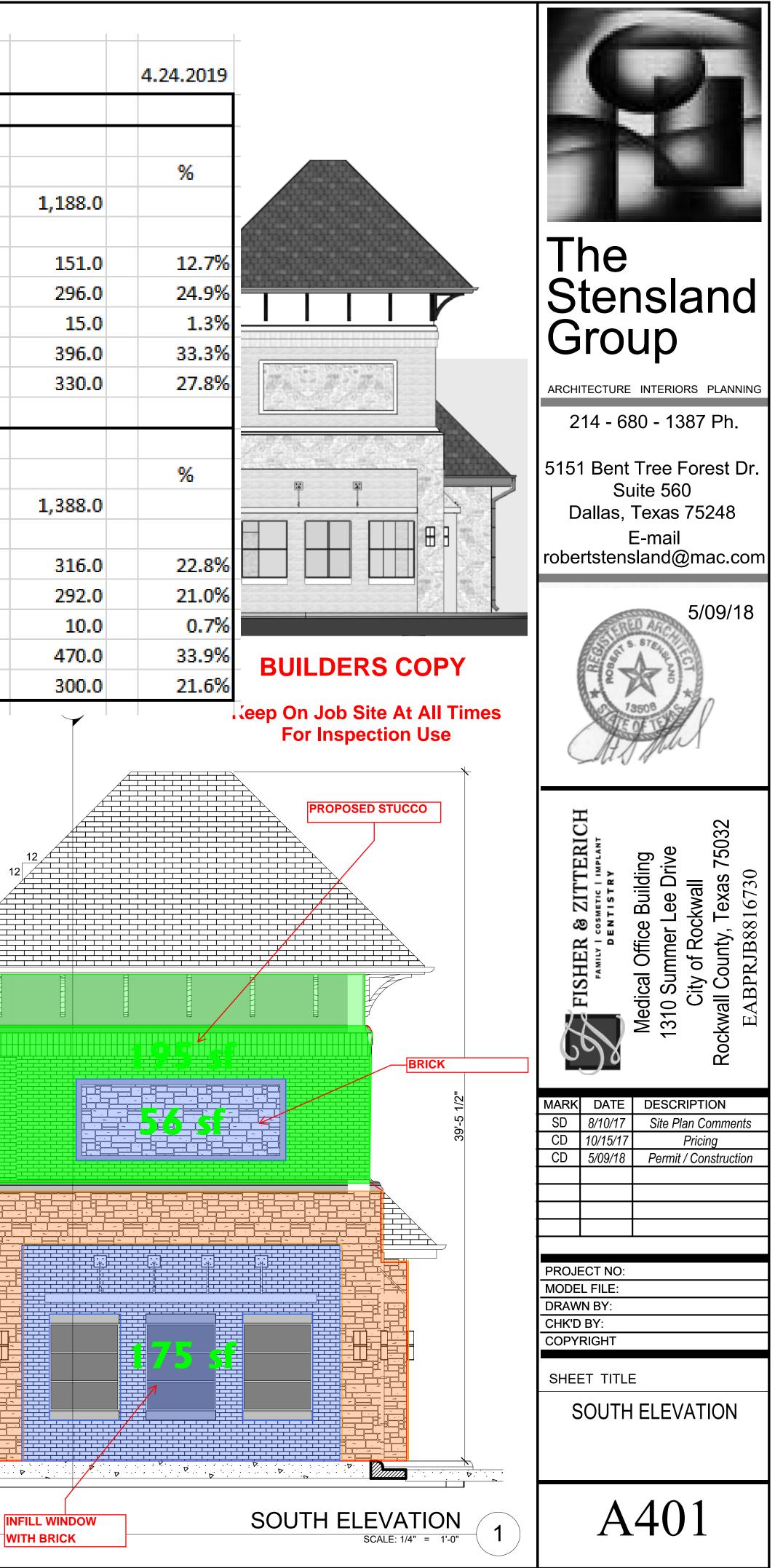
## City of Rockwall

Planning & Zoning Department 385 S. Goliad Street Rockwall, Texas 75032 (P): (972) 771-7745 (W): www.rockwall.com The City of Rockwall GIS maps are continually under development and therefore subject to change without notice. While we endeavor to provide timely and accurate information, we make no guarantees. The City of Rockwall makes no warranty, express or implied, including warranties of merchantability and fitness for a particular purpose. Use of the information is the sole responsibility of the user.

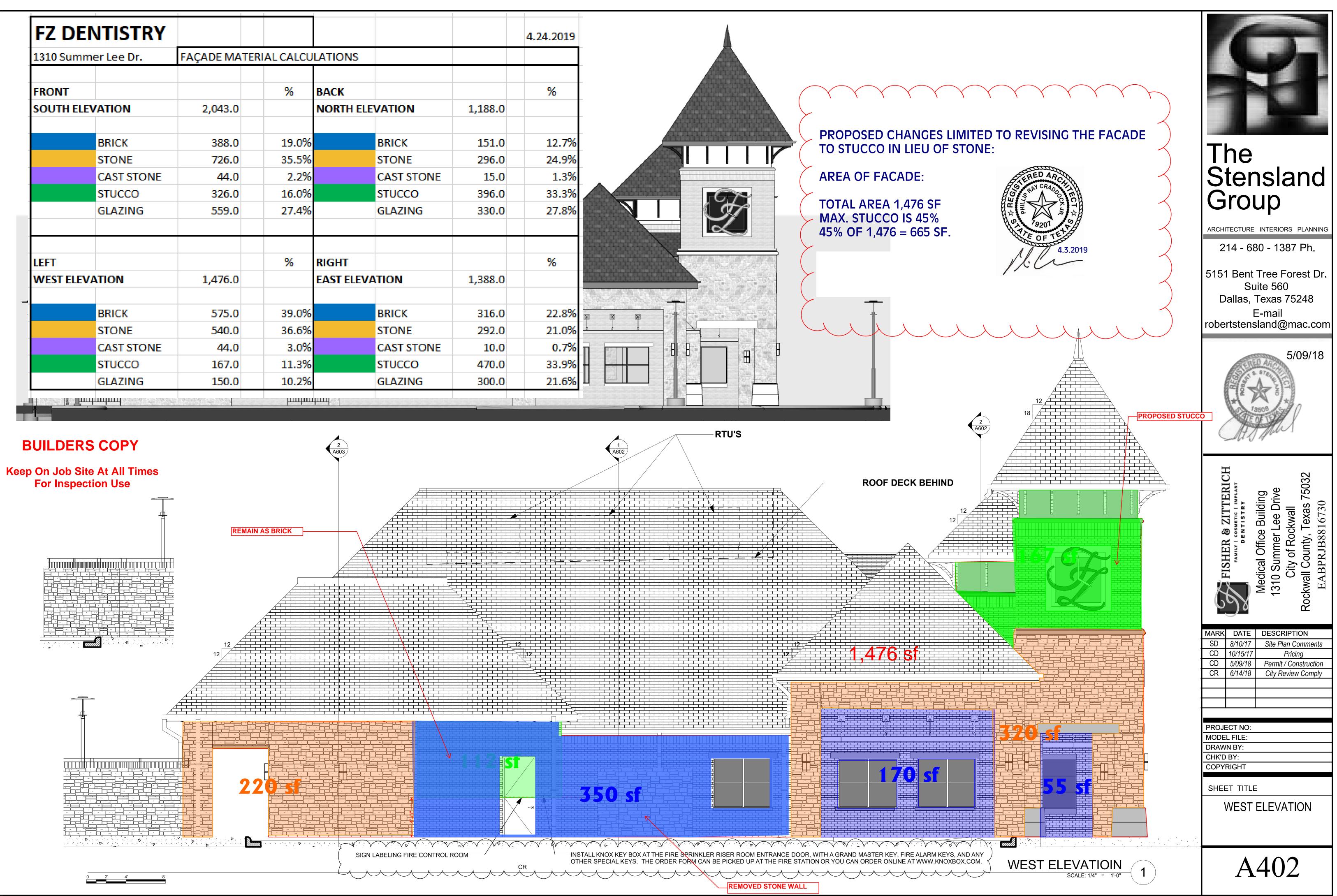




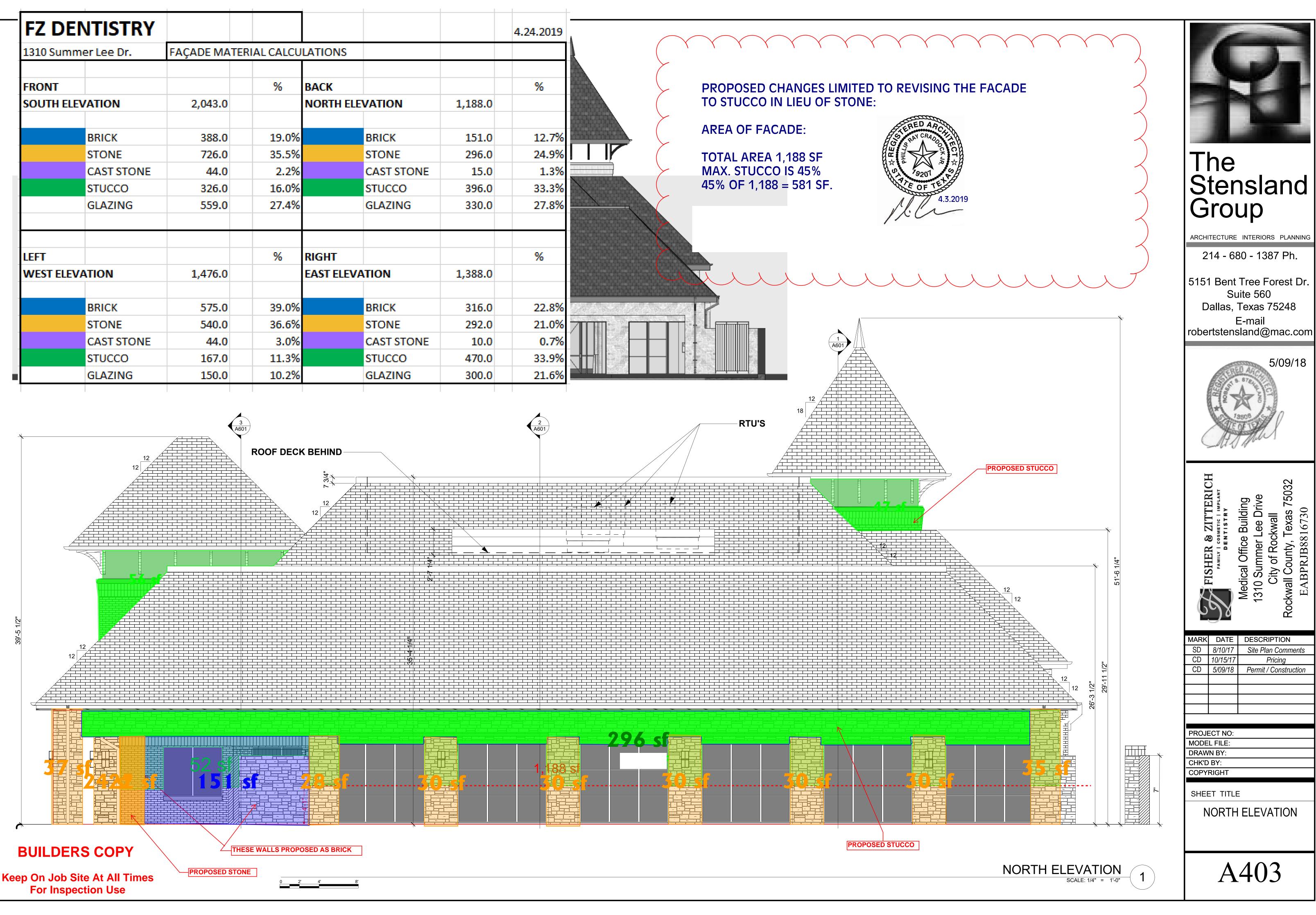
יח לב	ENTISTRY	Α			
1310 Summer Lee Dr.		FAÇADE MATER	RIAL CALCU	LATIONS	
FRONT			%	DACK	
	LEVATION	2,043.0	70	BACK NORTH ELEV	
3001112		2,045.0		NONTHELE	ATION
	BRICK	388.0	19.0%		BRICK
	STONE	726.0	35.5%		STONE
	CAST STONE	44.0	2.2%		CAST STONE
	STUCCO	326.0	16.0%		STUCCO
	GLAZING	559.0	27.4%		GLAZING
LEFT			%	RIGHT	
WEST ELE	EVATION	1,476.0		EAST ELEVA	TION
	BRICK	575.0	39.0%		BRICK
	STONE	540.0	36.6%		STONE
	CAST STONE	44.0	3.0%		CAST STONE
	STUCCO GLAZING	167.0 150.0	11.3% 10.2%		STUCCO GLAZING
	OLAZING	130.0	10.270		ULAZINO
					<b>DECK BEHIND</b>
	726 sf				

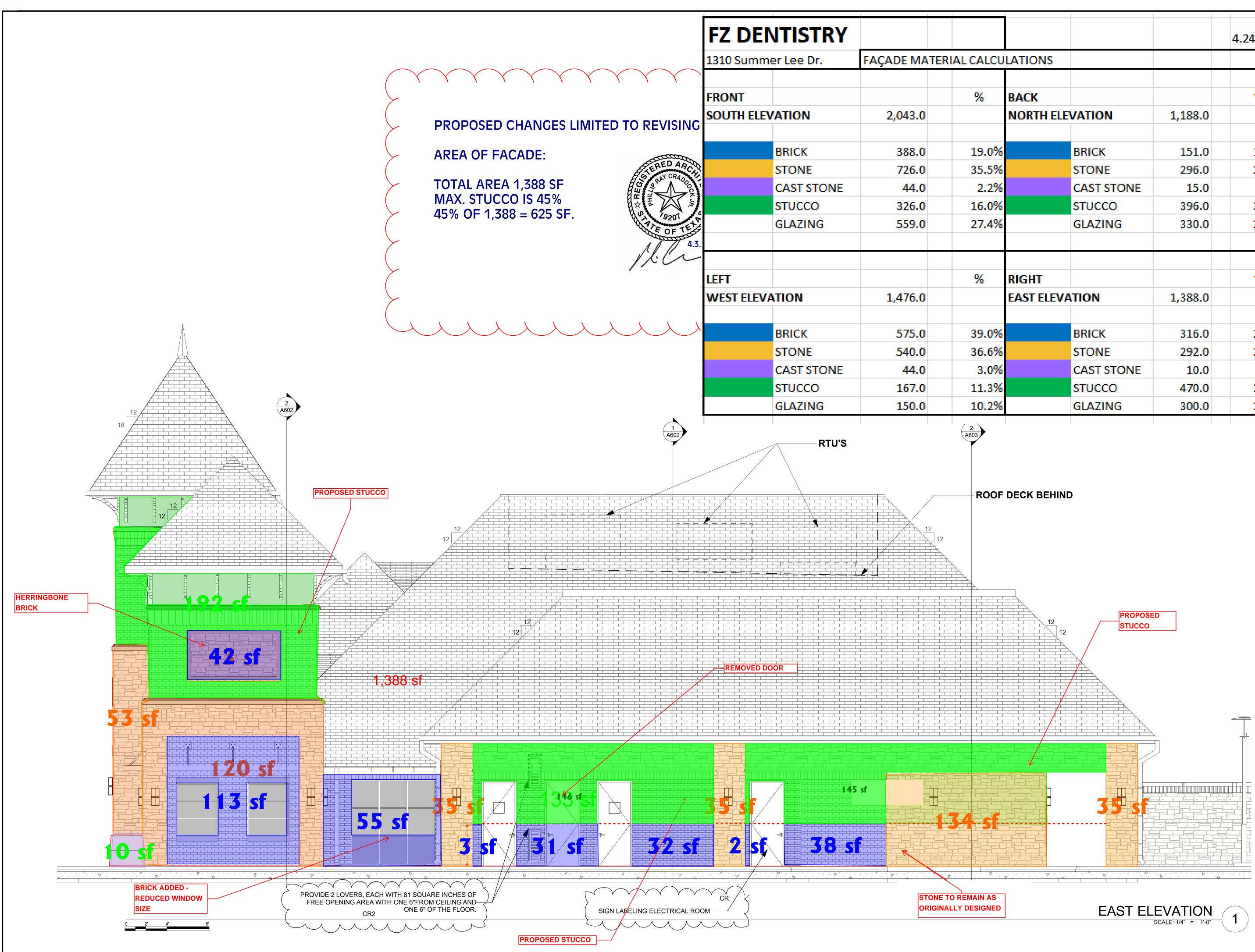


1310 Sum	nmer Lee Dr.	FAÇADE MATER		LATIONS	
FRONT			%	BACK	
SOUTH ELEVATION		2,043.0		NORTH E	LEVATIO
	BRICK	388.0	19.0%		BRICK
	STONE	726.0	35.5%		STON
	CAST STONE	44.0	2.2%		CAST
	STUCCO	326.0	16.0%		STUC
	GLAZING	559.0	27.4%		GLAZ
LEFT			%	RIGHT	
WEST ELE	VATION	1,476.0		EAST ELE	VATION
	BRICK	575.0	39.0%		BRICK
	STONE	540.0	36.6%		STON
	CAST STONE	44.0	3.0%		CAST
	STUCCO	167.0	11.3%		STUC
	GLAZING	150.0	10.2%		GLAZ




FZ DE	ENTISTRY				
1310 Sum	mer Lee Dr.	FAÇADE MATER	RIAL CALCU	LATIONS	
FRONT			%	BACK	
SOUTH EL	EVATION	2,043.0		NORTH E	LEVATION
	BRICK	388.0	19.0%		BRICK
	STONE	726.0	35.5%		STONE
	CAST STONE	44.0	2.2%		CAST STO
	STUCCO	326.0	16.0%		STUCCO
	GLAZING	559.0	27.4%		GLAZING
LEFT			%	RIGHT	
WEST ELE	VATION	1,476.0		EAST ELE	VATION
	BRICK	575.0	39.0%		BRICK
	STONE	540.0	36.6%		STONE
	CAST STONE	44.0	3.0%		CAST STO
	STUCCO	167.0	11.3%		STUCCO
	GLAZING	150.0	10.2%		GLAZING





				4.24.2019
LCU	LATIONS			
,	BACK			%
	NORTH ELE	VATION	1,188.0	
.0%		BRICK	151.0	12.7%
.5%		STONE	296.0	24.9%
.2%		CAST STONE	15.0	1.3%
.0%		STUCCO	396.0	33.3%
.4%		GLAZING	330.0	27.8%
,	RIGHT			%
	EAST ELEVA	TION	1,388.0	
.0%		BRICK	316.0	22.8%
.6%		STONE	292.0	21.0%
.0%		CAST STONE	10.0	0.7%
.3%		STUCCO	470.0	33.9%
.2%		GLAZING	300.0	21.6%



# The Stensland Group


ARCHITECTURE INTERIORS PLANNING

214 - 680 - 1387 Ph.

5151 Bent Tree Forest Dr. Suite 560 Dallas, Texas 75248 E-mail robertstensland@mac.com



ou the	3508			
FISHER & ZITTERICH	Medical Office Building 1310 Summer Lee Drive City of Rockwall Rockwall County, Texas 75032 EABPRJB8816730			
MARK         DATE           SD         8/10/17           CD         10/15/17           CD         5/09/18           CR         6/14/18	Permit / Construction City Review Comply			
CR2       8/28/18       City Review Comply         PROJECT NO:				
A	404			



# Paint P-1, P-2, P4


Perfect Greige SW 6073

HB - Hardie Board Fascia Trim SW 6073 Perfect Greige



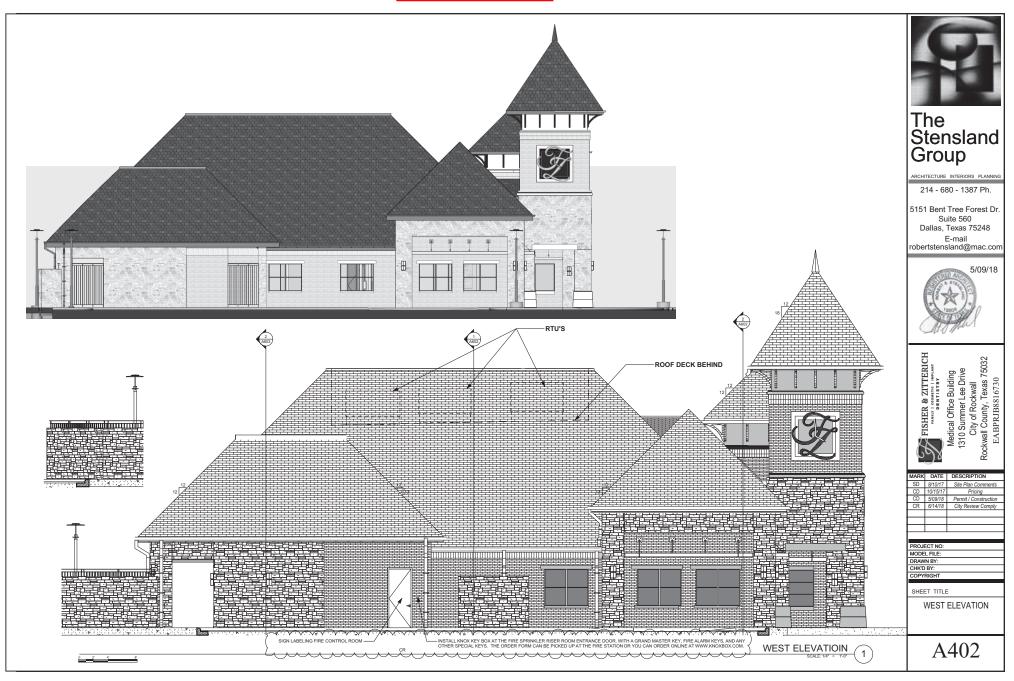
CT - Cast Stone

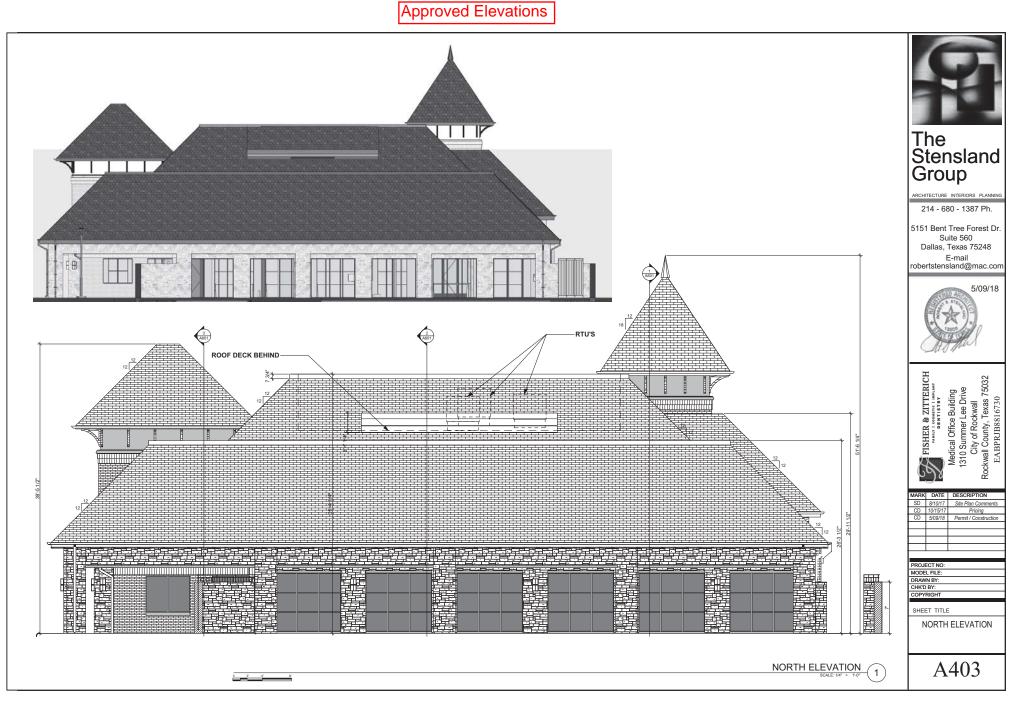
Approved Elevations



BIM Server: p3965338 - BIM Server 21/EAI/FZ Plans 7D to Civil\_11\_16\_17

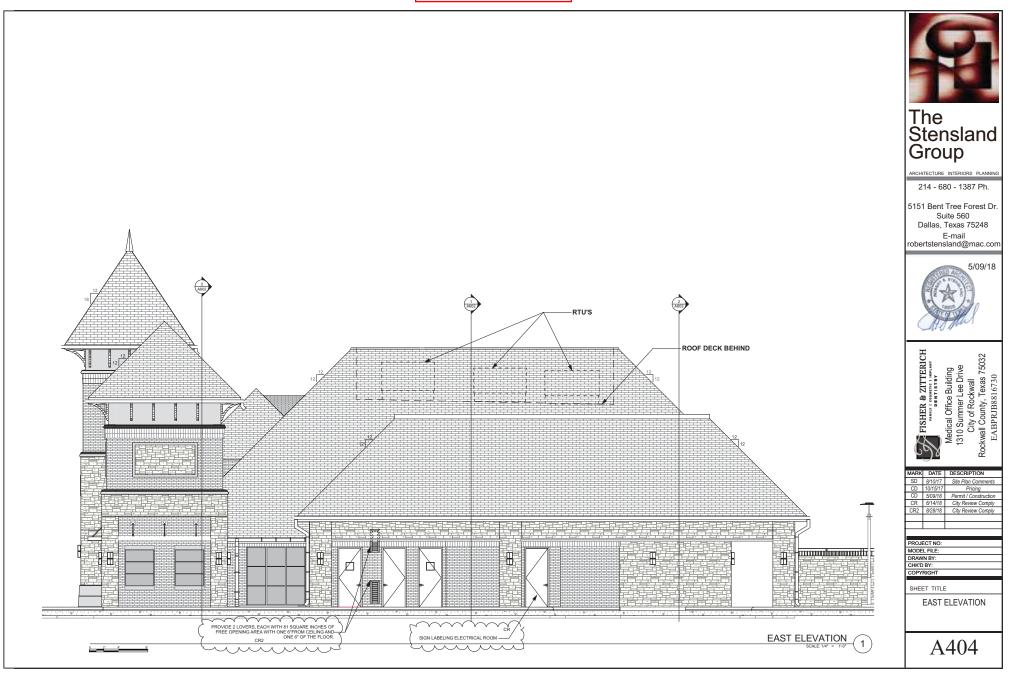
#### Approved Elevations





BIM Server: p3965338 - BIM Server 21/EAI/FZ Plans 7D to Civil\_11\_16\_17

Approved Elevations





## **CITY OF ROCKWALL**

PLANNING AND ZONING COMMISSION CASE MEMORANDUM

PLANNING AND ZONING DEPARTMENT 385 S. GOLIAD STREET • ROCKWALL, TX 75087 PHONE: (972) 771-7745 • EMAIL: PLANNING@ROCKWALL.COM

TO:	Planning and Zoning Commission
FROM:	Ryan Miller, Director of Planning and Zoning
DATE:	April 30, 2019
SUBJECT:	Z2019-005; Zoning Change (AG to PD) for Heritage Park

On April 16, 2019, the applicant, Kent Donahue of Donahue Development Corporation, requested to withdraw *Case No. Z2019-005* (see *Exhibit 'A'*). According to Section 5, *Application Withdrawal*, of the Article II, *Authority and Administrative Procedures*, of the Unified Development Code (UDC), any case that has been published in the paper and notifications of a public hearing sent out must be placed on the public hearing agenda and acted upon by the applicable body. This means that the Planning and Zoning Commission will need to act to approve the applicant's request to withdraw the case. If the Planning and Zoning Commission does not accept the applicant's request, the Planning and Zoning Commission will not be required to take any action on the withdraw request and the case will proceed as advertised.

#### Exhibit 'A' Applicant's Letter

Kent Donahue Miller, Ryan Crowley, Rick Subject: Heritage Park Tuesday, April 16, 2019 9:54:56 AM

Ryan - I am very disappointed in last night's PID hearing and the way that I have been treated in Rockwall. I am withdrawing the zoning request for Heritage Park. The landowner may resubmit at some point in the future but I will not be involved.

Kent Donahue

From:

To:

Cc:

Date:

Donahue Development Corporation 15443 Knoll Trail Suite 130 Dallas, Texas 75248 Cell: (214) 354-7881



### CITY OF ROCKWALL

PLANNING AND ZONING COMMISSION CASE MEMO

PLANNING AND ZONING DEPARTMENT 385 S. GOLIAD STREET • ROCKWALL, TX 75087 PHONE: (972) 771-7745 • EMAIL: PLANNING@ROCKWALL.COM

ning and Zoning Commission
I 30, 2019
nie and Amy Herbst
2019-004; Masonry Exception for 1509 S. Alamo Street

#### **SUMMARY**

Discuss and consider a request by Lonnie and Amy Herbst for the approval of an exception to the minimum masonry requirements stipulated in Section 3.01, *General Residential District Standards*, of Article V, *District Development Standards*, of the Unified Development Code (UDC), for a 0.33-acre parcel of land identified as Lot 8, Block A, Eagle Point Estates Addition, City of Rockwall, Rockwall County, Texas, zoned Single-Family 10 (SF-10) District, addressed as 1509 S. Alamo Drive, and take any action necessary.

#### BACKGROUND

The subject property was annexed prior to 1959 and is zoned Single-Family 10 (SF-10) District. On August 15, 2011, the City Council approved a final plat for a single-family residential subdivision (*i.e. Eagle Point Estates Subdivision*). Currently, the subject property is vacant. The applicants have indicated they intend on constructing a single-family home on the subject property. The applicants are requesting a masonry exception to utilize 80% fiber cement siding (*e.g. Hardie Board*) as the primary material on the exterior of the proposed the home.

#### ADJACENT LAND USES AND ACCESS

The subject property is located 1509 S. Alamo Street. The land uses adjacent to the subject property are as follows:

<u>North</u>: Directly north of the subject property are several single-family homes within the Eagle Point Subdivision followed by a single-family residential development (*i.e. the Ridge Road Village Subdivision*). Beyond this are two (2) single-family residential subdivisions (*i.e. Lake Meadows Subdivision and High Ridge Estates*). These areas are zoned Single-Family 10 (SF-10) District.

<u>South</u>: South of the subject property is a single-family residential development (*i.e. Lake Ray Hubbard Estates Subdivision*) and several single-family homes that are adjacent to Ridge Road [FM-740], which is identified as a M4D (*major collector, four [4]-lane, divided roadway*) on the City's Master Thoroughfare Plan. Beyond this are two (2) single-family residential subdivisions (*i.e. The Estates of Coast Royale, Phases 1 & 2 and the Lakeridge Park Subdivision*). These areas are zoned Single-Family 10 (SF-10) District.

<u>East</u>: Directly east of the subject property are several single-family homes within the Eagle Point Estates Subdivision followed by Ridge Road [FM-740], which is identified as a M4D (*major collector, four [4]-lane, divided roadway*) on the City's Master Thoroughfare Plan. This area is zoned Single-Family 10 (SF-10) District. Beyond this is a mixed-use development (*i.e. Rockwall Commons*) that is zoned Planned Development District 1 (PD-1) for General Retail (GR) and Multi-family 14 (MF-14) Districts land uses.

<u>West</u>: Directly west of the subject property are several single-family homes located within the Eagle Point Estates Subdivision followed by a single-family residential development (*i.e. Lake Ray Hubbard Estates Subdivision*). These areas are zoned Single-Family 10 (SF-10) District. Beyond this is the Takeline and Lake Ray Hubbard, which are located in the City of Dallas.

#### CHARACTERISTICS OF THE REQUEST:

The applicants are proposing to provide a two (2)-foot stone and brick wainscot around the entire home. The proposed home will be two (2) stories, approximately 2,400 SF, utilize a board and batten design, and will be constructed utilizing farmhouse architecture. The proposed home exceeds the maximum allowable cementitious materials (e.g. Hardie Board) and does not meet the requirements of the Unified Development Code (UDC). Due to this, an exception to the masonry requirements is required to be approved by the Planning and Zoning Commission in order for the applicant to construct the home as presented. According to Section 3.01, General Residential District Standards, of Article V, District Development Standards, of the Unified Development Code (UDC), "...all buildings with a footprint of 120 SF or greater and are over ten (10) feet in height shall consist of a minimum of 80% Primary Materials and/or a maximum of 20% Secondary Materials..." The (UDC) defines Primary <u>Materials</u> as stone, brick and/or cementitious materials (e.g. cementitious lap siding, stucco, or similar materials), and limits the use of cementitious materials to 60% of the building's exterior facade. The code does grant the Planning and Zoning Commission the ability to consider exceptions to these requirements on a case-by-case basis, provided the applicant submits material samples and building elevations. In this case, the applicants are proposing to utilize 80% (i.e. 20% more than the maximum allowance) fiber cement board. A material sample has not been provided by the applicants; however, the applicants have provided building elevations of the proposed home indicating the proposed building materials. Staff should note that the Planning and Zoning Commission and the City Council have approved a similar request for the use of cementitious materials in excess of 60% [Case No. MIS2018-001] on the adjacent property (i.e. 1507 S, Alamo Street). The approval of an exception to the masonry requirements does not appear to negatively impact the subject property or surrounding properties; however, approval of this request is discretionary to the Planning and Zoning Commission.

#### **CONDITIONS OF APPROVAL**

If the Planning and Zoning Commission chooses to recommend approval of the applicant's request for an exception to the masonry requirements, then staff would propose the following conditions of approval:

(1) Any construction resulting from the approval of this exception shall conform to the requirements set forth by the Unified Development Code (UDC), the International Building Code (IBC), the Rockwall Municipal Code of Ordinances, city adopted engineering and fire codes and with all other applicable regulatory requirements administered and/or enforced by the state and federal government.

#### **City of Rockwall**

**Project Plan Review History** 



4/17/2019 IM

Applied

Project Number Project Name Type Subtype Status	MIS2019-004 1509 S. Alamo Road MISCELLANEOUS EXCEPTION OR WAIVER Staff Review	Owner Applicant	LONNIE A	AND AMY HERBS	т	Approved Closed Expired Status
<b>Site Address</b> 1509 S ALAMO RI	)	<b>City, State Zip</b> ROCKWALL, TX 75087				Zoning
Subdivision EAGLE POINT EST	ATES	<b>Tract</b> 8	<b>Block</b> A	Lot No 8	Parcel No 3559-000A-0008-00	General Plan -OR

Type of Review / Notes	Contact	Sent	Due	Received	Elapsed Status	Remarks
Planning Department	Korey Brooks	4/25/2019		4/25/2019	COMMENTS	Comments

MIS2019-004 Masonry Exception for 1509 S. Alamo

Please address the following comments (M= Mandatory Comments; I = Informational Comments).

1.1 This is request by Lonnie and Amy Herbst for the approval of an exception to the minimum masonry requirements stipulated in Section 3.1, General Residential District Standards, of Article V, District Development Standards, of the Unified Development Code, for a 0.33-acre parcel of land identified as Lot 8, Block A, Eagle Point Estates Addition, City of Rockwall, Rockwall County, Texas, zoned Single-Family 10 (SF-10) District, addressed as 1509 S. Alamo Drive.

I.2 For questions or comments concerning this case, please contact Korey Brooks in the Planning Department at (972) 772-6434 or email kbrooks@rockwall.com.M.3 For reference, include the case number (MIS2019-004) in the lower right hand corner of all pages on future submittals.

M.4 Please provide a material sample.

1.5 Staff has identified the aforementioned items necessary to continue the submittal process. Please make these revisions and corrections, and provide any additional information that is requested by May 7, 2019. The Planning and Zoning Meeting for this case is April 30, 2019.





#### City of Rockwall Planning & Zoning Department 385 S. Goliad Street

Planning & Zoning Departme 385 S. Goliad Street Rockwall, Texas 75032 (P): (972) 771-7745 (W): www.rockwall.com The City of Rockwall GIS maps are continually under development and therefore subject to change without notice. While we endeavor to provide timely and accurate information, we make no guarantees. The City of Rockwall makes no warranty, express or implied, including warranties of merchantability and fitness for a particular purpose. Use of the information is the sole responsibility of the user.



#### **City of Rockwall Planning and Zoning Department**

#### Korey M. Brooks

385 S. Goliad, Rockwall, TX. 75087

#### Dear Mr. Brooks,

My name is Lonnie Herbst. My wife Amy, and I, currently own a home in Forney, Texas where we have lived for almost 32 years. We would like to build a new home in Rockwall, at 1509 South Alamo Road, Lot 8, at Eagle Point Estates.

The house will be a farmhouse style, two story, with approximately 2,400 square feet of living area and a three car garage. There is one item that we need to request a variance from you regarding. The subdivision deed restrictions require 80 percent masonry, and 20 percent Hardy Board siding. The farm style house we intend to build, features 80 percent Hardy Board siding in horizontal, and vertical board and batten style. The remaining 20 percent will be a stone veneer two foot base wrapping the house with a brick top rowlock. The living room fire place exterior chimney will also have a stone veneer body with a brick top cap above the roof.

We have chosen our builder to be Homes by Bowen, and we believe this home will be a beautiful additional to the surrounding neighborhood, and will enhance the different styles currently distributed throughout the subdivision. Our proposed house is similar in construction materials used at 1507 South Alamo, which is currently under construction next door, and is also a farm house style.

Enclosed is our application, and rendering photos of the proposed construction. We appreciate your consideration of this request, and will await your decision. We look forward to becoming Rockwall residents, and the years to come in our beautiful new home.

Best regards, Lonnie J Herbst











## CITY OF ROCKWALL

PLANNING AND ZONING COMMISSION MEMORANDUM

PLANNING AND ZONING DEPARTMENT 385 S. GOLIAD STREET • ROCKWALL, TX 75087 PHONE: (972) 771-7745 • EMAIL: PLANNING@ROCKWALL.COM

TO:	Planning and Zoning Commission
FROM:	John Delin, <i>R. W. Ladera, LLC</i>
DATE:	April 30, 2019
SUBJECT:	MISC2019-005; Alternative Tree Mitigation Settlement Agreement

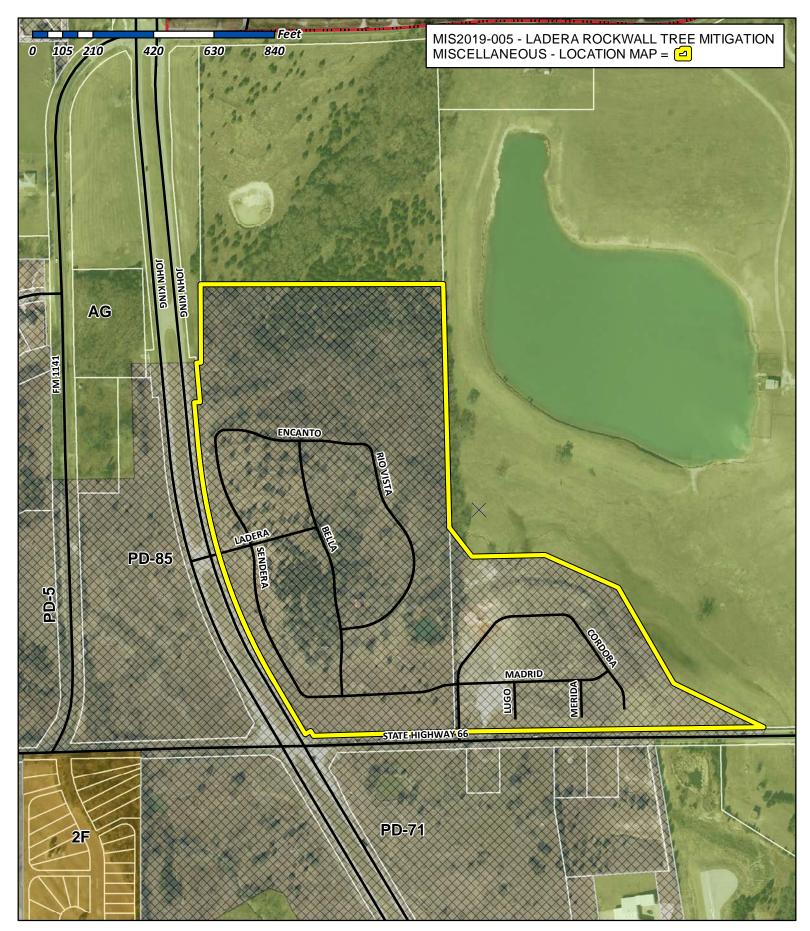
The applicant, John Delin of R. W. Ladera, LLC, is requesting an *Alternative Tree Mitigation Settlement Agreement* in conjunction with the Ladera of Rockwall Addition for the purpose of offsetting a portion of the required tree mitigation. Specifically, the applicant is requesting relief associated with the trees (*i.e. 699.5-caliper inches of trees*) that will be removed to construct an off-site, 12-inch sanitary sewer line that will serve the development. On June 26, 2018, the Planning and Zoning Commission approved an amended treescape plan allowing for the removal of an additional 977.75-caliper inches that were associated with the construction of this sanitary sewer line. This approval brought the total mitigation balance due to 1,443.25 caliper-inches. On March 12, 2019, a revised treescape plan was submitted with the final plat application [*Case No. P2019-010*] indicating the need for the removal of an additional 283.5-caliper inches of tree to allow the installation of the 12-inch sanitary sewer line. This increased the total mitigation balance due to 1,726.75-caliper inches. Currently, the applicant's approved mitigation plan calls for providing all 1,726.75-caliper inches on-site.

The applicant's proposal requests that the City Council consider one (1) of the two (2) following alternatives:

- 1. The City Council waive the 699.5-caliper inches associated with the offsite installation of the 12inch sanitary sewer line; or,
- 2. The City Council consider reducing the tree mitigation balance associated with the off-site improvements by ½ the amount (*i.e. 349.75-caliper inches*). This balance would then be donated to the Parks Department to save the applicant the expense of planting and caring for the trees on-site.

If the City Council does not approve one (1) of the two (2) alternatives, the applicant has stated that they intend to provide the full balance to the Parks Department to be used in other areas of the City. According to Section 7, Alternative Tree Mitigation Settlement Agreement, of Article X, of the Unified Development Code (UDC), the City Council -- upon recommendation from the Planning and Zoning Commission -- may consider an Alternative Tree Mitigation Settlement Agreement where, due to hardship, the applicant is unable to meet the requirements of this article or where it is determined that adherence to the tree mitigation requirements will create a hardship for an applicant.

Attached to this memo is the applicant's letter requesting the alternatives and an exhibit indicating the tree's that will be required to be removed with the 12-inch sanitary sewer line. Should the Planning and Zoning Commission have any questions staff will be available at the <u>April 30, 2019</u> meeting.





# City of Rockwall

Planning & Zoning Department 385 S. Goliad Street Rockwall, Texas 75032 (P): (972) 771-7745 (W): www.rockwall.com The City of Rockwall GIS maps are continually under development and therefore subject to change without notice. While we endeavor to provide timely and accurate information, we make no guarantees. The City of Rockwall makes no warranty, express or implied, including warranties of merchantability and fitness for a particular purpose. Use of the information is the sole responsibility of the user.



#### **Gonzales**, David

From:	Miller, Ryan
Sent:	Wednesday, April 17, 2019 11:51 AM
To:	Gonzales, David
Subject:	Fwd: Request for Hearing on Tree Mitigation
Importance:	High
Follow Up Flag:	Follow up
Flag Status:	Flagged

Attached is John Delin's request. I will prepare a caption this afternoon. Thanks.

**Ryan C. Miller, AICP** Director of Planning and Zoning Planning and Zoning Department City of Rockwall, Texas

Please excuse any errors, this was sent from my mobile device.

------ Original message ------From: John Delin <john@integritygroups.com> Date: 4/17/19 10:16 AM (GMT-06:00) To: "Miller, Ryan" <RMiller@rockwall.com> Subject: Request for Hearing on Tree Mitigation

Ryan,

Per our phone call earlier, we are submitting a request to have a hearing on the Tree Mitigation associated with our Ladera Rockwall project, *only* in reference to the Offsite Utilities portion of the project.

As you know we are installing \$500,000 for water & sewer expansion for the City which will feed future growth and unfortunately receive no Pro-rata return for this work. Additionally we are faced with almost 500 inches of tree mitigation for areas which there is considerable tree growth anyway. We would propose;

- 1. A waiver of the Mitigation in Total for the Offsite Utility portion of the project or,
- 2. Reduce by ½ the amount to be Mitigated and provide the balance as a donation to the City for its use, without us expensing the cost for labor for planting and care.
- 3. Provide the appropriate number of inches in a donation to the City for use in other areas, without us expensing the cost for labor for planting and care.

Let me know if we can get this on the agenda.

Best,

John Delin

817.252.4281 **D** 817.919.8111 **C** john@integritygroups.com

#### IntegrityGroups.com | LaderaTexas.com

**361 W Byron Nelson Blvd Ste. 104, Roanoke, TX 76262** Main Office (817) 430-3318



#### Confidentiality Notice:

This e-mail and any attachments may contain confidential and/or copyright protected information and is intended for the sole use of recipient and may not be used, altered, distributed or changed without expressed written permission from sender. If you are not the intended recipient, please notify the sender immediately by return e-mail, delete this e-mail and destroy any copies. Any dissemination, use, reproduction or forwarding of this information by a person other than the intended recipient is unauthorized and may be illegal. Unless otherwise stated, opinions expressed in this e-mail are those of the author and may not reflect the view or opinions of Integrity Group, LLC, or any party it is representing. This email and any attachments is covered by the Electronic Communications Privacy Act, 18 U.S.C. 2510 et seq.









Project Name Type Subtype	Z2019-009 SUP for a Restaurant in PD- ZONING SUP P&Z HEARING	50	Owne Appli	0	D, GLASS CREAT DNSULTING ENG		Applied Approved Closed Expired Status	4/11/2019 4/25/2019	LM DG
Site Address 505 N GOLIAD		<b>City, State Zi</b> ROCKWALL,	•				Zoning		
Subdivision ARTVENTURES STU	DIO ADDN	Tract		Block 20B	Lot No	<b>Parcel No</b> 3050-020B-0023	General Pla 8-00-0R	n	
Type of Review / Not	es Contact	Sent	Due	Received	Elapsed Statu	s	Remarks		
BUILDING	Russell McDowell	4/11/2019	4/18/2019	4/18/2019	7 APPR	OVED			
<ul> <li>- 4% Engineering</li> <li>- Impact fees for</li> <li>- Must meet all</li> </ul>	Sarah Hager 3 AM SH) omments are for engineerin g Inspection Fees. r any new water taps. CIty Standards of Design. mpster, the drainage must g			4/18/2019 r.	7 APPR	OVED			
(4/18/2019 9:18 The following co - 4% Engineering - Impact fees for - Must meet all	AM SH) omments are for engineerin g Inspection Fees. r any new water taps. Clty Standards of Design.	g design. go to an oil/wa		r.		OVED			

Type of Review	/ Notes	Contact	
Type of Review	/ 100003	contact	

Due

Elapsed Status

Remarks

Hold a public hearing to discuss and consider a request by Chris Lam, PE of Lam Consulting Engineering on behalf of Price Pointer of TCB Construction Group, LLC for the approval of a Specific Use Permit (SUP) for a restaurant less than 2,000 SF without a drive-through or drive-in on a 0.23-acre parcel of land identified as Block 20B of the Amick Addition, City of Rockwall, Rockwall County, Texas, zoned Planned Development District 50 (PD-50) for Residential Office (RO) District land uses, situated within the North Goliad Corridor Overlay (NGC OV) District, addressed as 505 N. Goliad Street, and take any action necessary.

\*PLANNING COMMENTS - DAVID GONZALES - 04.25.2019

All staff comments are to be addressed and resubmitted by Tuesday May 7, 2019. Please provide two (2) large copies [FOLDED] and one PDF version for a final/subsequent review by staff:

Received

Planning Department General Comments to be addressed/acknowledge are as follows:

• On all future submittals please include the Case Number Z2019-009 on the lower right hand corner.

• When provided, please review the SUP Draft Ordinance prior to the Planning & Zoning public hearing scheduled for May 14, 2019 and return with red lined corrections and/or additions you feel may be necessary for staff review and consideration

\*\* Planning Staff additional comments to be considered by the P&Z and City Council as conditions of approval (conditions may change at the discretion of Counci):

1. Approval of an SUP is required to allow for development and operation of a restaurant less than2,000 SF without a drive-through or drive-in land use within PD-50.

2. Adherence to all Engineering and Fire Department standards shall be required

\*\*\* Operational Conditions:

1) The development and operation of a restaurant land use shall generally conform to the Concept Plan depicted in Exhibit'B' of the proposed ordinance;

2) The operation of the restaurant land use shall be limited to the area of the first floor as depicted in the Floor Plan as attached in Exhibit'C' of the proposed ordinance;

3) The use of the second floor area shall be limited to storage only. Any other use may require the addition of parking spaces conforming to the parking and loading standards of Article VI, of the Unified Development Code (UDC).

4) The development and operation of restaurant land use shall allow for seven(7) parking spaces and shall generally conform to the Concept Plan depicted in Exhibit 'B' of the proposed ordinance.

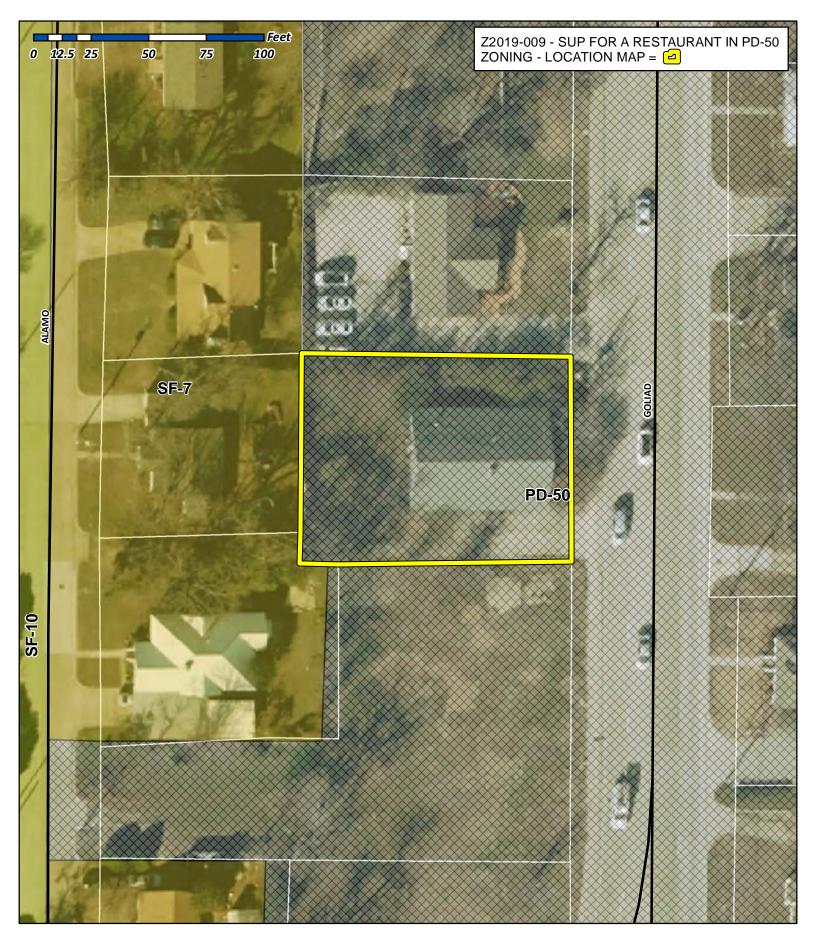
The following are scheduled meeting dates that you and/or your representative(s) are required to attend regarding the SUP request If you have any questions regarding this case, please feel free to contact David Gonzales, AICP with the Planning Department at 972-771-7745.

\*\*\* Meeting Dates to Attend\*\*\*

Planning - Work Session: April 30, 2019 (6:00 p.m.) [Applicant to present case to P&Z for discussion]

Type of Review / Notes C	ontact	Sent Due	Received	Elapsed Status	Remarks			
Planning - Public Hearing: May 14, 2019 (6:00 p.m.) [P&Z to take action (i.e. approve, approve with conditions, or deny, etc.)								
City Council - Public He	earing: May 20, 2019 (	5:00 p.m.) [1st Reading	of SUP Ordinance]					

City Council - Consent/Action Item: June 3, 2019 (6:00 p.m.) [2nd Reading of SUP Ordinance (if approved at 1st reading)]





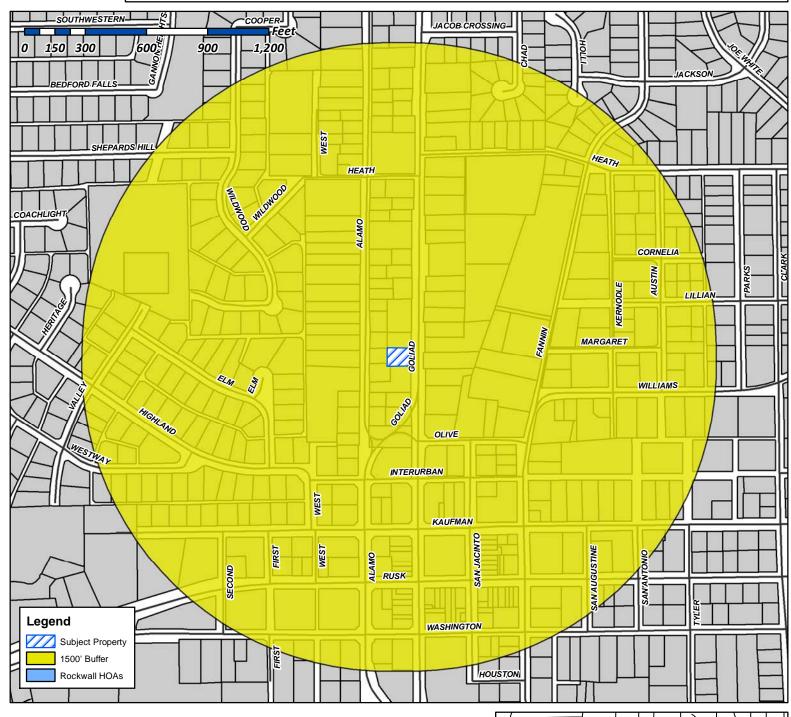
Planning & Zoning Department 385 S. Goliad Street Rockwall, Texas 75032 (P): (972) 771-7745 (W): www.rockwall.com The City of Rockwall GIS maps are continually under development and therefore subject to change without notice. While we endeavor to provide timely and accurate information, we make no guarantees. The City of Rockwall makes no warranty, express or implied, including warranties of merchantability and fitness for a particular purpose. Use of the information is the sole responsibility of the user.



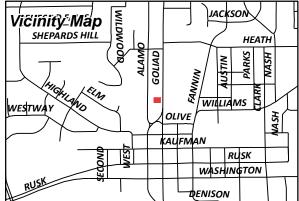


The City of Rockwall GIS maps are continually under development and therefore subject to change without notice. While we endeavor to provide timely and accurate information, we make no guarantees. The City of Rockwall makes no warranty, express or implied, including warranties of merchantability and fitness for a particular purpose. Use of the information is the sole responsibility of the user.





Case Number:Z2019-009Case Name:SUP for a Restaurant in PD-50Case Type:ZoningZoning:Planned Development District 50 (PD-50)Case Address:505 N. Goliad Street



Date Created: 4/17/2019 For Questions on this Case Call (972) 771-7745

Planning & Zoning Department 385 S. Goliad Street Rockwall, Texas 75087 (P): (972) 771-7745 (W): www.rockwall.com

The City of Rockwall GIS maps are continually under development and therefore subject to change without notice. While we endeavor provide timely and accurate information, we make no to guarantees. The City of Rockwall makes no warranty, express or implied, including warranties of merchantability and fitness for a particular purpose. Use of the information is the sole responsibility of the user.

200

W RUSK ST

O, IVE ST

W KAUFMAN ST

W-WASHINGTON S



NASH

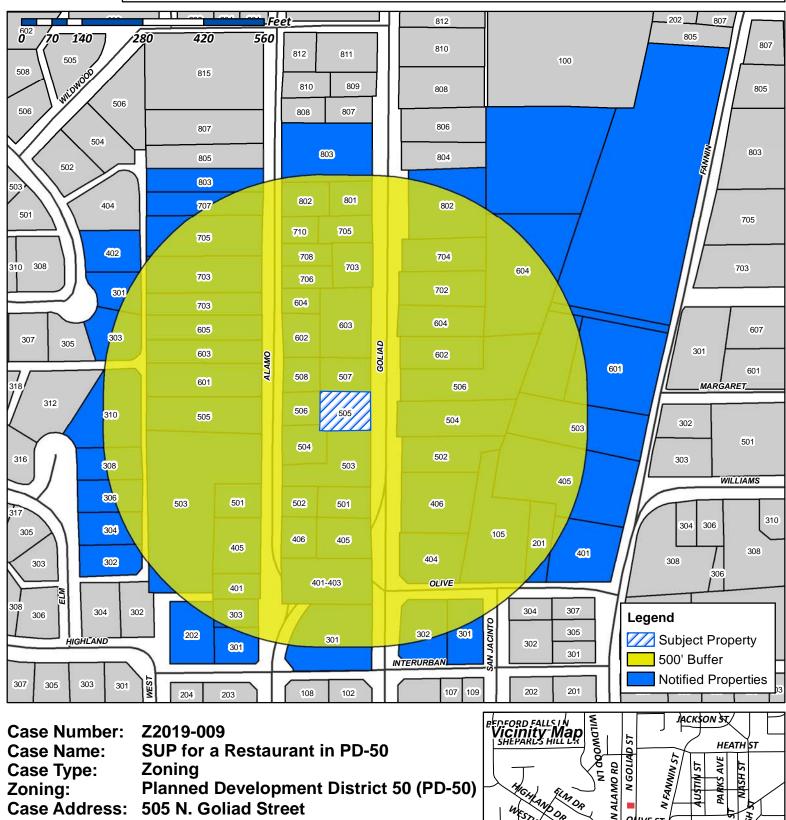
CLARK

E WASHINGTON ST

E KAUFMAN ST E RU\$K \$T

IN ST

FANN



- Planned Development District 50 (PD-50) Zoning:
- **Case Address:** 505 N. Goliad Street

BARKER PERRY H & ELIZABETH D 104 SCENIC DR HEATH, TX 75032

> WAGNER GERALD P 112 LOS PECES GUN BARRELL, TX 75156

MEYERS STUART A & BRENDA S 1614 S LAKESHORE DR ROCKWALL, TX 75087

BLACK SHIRLEY M 1924 PALMETTO ISLE DR MT. PLEASANT, SC 29466

PEOPLES DOSVILLE 208 W HEATH ST ROCKWALL, TX 75087

CURRENT RESIDENT 301 N SAN JACINTO ROCKWALL, TX 75087

JOY LUTHERAN CHURCH 302 N GOLIAD ST ROCKWALL, TX 75087

ANGLE GLENDA ANNE 303 WILDWOOD LN ROCKWALL, TX 75087

WATCHMEN REAL ESTATE LLC 3077 N GOLIAD ROCKWALL, TX 75087

SWIERCINSKY JOSHUA L 3922 MEDITERRANEAN ST ROCKWALL, TX 75087 CURRENT RESIDENT 105 OLIVE ST ROCKWALL, TX 75087

R & S OPERATING CO LP 11508 ROYALSHIRE DR DALLAS, TX 75230

CRAWFORD STEVE 1709 GASLIGHT CT SEABROOK, TX 77586

CURRENT RESIDENT 201 OLIVE ST ROCKWALL, TX 75087

BEDFORD AUSTIN J & TERRI W 301 N ALAMO RD ROCKWALL, TX 75087

> FERRIS BETH 301 WILDWOOD LN ROCKWALL, TX 75087

JOY LUTHERAN CHURCH 302 N GOLIAD ST ROCKWALL, TX 75087

GLASS KATHLEEN J 304 ELM DR ROCKWALL, TX 75087

SCHWEIKERT FERN ELLEN 308 ELM DR ROCKWALL, TX 75087

CURRENT RESIDENT 401 N ALAMO ROCKWALL, TX 75087 TEEL BRITTON & BARBARA 10925 ROCKSTONE DR BALCH SPRINGS, TX 75180

WRIGHT JOHN M & SUSAN L 1605 SEASCAPE CT ROCKWALL, TX 75087

ROCKWALL RUSTIC RANCH LLC 1827 MYSTIC STREET ROCKWALL, TX 75032

> CURRENT RESIDENT 202 INTERURBAN ST ROCKWALL, TX 75087

CURRENT RESIDENT 301 N GOLIAD ST ROCKWALL, TX 75087

REILLY KELSEY AND DAVID 302 ELM DRIVE ROCKWALL, TX 75087

LEAL CAROL RHEA & ROLAND 303 N ALAMO RD ROCKWALL, TX 75087

> BELL MARY NELL 306 ELM DR ROCKWALL, TX 75087

GATES CHARLES H & BRENDA F 310 ELM DR ROCKWALL, TX 75087

> CURRENT RESIDENT 401 N FANNIN ST ROCKWALL, TX 75087

CURRENT RESIDENT 401-403 N GOLIAD ROCKWALL, TX 75087

CURRENT RESIDENT 405 N ALAMO ROCKWALL, TX 75087

CURRENT RESIDENT 406 N ALAMO ROCKWALL, TX 75087

**TREVINO BERTHA & LOUIS** 4917 SAINT JAMES CT MESQUITE, TX 75150

**TAMEZ SILVINO & ARACELIA** 502 N ALAMO RD ROCKWALL, TX 75087

> CURRENT RESIDENT 503 N FANNIN ST ROCKWALL, TX 75087

CURRENT RESIDENT 504 N GOLIAD ROCKWALL, TX 75087

CURRENT RESIDENT 505 N GOLIAD ROCKWALL, TX 75087

FLEMING HALLIE B 507 N GOLIAD ROCKWALL, TX 75087

**RNDI COMPANIES INC** 519 E INTERSATE 30 # 157 ROCKWALL, TX 75087

MORENO ANTONIO AND SUZANNE T 402 WILDWOOD LANE ROCKWALL, TX 75087

> **ODOM JAY & ALISON 405 N FANNIN STREET** ROCKWALL, TX 75087

CURRENT RESIDENT 406 N GOLIAD ROCKWALL, TX 75087

501 N ALAMO ROCKWALL, TX 75087

502 N GOLIAD ROCKWALL, TX 75087

503 N GOLIAD ST ROCKWALL, TX 75087

ALSOBROOK DAVID 505 CARRIAGE TRL ROCKWALL, TX 75087

CURRENT RESIDENT 506 N ALAMO ROCKWALL, TX 75087

**MORGAN RHONA L &** 508 N ALAMO RD

FANG PROPERTIES LLC 536 LOMA VISTA HEATH, TX 75032

CURRENT RESIDENT 404 N GOLIAD ROCKWALL, TX 75087

CURRENT RESIDENT 405 N GOLIAD ROCKWALL, TX 75087

MORGAN NANCY D 429 PARK PLACE BLVD ROCKWALL, TX 75087

CURRENT RESIDENT 501 N GOLIAD ROCKWALL, TX 75087

CURRENT RESIDENT 503 N ALAMO ROCKWALL, TX 75087

BYRUM RICKY CONN AND JO ANN 504 N ALAMO RD ROCKWALL, TX 75087

> **TUCKER PAMELA** 505 N ALAMO RD ROCKWALL, TX 75087

CURRENT RESIDENT 506 N GOLIAD ROCKWALL, TX 75087

CAWTHON RICK 508 NASH ST ROCKWALL, TX 75087

ROMO SEAN R AND STACEY M 544 LAUREL LN FATE, TX 75087

ROCKWALL, TX 75087

CURRENT RESIDENT

CURRENT RESIDENT

CURRENT RESIDENT

CURRENT RESIDENT 601 N ALAMO ROCKWALL, TX 75087

CURRENT RESIDENT 602 N GOLIAD ROCKWALL, TX 75087

CURRENT RESIDENT 604 GOLIAD ROCKWALL, TX 75087

CURRENT RESIDENT 605 N ALAMO ROCKWALL, TX 75087

IRBY DENNIS 703 N GOLIAD ST ROCKWALL, TX 75087

CURRENT RESIDENT 705 N ALAMO RD ROCKWALL, TX 75087

CALABRESE CORINNA RAE 707 N ALAMO RD ROCKWALL, TX 75087

CRISWELL BARBARA 7110 HUNT LANE ROCKWALL, TX 75087

CURRENT RESIDENT 802 N GOLIAD ROCKWALL, TX 75087

MILDER SCOTT & LESLIE 830 SHORES BLVD ROCKWALL, TX 75087 HALL DOUGLAS A & MARCI 601 N FANNIN ST ROCKWALL, TX 75087

HAMILTON JOANN 603 N ALAMO RD ROCKWALL, TX 75087

DOMINGUEZ, JOSE AND JOHANNA 604 N ALAMO RD ROCKWALL, TX 75087

> SMITH G DAVID 702 N GOLIAD ST ROCKWALL, TX 75087

J-PEG PROPERTIES LLC 704 N GOLIAD ROCKWALL, TX 75087

CURRENT RESIDENT 705 N GOLIAD ST ROCKWALL, TX 75087

CURRENT RESIDENT 708 N ALAMO ROCKWALL, TX 75087

CHRISTENSEN VALERIE 801 N GOLIAD ROCKWALL, TX 75087

SEAMANS RANDY KALIN AND RACHEL K 803 N ALAMO ROCKWALL, TX 75087

> KILLION OLIN R 8709 DALROCK RD ROWLETT, TX 75089

CARDENAS CECILIO & CARMEN 602 N ALAMO ROAD ROCKWALL, TX 75087

> CURRENT RESIDENT 603 N GOLIAD ROCKWALL, TX 75087

CURRENT RESIDENT 604 N GOLIAD ROCKWALL, TX 75087

CURRENT RESIDENT 703 N ALAMO RD ROCKWALL, TX 75087

J-PEG PROPERTIES LLC 704 N GOLIAD ROCKWALL, TX 75087

CURRENT RESIDENT 706 N ALAMO ROCKWALL, TX 75087

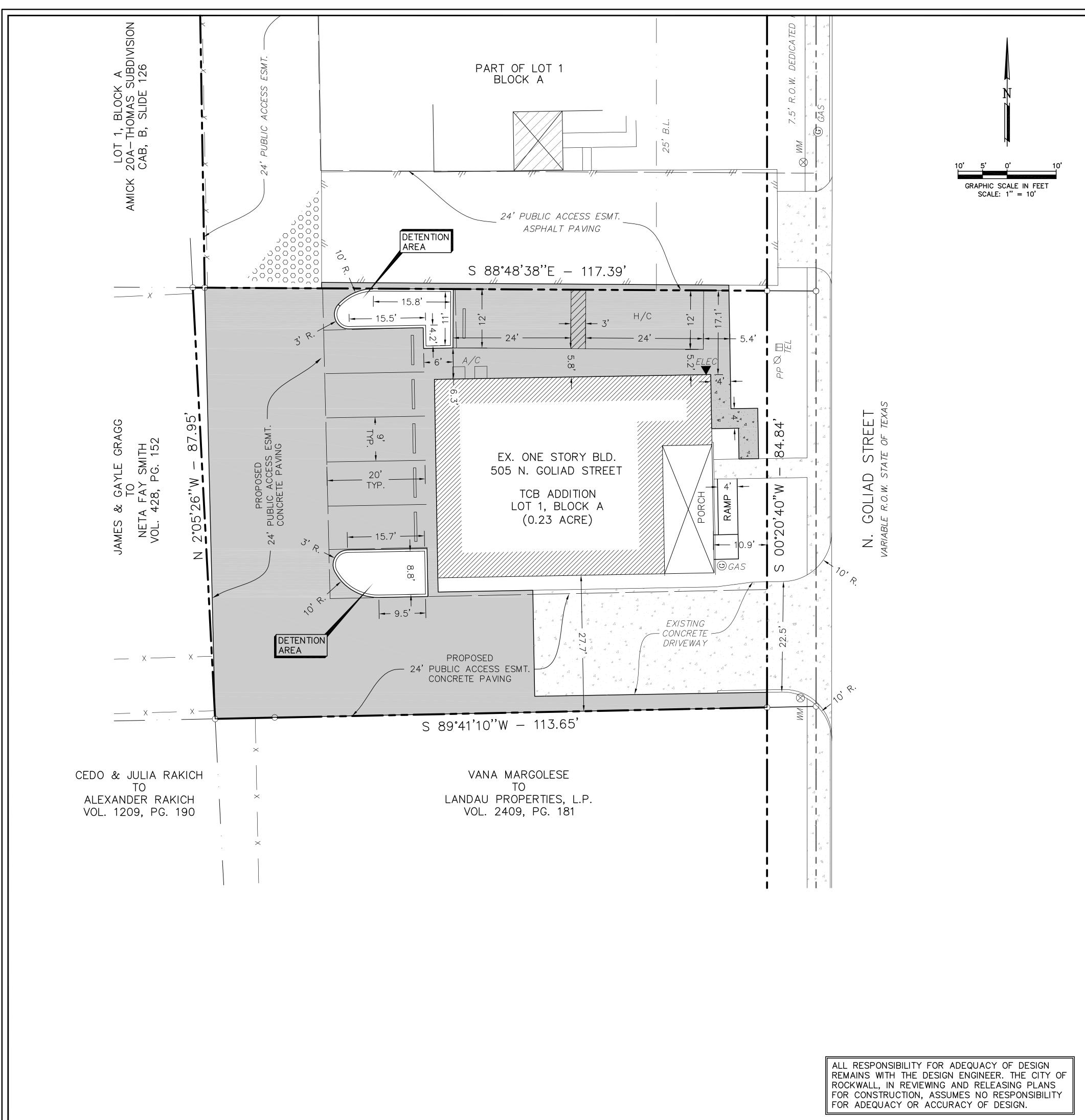
CURRENT RESIDENT 710 N ALAMO ROCKWALL, TX 75087

GUEVARA CARLOS & MONICA A 802 N ALAMO RD ROCKWALL, TX 75087

> CURRENT RESIDENT 803 N GOLIAD ST ROCKWALL, TX 75087

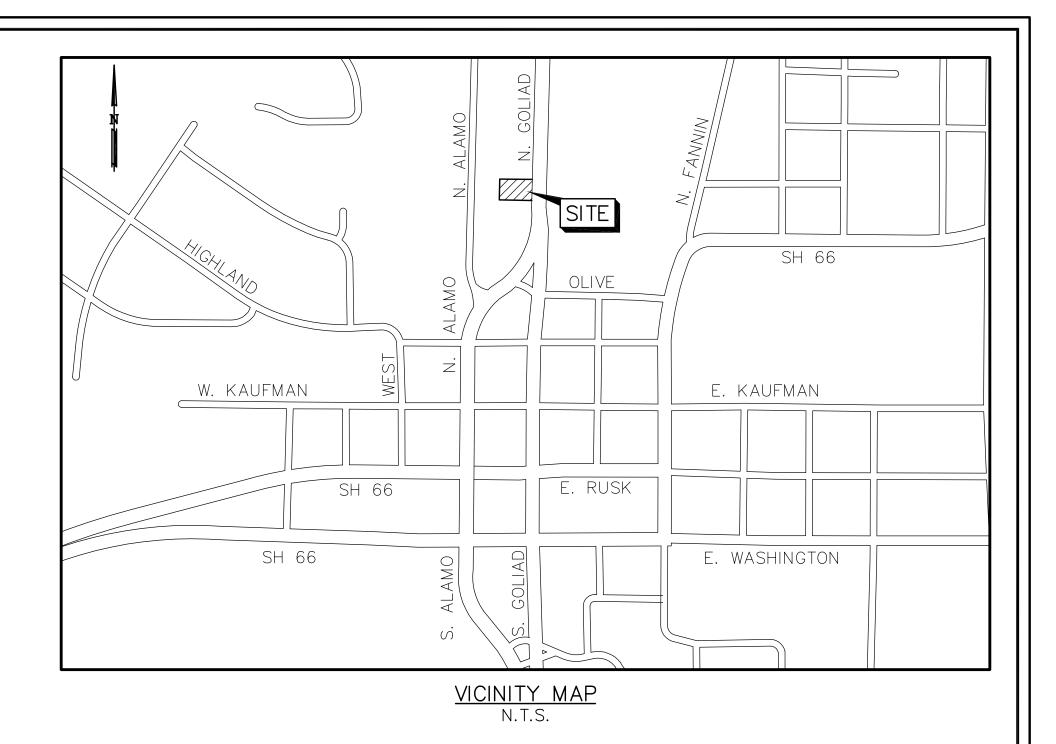
KILLION OLIN R & AGATHA 8709 DALROCK RD ROWLETT, TX 75089 POINTER PRICE AND 906 N GOLIAD STREET ROCKWALL, TX 75087 CONSELMAN EQUITIES LLC PO BOX 2284 ROCKWALL, TX 75087 LAND HEADQUARTERS COMPANY INC PO BOX 69 KEY BISCAYNE, FL 33149

LAYTON ERIC A PO BOX 998 ROCKWALL, TX 75087



SURVEY INFO PROVIDED B IS NOT RES TOPOGRAPH

> THE INFOR RECORD D RESPONSI INFORMAT CONTRAC AND CONT PRIOR TO

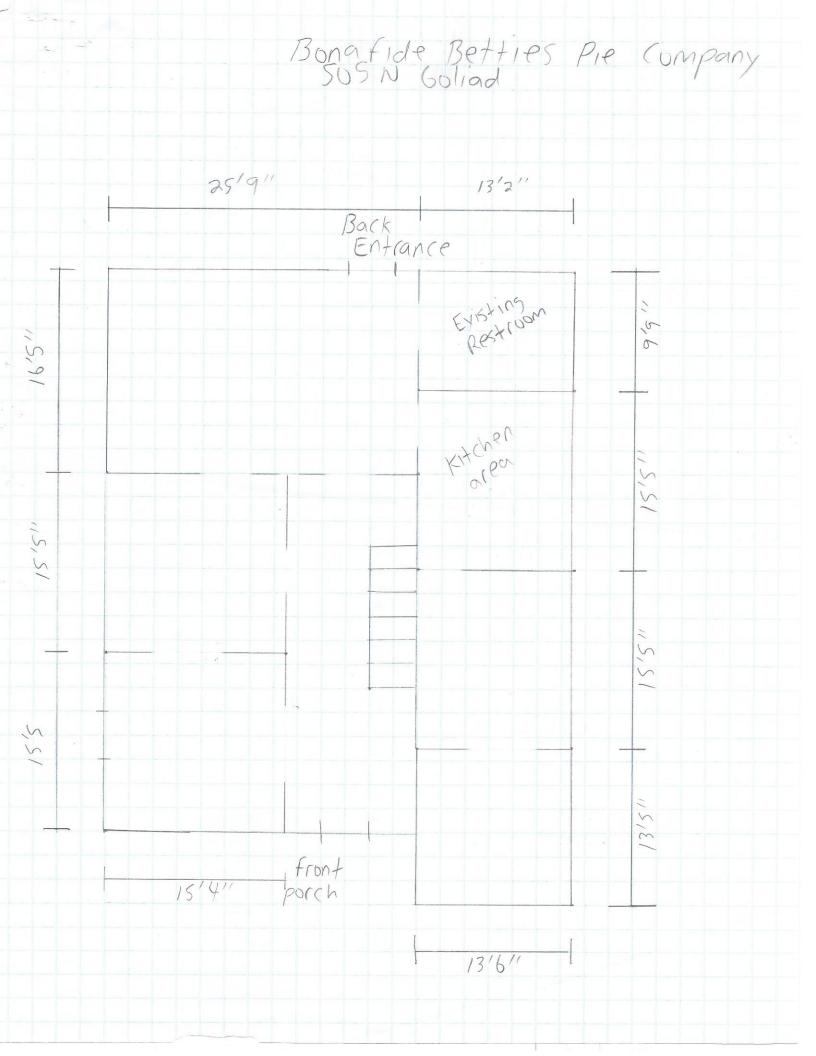


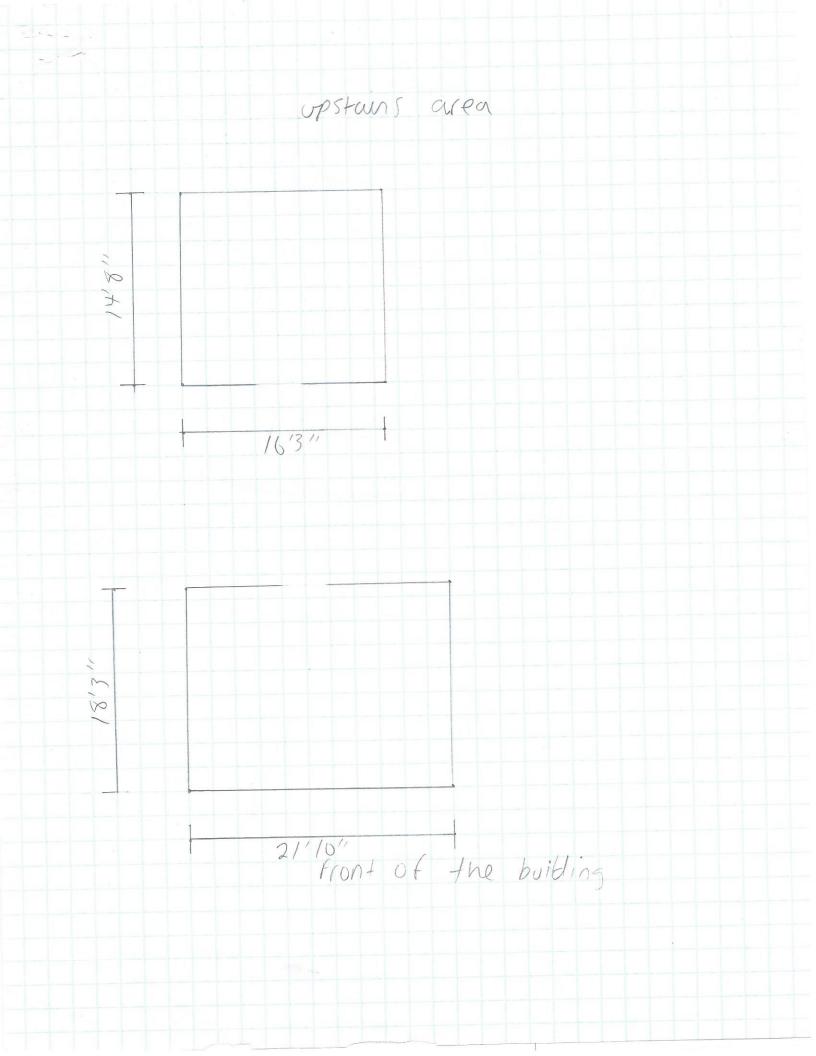
<u>OWNER:</u> TCB CONSTRUCTION GROUP, LLC. 906 N. GOLIAD STREET ROCKWALL, TEXAS 75087

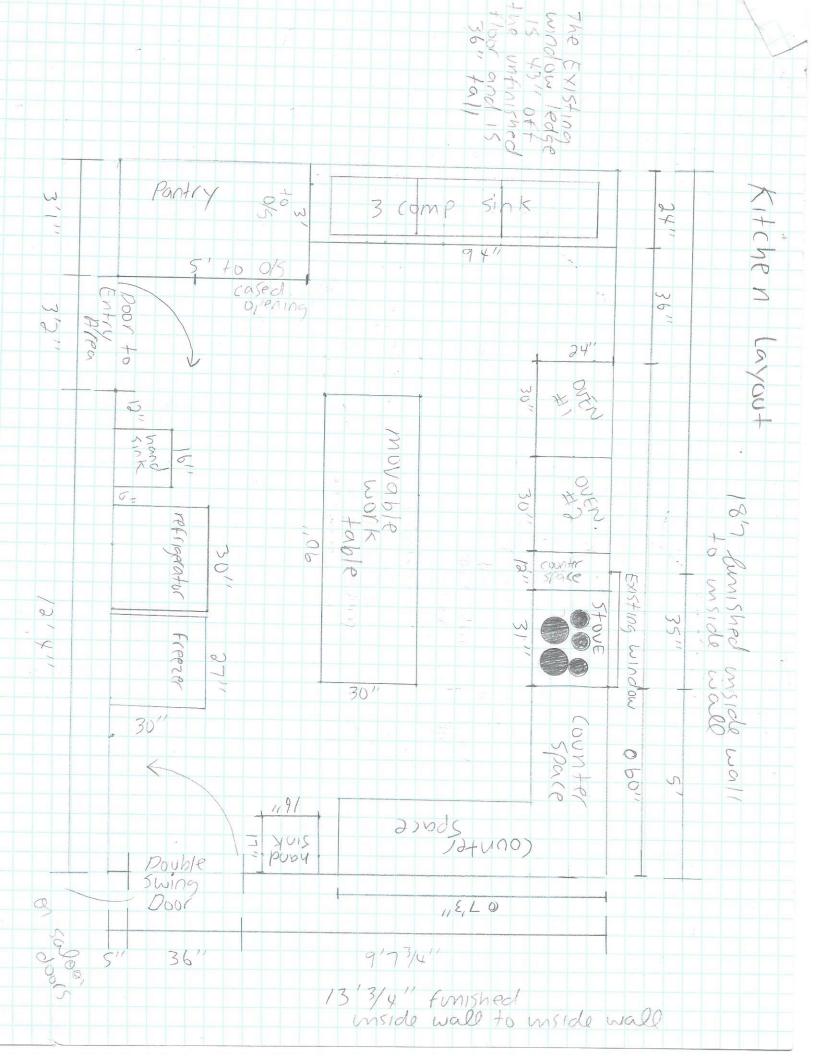
SITE DATA

LOT AREA	10,019 SF ~ 0.23 AC
ZONING	PD-50 NORTH GOLIAD OVERLAY DISTRICT
INSIDE BUILDING AREA	1916 SF
FRONT PORCH	264 SF
PARKING REQUIRED	8 SPACES
PARKING PROVIDED	7 SPACES

	BY TUAN P. L SEALED DOCUI THE RESPONSI	TUAN PLA TUAN PLA 9969 CENSE CENSE CENSE CENSE CENSE CENSE CENSE CENSE CENSE CENSE CENSE CENSE CENSE CENSE CENSE CENSE CENSE CENSE CENSE CENSE CENSE CENSE CENSE CENSE CENSE CENSE CENSE CENSE CENSE CENSE CENSE CENSE CENSE CENSE CENSE CENSE CENSE CENSE CENSE CENSE CENSE CENSE CENSE CENSE CENSE CENSE CENSE CENSE CENSE CENSE CENSE CENSE CENSE CENSE CENSE CENSE CENSE CENSE CENSE CENSE CENSE CENSE CENSE CENSE CENSE CENSE CENSE CENSE CENSE CENSE CENSE CENSE CENSE CENSE CENSE CENSE CENSE CENSE CENSE CENSE CENSE CENSE CENSE CENSE CENSE CENSE CENSE CENSE CENSE CENSE CENSE CENSE CENSE CENSE CENSE CENSE CENSE CENSE CENSE CENSE CENSE CENSE CENSE CENSE CENSE CENSE CENSE CENSE CENSE CENSE CENSE CENSE CENSE CENSE CENSE CENSE CENSE CENSE CENSE CENSE CENSE CENSE CENSE CENSE CENSE CENSE CENSE CENSE CENSE CENSE CENSE CENSE CENSE CENSE CENSE CENSE CENSE CENSE CENSE CENSE CENSE CENSE CENSE CENSE CENSE CENSE CENSE CENSE CENSE CENSE CENSE CENSE CENSE CENSE CENSE CENSE CENSE CENSE CENSE CENSE CENSE CENSE CENSE CENSE CENSE CENSE CENSE CENSE CENSE CENSE CENSE CENSE CENSE CENSE CENSE CENSE CENSE CENSE CENSE CENSE CENSE CENSE CENSE CENSE CENSE CENSE CENSE CENSE CENSE CENSE CENSE CENSE CENSE CENSE CENSE CENSE CENSE CENSE CENSE CENSE CENSE CENSE CENSE CENSE CENSE CENSE CENSE CENSE CENSE CENSE CENSE CENSE CENSE CENSE CENSE CENSE CENSE CENSE CENSE CENSE CENSE CENSE CENSE CENSE CENSE CENSE CENSE CENSE CENSE CENSE CENSE CENSE CENSE CENSE CENSE CENSE CENSE CENSE CENSE CENSE CENSE CENSE CENSE CENSE CENSE CENSE CENSE CENSE CENSE CENSE CENSE CENSE CENSE CENSE CENSE CENSE CENSE CENSE CENSE CENSE CENSE CENSE CENSE CENSE CENSE CENSE CENSE CENSE CENSE CENSE CENSE CENSE CENSE CENSE CENSE CENSE CENSE CENSE CENSE CENSE CENSE CENSE CENSE CENSE CENSE CENSE CENSE CENSE CENS	<u>/3/19</u> . ALTERATION OPER NOTIFICATION	OF A TO		
		CONCEPT H	PLAN			
FORMATION ON THIS DRAWING WAS BY OTHERS. LAM CONSULTING ENGINEERING SPONSIBLE FOR THE ACCURACY OF THE HIC MAPPING NOR BENCHMARK DATUM.	TCB ADDITION – LOT 1, BLOCK A BONAFIDE BETTIES PIES CO. 505 N. GOLIAD STREET ROCKWALL, TEXAS 75087					
ORMATION SHOWN ON THIS PLAN IS FROM DRAWINGS. THE ENGINEER IS NOT SIBLE FOR THE ACCURACY OF THE ATION SHOWN ON THIS DRAWING. CTOR SHALL FIELD VERIFY ALL UTILITIES NTACT ALL UTILITY COMPANIES 48 HRS		CONSULTING EN 6804 WILHELMINA SACHSE, TEXAS 7 Phone (214) 766- www.lamcivil.co Firm #F-9763	NGINEERING DRIVE 5048 -1011 om			
O ANY EXCAVATION. 1-800-DIG TESS	DESIGN: LCE DRAWN: CTL	CHECK: LCE DATE: APRIL 2019	SCALE: AS NOTED PROJECT: 632-19	2 of 6		
	Divanti, UTL	A RE 2013				







## CITY OF ROCKWALL

### ORDINANCE NO. <u>19-XX</u>

#### SPECIFIC USE PERMIT NO. S-XXX

AN ORDINANCE OF THE CITY COUNCIL OF THE CITY OF TEXAS, AMENDING PLANNED DEVELOPMENT ROCKWALL. DISTRICT 50 (PD-50) [ORDINANCE NO. 17-19] AND THE UNIFIED DEVELOPMENT CODE [ORDINANCE NO. 04-38] OF THE CITY OF ROCKWALL, TEXAS, AS PREVIOUSLY AMENDED, SO AS TO GRANT A SPECIFIC USE PERMIT (SUP) TO ALLOW FOR A RESTAURANT LESS THAN 2,000 SF WITHOUT A DRIVE-THROUGH OR DRIVE-IN FACILITY ON A 0.23-ACRE PARCEL OF LAND. ZONED PLANNED DEVELOPMENT DISTRICT 50 (PD-50) FOR **RESIDENTIAL OFFICE (RO) DISTRICT LAND USES, AND BEING** IDENTIFIED AS BLOCK 20B OF THE AMICK ADDITION, CITY OF ROCKWALL, ROCKWALL COUNTY, TEXAS; PROVIDING FOR SPECIAL CONDITIONS: PROVIDING FOR A PENALTY OR FINE NOT TO EXCEED THE SUM OF TWO THOUSAND DOLLARS (\$2,000.00) FOR EACH OFFENSE; PROVIDING FOR Α SEVERABILITY CLAUSE; PROVIDING FOR A REPEALER CLAUSE; **PROVIDING FOR AN EFFECTIVE DATE.** 

**WHEREAS**, a request has been made by Chris Lam, P.E. of Lam Consulting for the approval of a Specific Use Permit (SUP) for a *Restaurant Less Than 2,000 SF without a Drive-Through or Drive-In* on a 0.23-acre parcel of land, zoned Planned Development District 50 (PD-50) for Residential Office (RO) District land uses, situated within the North Goliad Corridor Overlay (NGC OV) District, and being identified as Block 20B of the Amick Addition, City of Rockwall, Rockwall County, Texas, addressed as 505 N. Goliad Street, and being more specifically depicted in *Exhibit 'A'* of this ordinance, which herein after shall be referred to as the *Subject Property* and incorporated by reference herein; and

**WHEREAS**, the Planning and Zoning Commission of the City of Rockwall and the governing body of the City of Rockwall, in compliance with the laws of the State of Texas and the ordinances of the City of Rockwall, have given the requisite notices by publication and otherwise, and have held public hearings and afforded a full and fair hearing to all property owners generally, and to all persons interested in and situated in the affected area and in the vicinity thereof, the governing body in the exercise of its legislative discretion has concluded that the Planned Development District 50 (PD-50) [*Ordinance No. 17-19*] and the Unified Development Code [*Ordinance No. 04-38*] of the City of Rockwall should be amended as follows:

# NOW, THEREFORE, BE IT ORDAINED BY THE CITY COUNCIL OF THE CITY OF ROCKWALL, TEXAS:

**SECTION 1.** That Planned Development District 50 (PD-50) [*Ordinance No. 17-19*] and the Unified Development Code [*Ordinance No. 04-38*] of the City of Rockwall, as heretofore amended, be and the same is hereby amended so as to grant a Specific Use Permit (SUP) allowing for the establishment of a *Restaurant Less than 2,000 SF without a Drive-Through or Drive-In* as stipulated by Article *IV, Permissible Uses,* of the Unified Development Code [*Ordinance No. 04-38*] on the *Subject Property*; and

**SECTION 2.** That the *Subject Property* shall be used and developed only in the manner and for the purposes described in this Specific Use Permit (SUP) ordinance and as specifically set forth in *Planned Development District 50* (*PD-50*), and *Section 1.1, Land Use Schedule*, of *Article IV, Permissible Uses*, and *Subsection 4.02, Residential Office (RO) District, of Section 4, Commercial (C) Districts, of Article V, District Development Standards, and Subsection 6.04, North Goliad Corridor Overlay (NGC OV) District, of Section 6, Overlay Districts, of Article V, of the Unified Development Code [Ordinance No. 04-38] of the City of Rockwall as heretofore amended, as amended herein by the granting of this zoning change, and as my be amended in the future, and shall be subject to the following additional conditions:* 

## 2.1 OPERATIONAL CONDITIONS

The following conditions pertain to the operation of a *Restaurant Less Than 2,000 SF without a Drive-Through or Drive-in (restaurant)* land use on the *Subject Property* and conformance to these requirements is necessary for continued operations:

- 1) The development and operation of a *restaurant* land use shall generally conform to the *Concept Plan* depicted in *Exhibit 'B'* of this ordinance;
- 2) The operation of the *restaurant* land use shall be limited to the area on the first floor as depicted in the *Floor Plan* attached in *Exhibit 'C'* of this ordinance;
- 3) The use of the second floor area shall be limited to storage only. Any other use will require additional parking spaces.

## 2.2 COMPLIANCE

Approval of this ordinance in accordance with Section 8.3, *Council Approval or Denial*, of Article II, *Authority and Administrative Procedures*, of the Unified Development Code (UDC) will require compliance to the following:

 Upon obtaining a Certificate of Occupancy (CO), should any business or establishment operating under the guidelines of this ordinance fail to meet the minimum operational requirements set forth herein and outlined in the Unified Development Code (UDC), the City Council may (*after proper notice*) initiate proceedings to revoke the Specific Use Permit (SUP) in accordance with Section 4.4.(3) of Article IV, *Permissible Uses*, of the Unified Development Code (UDC).

**SECTION 3.** That the official zoning map of the City be corrected to reflect the changes in zoning described herein.

**SECTION 4.** That all ordinances of the City of Rockwall in conflict with the provisions of this ordinance be, and the same are hereby repealed to the extent of that conflict.

**SECTION 5.** Any person, firm, or corporation violating any of the provisions of this ordinance shall be deemed guilty of a misdemeanor and upon conviction shall be punished by a penalty of fine not to exceed the sum of *TWO THOUSAND DOLLARS* (*\$2,000.00*) for each offence and each and every day such offense shall continue shall be deemed to constitute a separate offense.

**SECTION 6.** If any section or provision of this ordinance or the application of that section or provision to any person, firm, corporation, situation or circumstance is for any reason judged invalid, the adjudication shall not affect any other section or provision of this ordinance or the

application of any other section or provision to any other person, firm, corporation, situation or circumstance, and the City Council declares that it would have adopted the valid portions and applications of the ordinance without the invalid parts and to this end the provisions of this ordinance shall remain in full force and effect.

**SECTION 7.** That this ordinance shall take effect immediately from and after its passage;

PASSED AND APPROVED BY THE CITY COUNCIL OF THE CITY OF ROCKWALL, TEXAS, THIS THE 3<sup>RD</sup> DAY OF MAY, 2019.

	Jim Pruitt	, Mayor	
ATTEST:			
Kristy Cole, City Secretary			
APPROVED AS TO FORM:			
Frank J. Garza, City Attorney			
1 <sup>st</sup> Reading: <u><i>May 20, 2019</i></u>			
2 <sup>nd</sup> Reading: <u>June 3, 2019</u>			
2 110000119. <u>00110 0, 2010</u>			
Z2019-009: SUP for Restaurant in PD-50	Page   3	Citv of Rod	ckwall, Texas
Ordinance No. 10 VV: CLID # C. VVV	•		

Ordinance No. 19-XX; SUP # S-XXX

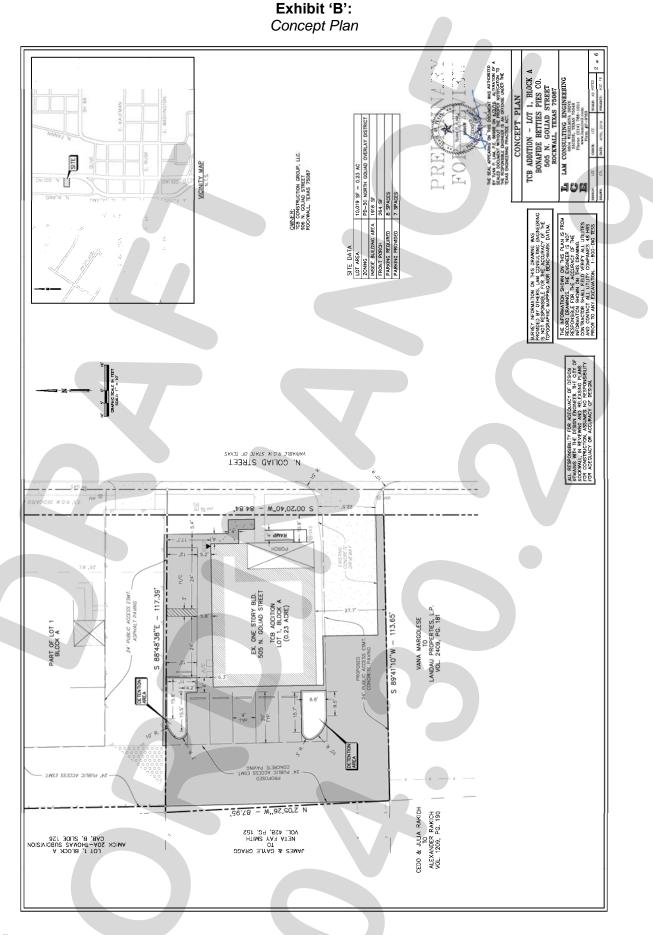
## Exhibit 'A':


Legal Description: Block 20B, Amick Addition Address: 505 N. Goliad Street



Z2019-009: SUP for Restaurant in PD-50 Ordinance No. 19-XX; SUP # S-XXX

Page | 4





## Project Plan Review History



Project Number Project Name Type Subtype Status	Z2019-010 SUP for Guest Quarters ZONING SUP Staff Review		Owne Appli	= (	•		Applied Approved Closed Expired Status	4/12/2019	LM
Site Address 777 CORNELIUS R	D	<b>City, State Z</b> i ROCKWALL	-				Zoning		
Subdivision		Tract 2-4		Block	<b>Lot No</b> 2-4	<b>Parcel No</b> 0072-0000-0002-0	<b>General Pla</b> D4-OR	n	
Type of Review / No	tes Contact	Sent	Due	Received	Elapsed Status		Remarks		
BUILDING	Russell McDowell	4/18/2019	4/25/2019	4/18/2019	APPROV	/ED			
- How do you p	Sarah Hager 59 AM SH) s to Mt. Zion. We will need lan on dealing with sewer? puilding going to be placed	the letter from			6 COMME serve this location.	-			
FIRE (4/22/2019 4:4 Approved, unol lays) of a fire la	Ariana Hargrove	4/12/2019 access (fire land fire apparatus	4/19/2019 es) shall be pr access roadw	rovided such th vay. (Exception:	The fire code officia	e exterior of the buil al is authorized to inc	rease the dimer	nsion of 150 f	eet (45 720
-	hall be so spaced such that ater supply capable of supp	-		_			verifying capab	ilities shall be	e witnessed
by the Fire Mar PLANNING	shal Division prior to vertic Korey Brooks		n. 4/19/2019	4/25/2019	13 COMME	INTS	Comments		

Type of Review / Notes Contact Sent Due Received Elapsed Status Remarks	Type of Review / Notes			Due	Received	Elapsed Status	
-------------------------------------------------------------------------	------------------------	--	--	-----	----------	----------------	--

Z2019-010 SUP for Guest Quarters and Barn/Agricultural Building

Please address the following comments (M= Mandatory Comments; I = Informational Comments).

I.1 This is a request by Dwayne Cain of EVSR (D), LLC for the approval of a Specific Use Permit (SUP) for a guest quarters/secondary living unit and barn or agricultural accessory building on a 10.61-acre portion of a larger 26.078-acre tract of land identified as Tract 2 & 2-4 of the W. M. Dalton Survey, Abstract No. 72, City of Rockwall, Rockwall County, Texas, zoned Agricultural (AG) District, addressed as 777 & 839 Cornelius Road.

I.2 For questions or comments concerning this case, please contact Korey Brooks in the Planning Department at (972) 772-6434 or email kbrooks@rockwall.com.

M.3 For reference, include the case number (Z2019-010) in the lower right hand corner of all pages on future submittals.

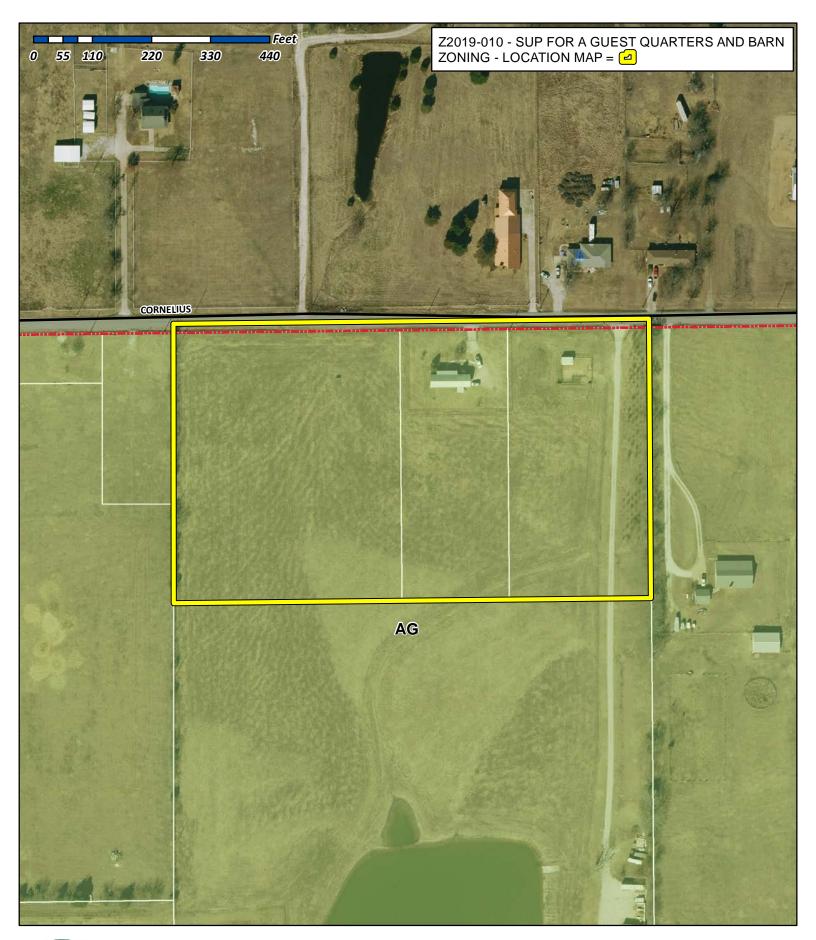
M.4 Please provide a site plan showing where the building will be located.

M.5 Please note that the property will not be able to be subdivided as provided. A remainder tract be created, the parcels show two different owners, and the remainder tract no longer has frontage.

1.6 Staff has identified the aforementioned items necessary to continue the submittal process. Please make these revisions and corrections, and provide any additional information that is requested by May 7, 2019. The Planning and Zoning Worksession for this case is April 30, 2019 and the Planning and Zoning Meeting for this case is May 14, 2019.

1.7 The projected City Council dates for this request are May 20, 2019 and June 3, 2019.

M.8 A representative is required to attend all meetings.

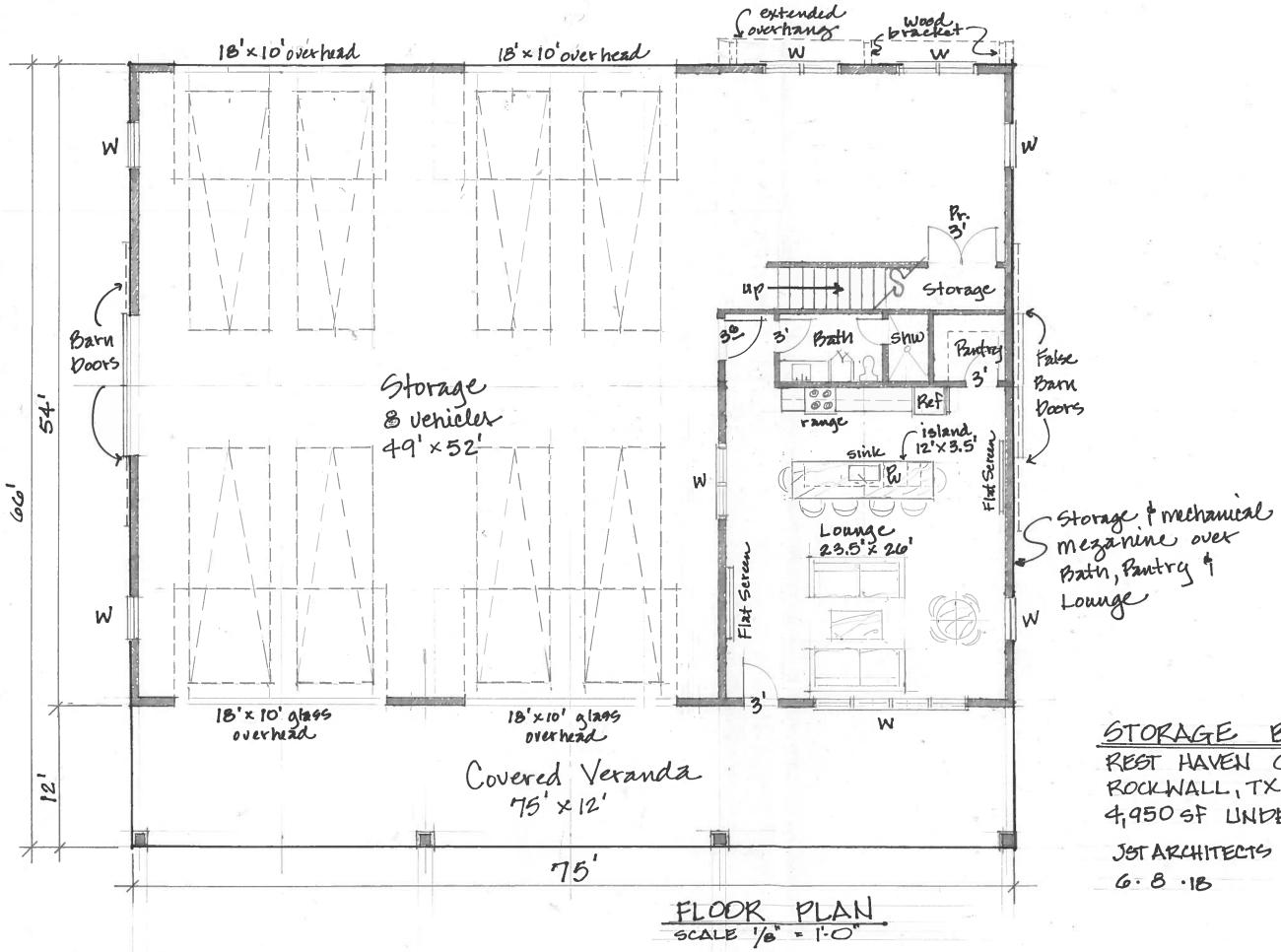




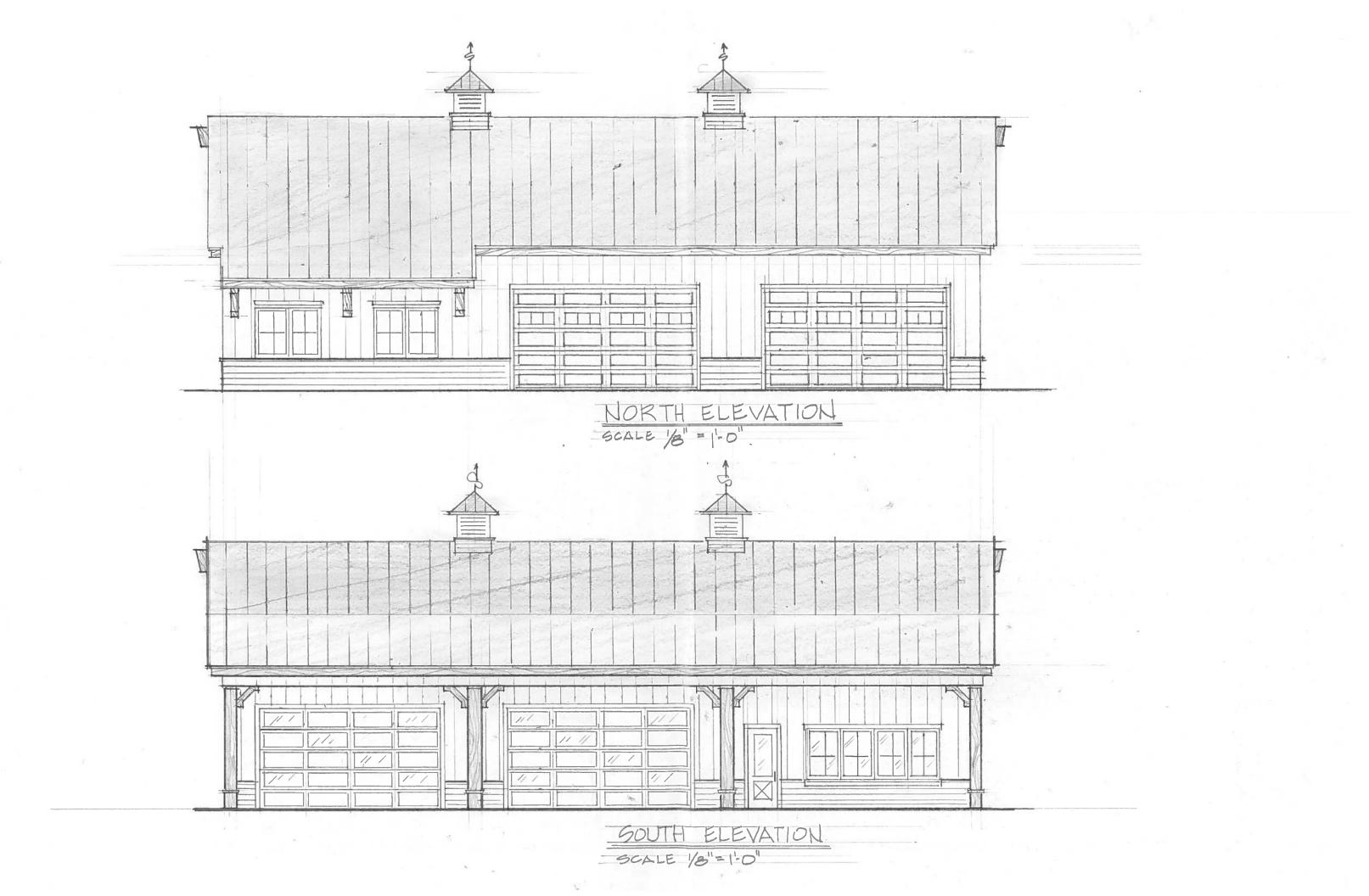
## City of Rockwall Planning & Zoning Department


Planning & Zoning Department 385 S. Goliad Street Rockwall, Texas 75032 (P): (972) 771-7745 (W): www.rockwall.com The City of Rockwall GIS maps are continually under development and therefore subject to change without notice. While we endeavor to provide timely and accurate information, we make no guarantees. The City of Rockwall makes no warranty, express or implied, including warranties of merchantability and fitness for a particular purpose. Use of the information is the sole responsibility of the user.





STORAGE BARN REST HAVEN CEMETERY ROCKWALL, TX 4,950 SF UNDER ROOF JST ARCHITECTS DALLAG, TX







## **CITY OF ROCKWALL**

## ORDINANCE NO. <u>19-XX</u>

### SPECIFIC USE PERMIT NO. S-XXX

AN ORDINANCE OF THE CITY COUNCIL OF THE CITY OF AMENDING ROCKWALL, TEXAS, THE UNIFIED DEVELOPMENT CODE (UDC) OF THE CITY OF ROCKWALL. ROCKWALL COUNTY TEXAS, AS PREVIOUSLY AMENDED, SO AS TO GRANT A SPECIFIC USE PERMIT (SUP) TO ALLOW FOR A GUEST QUARTERS/SECONDARY LIVING UNIT AND BARN OR AGRICULTURAL ACCESSORY BUILDING IN AN AGRICULTURAL (AG) DISTRICT, SITUATED ON A 10.61-ACRE PORTION OF A LARGER 26.078-ACRE TRACT OF LAND, IDENTIFIED AS TRACT 2 & 2-4 OF THE W. M. DALTON SURVEY, ABSTRACT NO. 72, CITY OF ROCKWALL, ROCKWALL COUNTY, TEXAS; PROVIDING FOR SPECIAL CONDITIONS: PROVIDING FOR A PENALTY OF FINE NOT TO EXCEED THE SUM OF TWO THOUSAND DOLLARS (\$2,000.00) FOR EACH OFFENSE; PROVIDING FOR A SEVERABILITY CLAUSE: PROVIDING FOR A REPEALER CLAUSE: PROVIDING FOR AN EFFECTIVE DATE.

WHEREAS, the City has received a request from Dwayne Cain of ECSR (D), LLC for the approval of a Specific Use Permit (SUP) to allow a *guest quarters/secondary living unit* and *barn or agricultural accessory building* in an Agricultural (AG) District on a 10.61-acre portion of a larger 26.078-acre parcel of land described as Tract 2 & 2-4 of the W. M. Dalton Survey, Abstract No. 72, City of Rockwall, Rockwall County, Texas, zoned Agricultural (AG) District, addressed as 777 & 839 Cornelius Road, and being more specifically depicted in *Exhibit* 'A' of this ordinance, which herein after shall be referred to as the *Subject Property* and incorporated by reference herein; and

**WHEREAS**, the Planning and Zoning Commission of the City of Rockwall and the governing body of the City of Rockwall, in compliance with the laws of the State of Texas and the ordinances of the City of Rockwall, have given the requisite notices by publication and otherwise, and have held public hearings and afforded a full and fair hearing to all property owners generally, and to all persons interested in and situated in the affected area and in the vicinity thereof, the governing body in the exercise of its legislative discretion has concluded that the Unified Development Code (UDC) [Ordinance No. 04-38] of the City of Rockwall should be amended as follows:

NOW, THEREFORE, BE IT ORDAINED by the City Council of the City of Rockwall, Texas;

**SECTION 1.** That the Unified Development Code (UDC) [*Ordinance No. 04-38*] of the City of Rockwall, as heretofore amended, be and the same is hereby amended so as to grant a Specific Use Permit (SUP) allowing a *guest quarters/secondary living unit* and *barn or agricultural accessory building,* as stipulated by Section 1, *Land Use Schedule,* of Article IV, *Permissible Uses,* of the Unified Development Code (UDC) [*Ordinance No. 04-38*], on the *Subject Property;* and,

Page 1

**SECTION 2.** That the Specific Use Permit (SUP) shall be subject to the requirements set forth in Subsection 2.01, Agricultural (AG) District, of Section 2, Agricultural Districts, of Article V, District Development Standards, of the Unified Development Code (UDC) [Ordinance No. 04-38] as heretofore amended and as may be amended in the future, and shall be subject to the following:

## 2.1 OPERATIONAL CONDITIONS

The following conditions pertain to the operation of a *guest quarters/secondary living unit* and *barn or agricultural accessory building* on the *Subject Property* and conformance to these conditions is required for continued operations:

- 1) The guest quarters/secondary living unit and barn or agricultural accessory building shall generally conform to the concept plan and building elevations depicted in *Exhibits* 'B' & 'C' of this ordinance;
- 2) The guest quarters/secondary living unit and barn or agricultural accessory building shall not be utilized for a non-residential and/or non-agricultural land use.
- 3) The guest quarters/secondary living unit and barn or agricultural accessory building shall be ancillary to the existing single-family home.
- 4) The guest quarters/secondary living unit and barn or agricultural accessory building shall not be altered so that the structure is less than 2,000 SF or greater than 4,050 SF.
- 5) The guest quarters/secondary living unit and barn or agricultural accessory building shall be exempt from the masonry requirements stipulated by Section 7.01, *Residential Development Standards*, of Article V, *District Development Standards*, of the Unified Development Code (UDC).
- 6) The subject property shall not be subdivided in such a way that the property does not meet the minimum requirement of ten (10) acres in size for a *barn or agricultural accessory building.*
- 7) The guest quarters/secondary living unit and barn or agricultural accessory building shall be located behind the front façade of the primary structure and be subject to the same building setbacks as the primary structure.
- 8) The guest quarters/secondary living unit and barn or agricultural accessory building shall not be sold or conveyed separately without meeting the requirements of the Unified Development Code (UDC).

## 2.2 COMPLIANCE

Approval of this ordinance in accordance with Section 8.3, *Council Approval or Denial*, of Article II, *Authority and Administrative Procedures*, of the Unified Development Code (UDC) will require compliance to the following:

1) Upon obtaining a Building Permit, should the subject property--which is subject to the guidelines of this ordinance--fail to meet the minimum operational requirements set forth herein and outline in the Unified Development Code (UDC), the City Council may (*after proper notice*) initiate proceedings to revoke the Specific Use Permit (SUP) in accordance

with Section 4.4.(3) of Article IV, *Permissible Uses*, of the Unified Development Code (UDC).

**SECTION 3.** That the official zoning map of the City be corrected to reflect the changes in zoning described herein.

**SECTION 4.** That all ordinances of the City of Rockwall in conflict with the provisions of this ordinance be, and the same are hereby repealed to the extent of that conflict.

**SECTION 5.** Any person, firm, or corporation violating any of the provisions of this ordinance shall be deemed guilty of a misdemeanor and upon conviction shall be punished by a penalty of fine not to exceed the sum of *TWO THOUSAND DOLLARS* (\$2,000.00) for each offence and each and every day such offense shall continue shall be deemed to constitute a separate offense.

**SECTION 6.** If any section or provision of this ordinance or the application of that section or provision to any person, firm, corporation, situation or circumstance is for any reason judged invalid, the adjudication shall not affect any other section or provision of this ordinance or the application of any other section or provision to any other person, firm, corporation, situation or circumstance, and the City Council declares that it would have adopted the valid portions and applications of the ordinance without the invalid parts and to this end the provisions of this ordinance shall remain in full force and effect.

**SECTION 7.** That this ordinance shall take effect immediately from and after its passage.

PASSED AND APPROVED BY THE CITY COUNCIL OF THE CITY OF ROCKWALL, TEXAS, THIS THE 3<sup>RD</sup> DAY OF JUNE, 2019.

ATTEST:

Jim Pruitt, Mayor

Kristy Cole, City Secretary

**APPROVED AS TO FORM:** 

Frank J. Garza, City Attorney

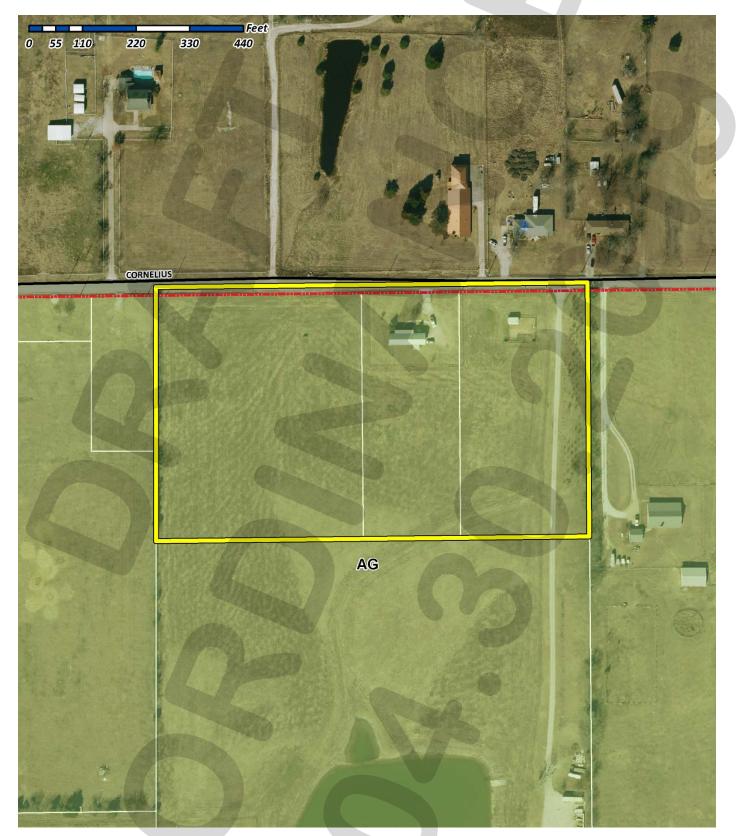
1<sup>st</sup> Reading: <u>May 20, 2019</u>

2<sup>nd</sup> Reading: June 3, 2019

Z2019-010: SUP for a Guest Quarters Agricultural Accessory Building Ordinance No. 19-XX; SUP # S-XXX Page 3

## Exhibit 'A' Zoning Exhibit

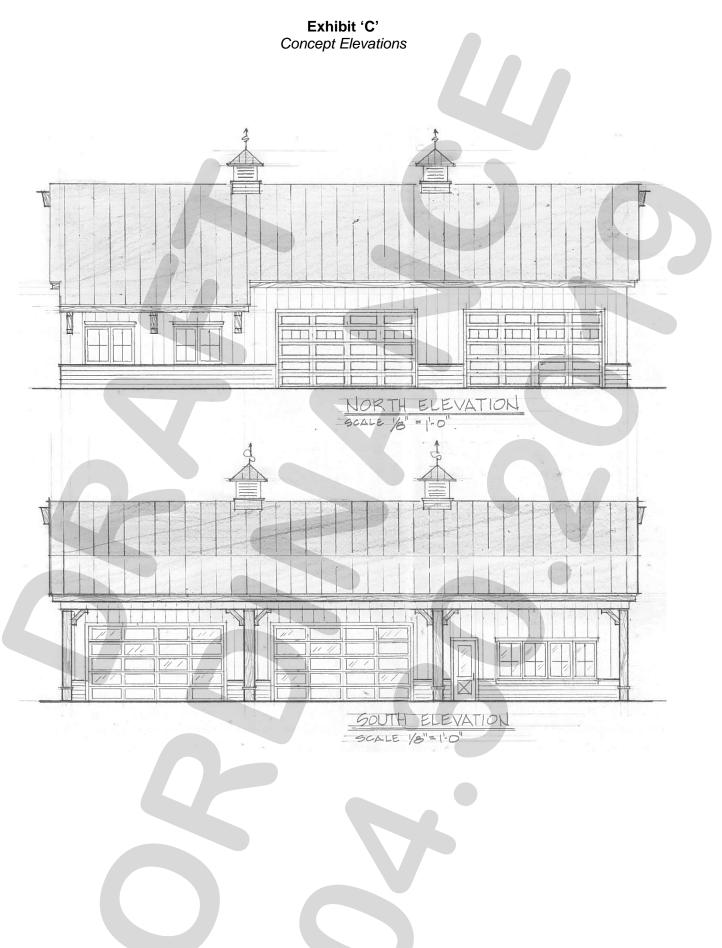
## <u>Address:</u> 777 & 839 Cornelius Road <u>Legal Description:</u> Tract 2 & 2-4 of the W. M. Dalton Survey, Abstract No. 72



Z2019-010: SUP for a Guest Quarters Agricultural Accessory Building Ordinance No. 19-XX; SUP # S-XXX

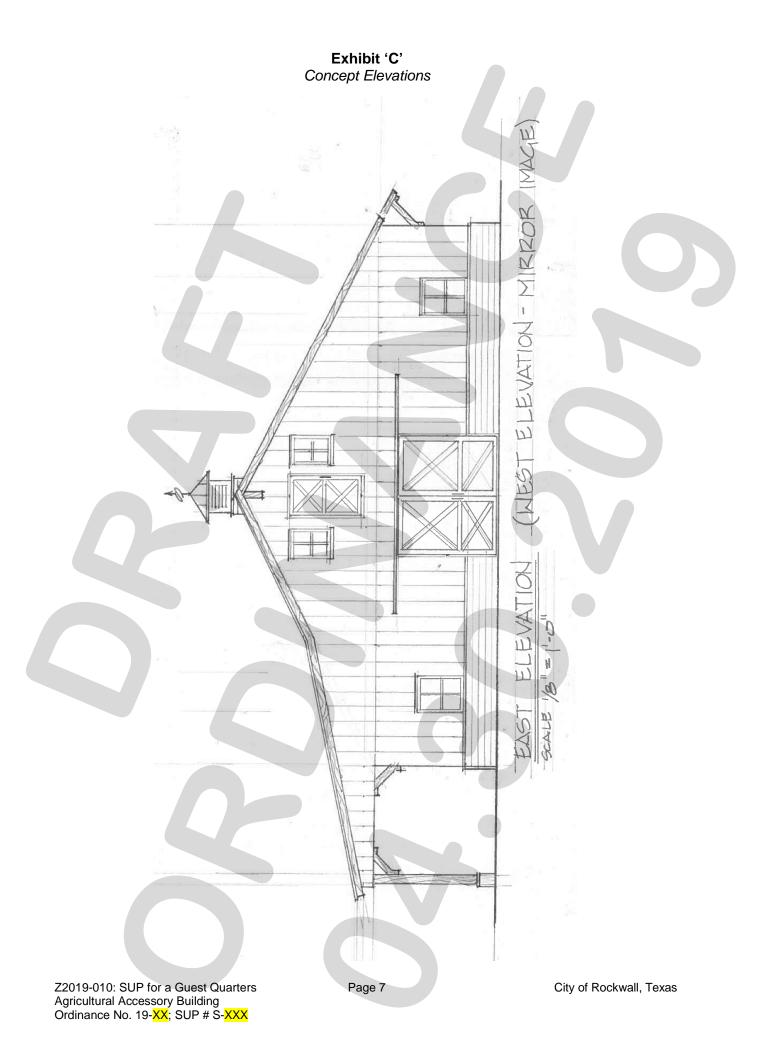
Page 4





Z2019-010: SUP for a Guest Quarters Agricultural Accessory Building Ordinance No. 19-XX; SUP # S-XXX

Page 6



### **Project Plan Review History**



4/15/2019 IM

Applied

Project Number	Z2019-011		Owner	RRDC, LT	D.		Approved	
Project Name	Amendment to PD-47		Applicant	RRDC, LT			Closed	
Туре	ZONING						Expired	
Subtype	PD						Status	
Status	Staff Review							
Site Address		City, State Zip						
3231 RIDGE RD		, TX					Zoning	
Subdivision		Tract		Block	Lot No	Parcel No	General Plan	
BENTON COURT		104			104	0207-0000-0104	4-00-0R	

Type of Review / Notes	Contact	Sent	Due	Received	Elapsed Status	Remarks
ENGINEERING	Amy Williams	4/15/2019	4/22/2019			
FIRE	Ariana Hargrove	4/15/2019	4/22/2019	4/22/2019	7 APPROVED	
PLANNING	Korey Brooks	4/15/2019	4/22/2019	4/25/2019	10 COMMENTS	Comments

Z2019-011 PD Amendment for PD 47

Please address the following comments (M= Mandatory Comments; I = Informational Comments).

I.1 This is a request by Scott Lewis of RRDC, LTD for the approval of an amendment to Planned Development District 47 (PD-47) [Ordinances 99-17 & 07-04] being a 14.4715-acre tract of land identified as Tract 104 of the E. Teal Survey, Abstract No. 207 and Lot 1, Block A, First Christian Church, Disciples of Christ Addition, City of Rockwall, Rockwall County, Texas, zoned Planned Development District 47 (PD-47) for Single-Family 10 (SF-10) District land uses, situated within the Scenic Overlay (SOV) District, generally located at the northeast corner of the intersection of Ridge Road [FM-740] and White Road.

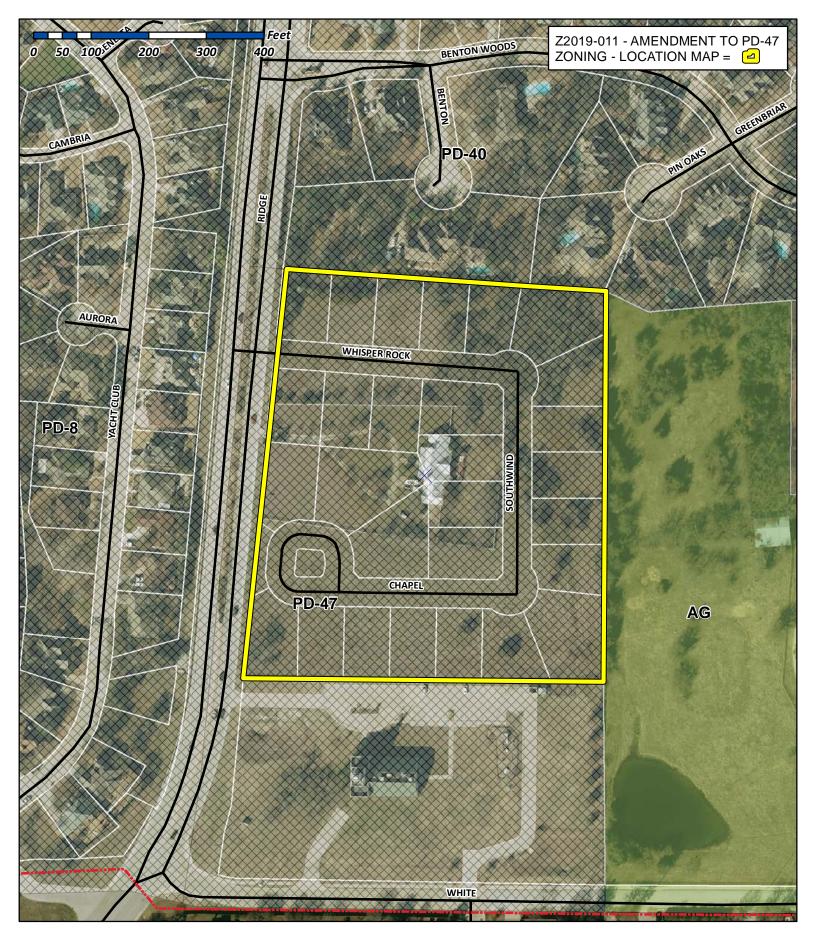
I.2 For questions or comments concerning this case, please contact Korey Brooks in the Planning Department at (972) 772-6434 or email kbrooks@rockwall.com. M.3 For reference, include the case number (Z2019-011) in the lower right hand corner of all pages on future submittals.

M.4 Please review the attached ordinance and provide comments.

1.6 Staff has identified the aforementioned items necessary to continue the submittal process. Please make these revisions and corrections, and provide any additional information that is requested by May 7, 2019. The Planning and Zoning Worksession for this case is April 30, 2019 and the Planning and Zoning Meeting for this case is May 14, 2019.

1.7 The projected City Council dates for this request are May 20, 2019 and June 3, 2019.

M.8 A representative is required to attend all meetings.





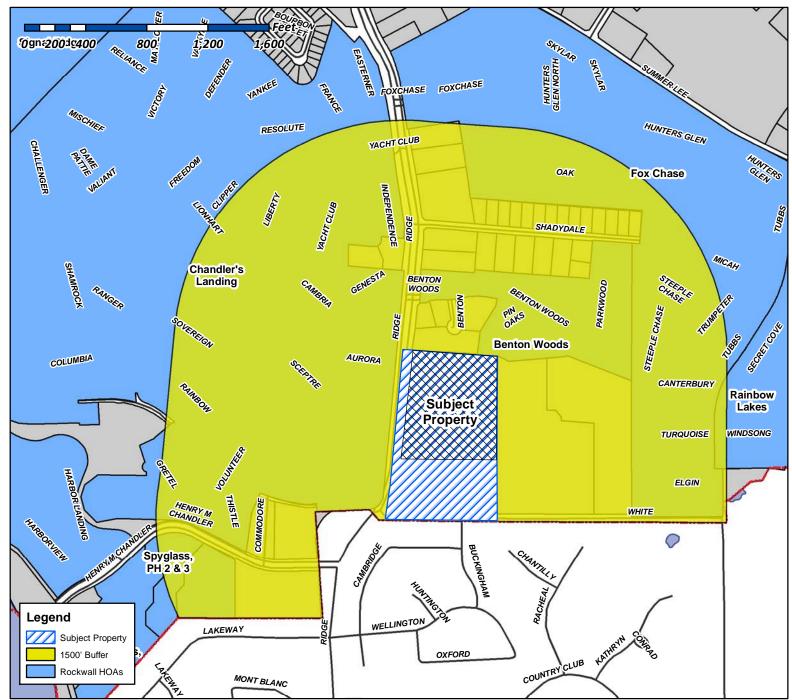
Planning & Zoning Department 385 S. Goliad Street Rockwall, Texas 75032 (P): (972) 771-7745 (W): www.rockwall.com The City of Rockwall GIS maps are continually under development and therefore subject to change without notice. While we endeavor to provide timely and accurate information, we make no guarantees. The City of Rockwall makes no warranty, express or implied, including warranties of merchantability and fitness for a particular purpose. Use of the information is the sole responsibility of the user.



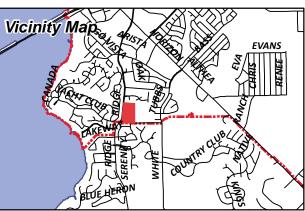
**City of Rockwall** 

Planning & Zoning Department 385 S. Goliad Street Rockwall, Texas 75087 (P): (972) 771-7745 (W): www.rockwall.com The City of Rockwall GIS maps are continually under development and therefore subject to change without notice. While we endeavor to provide timely and accurate information, we make no guarantees. The City of Rockwall makes no warranty, express or implied, including warranties of merchantability and fitness for a particular purpose. Use of the information is the sole responsibility of the user.





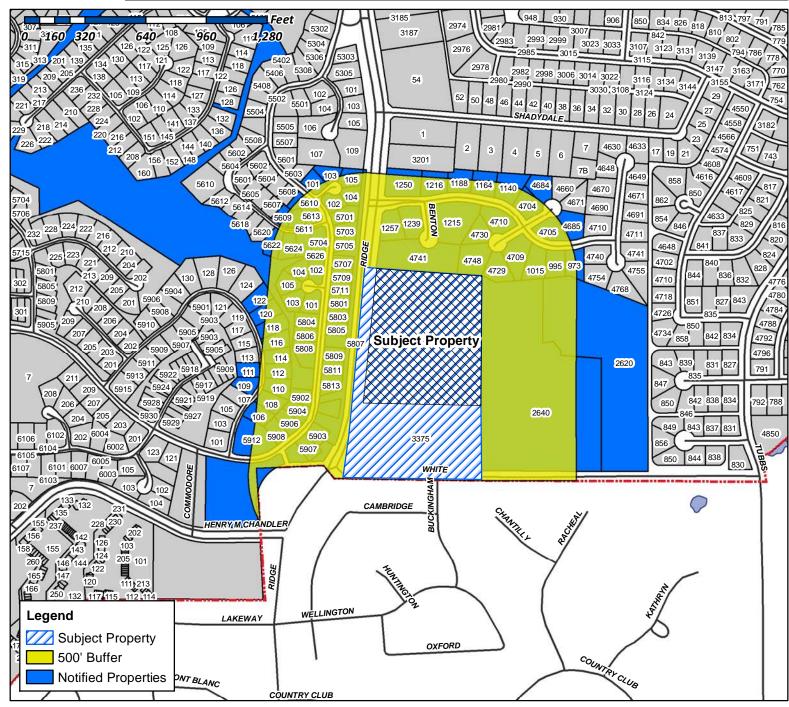
Case Number:Z2019-011Case Name:Amendment to PD-47Case Type:ZoningZoning:Planned Development District 47 (PD-47)Case Address:3231 Ridge Road



Date Created: 4/17/2019 For Questions on this Case Call (972) 771-7745

# **City of Rockwall**

Planning & Zoning Department 385 S. Goliad Street Rockwall, Texas 75087 (P): (972) 771-7745 (W): www.rockwall.com The City of Rockwall GIS maps are continually under development and therefore subject to change without notice. While we endeavor to provide timely and accurate information, we make no guarantees. The City of Rockwall makes no warranty, express or implied, including warranties of merchantability and fitness for a particular purpose. Use of the information is the sole responsibility of the user.



Case Number:Z2019-011Case Name:Amendment to PD-47Case Type:ZoningZoning:Planned Development District (PD-47)Case Address:3231 Ridge Road



Date Created: 4/17/2019 For Questions on this Case Call (972) 771-7745 CORDILLERA INTERNATIONAL LLC **1 EASTSHORE ROAD** HEATH, TX 75032

MCKINNEY KENT L & NARSHA 1015 BENTON WOODS DR ROCKWALL, TX 75032

> CURRENT RESIDENT 103 AURORA CIR ROCKWALL, TX 75032

GARZA ROY A & DULCE R **104 GENESTA PLACE** ROCKWALL, TX 75032

HATFIELD GAROLD SCOTT 106 SCEPTRE DR ROCKWALL, TX 75032

HOWES JAN **110 SCEPTRE DR** ROCKWALL, TX 75032

**RIERA CRISTINA 114 SCEPTRE DR** ROCKWALL, TX 75032

TIMBES GARY R & ELIZABETH S 1164 BENTON WOODS DR ROCKWALL, TX 75032

> CURRENT RESIDENT 120 SCEPTRE DR ROCKWALL, TX 75032

CURRENT RESIDENT 1206 WHISPER ROCK DR ROCKWALL, TX 75032

CURRENT RESIDENT 101 GENESTA PL ROCKWALL, TX 75032

NORTHCUTT LEIGH **102 AURORA CIR** ROCKWALL, TX 75032

WEEKS MARY **103 GENESTA PL** ROCKWALL, TX 75032

LANCASTER RONALD R & BRENDA R 105 AURORA CIR ROCKWALL, TX 75032

> CURRENT RESIDENT 108 SCEPTRE DR

JOHNSTON MICHAEL & ANN **111 SCEPTRE DR** ROCKWALL, TX 75032

EDWARDS RICHARD J 1140 BENTON WOODS DR ROCKWALL, TX 75032

**118 SCEPTRE DR** ROCKWALL, TX 75032

1202 WHISPER ROCK DR ROCKWALL, TX 75032

CURRENT RESIDENT 1207 CHAPEL DR ROCKWALL, TX 75032

SEELEY LISA JONI 101 AURORA CIR ROCKWALL, TX 75032

WARREN JEFFREY DWAYNE ETUX 102 GENESTA PL ROCKWALL, TX 75032

> **O'BRIEN PATRICIA C 104 AURORA CIRCLE** ROCKWALL, TX 75032

TURNER CATHERINE 105 GENESTA PL ROCKWALL, TX 75032

REED ANGEL **109 SCEPTRE DRIVE** ROCKWALL, TX 75032

PRITCHETT THOMAS AARON **112 SCEPTRE DR** ROCKWALL, TX 75032

> **BRELAND JULIA AND 116 SCEPTRE DR** ROCKWALL, TX 75032

MARSHALL GREGORY S & JOANNA **1188 BENTON WOODS DRIVE** ROCKWALL, TX 75032

> CURRENT RESIDENT 1203 CHAPEL DR ROCKWALL, TX 75032

CURRENT RESIDENT 1210 WHISPER ROCK DR ROCKWALL, TX 75032

JASIN PAUL A

CURRENT RESIDENT

ROCKWALL, TX 75032

CURRENT RESIDENT 1211 CHAPEL DR ROCKWALL, TX 75032

CURRENT RESIDENT 1215 BENTON WOODS ROCKWALL, TX 75032

HAMILTON LARRY WAYNE & REBA DIANE 1216 BENTON WOODS DR ROCKWALL, TX 75032

> CURRENT RESIDENT 1218 WHISPER ROCK DR ROCKWALL, TX 75032

> CURRENT RESIDENT 1221 WHISPER ROCK DR ROCKWALL, TX 75032

CURRENT RESIDENT 1224 CHAPEL DR ROCKWALL, TX 75032

HARRISON DOUGLAS C 1257 BENTON WOODS DRIVE ROCKWALL, TX 75032

COGBURN DEWAYNE AND GLENNA 2400 TRINITY COURT HEATH, TX 75032

VANHORN WILLIAM & PENNI AND 3021 RIDGE RD SUITE A-66 ROCKWALL, TX 75032

STARRLO ENTERPRISES LLC SERIES C 4604 MCWILLIAMS COURT PLANO, TX 75093 CURRENT RESIDENT 1213 WHISPER ROCK DR ROCKWALL, TX 75032

CURRENT RESIDENT 1215 CHAPEL DR ROCKWALL, TX 75032

CURRENT RESIDENT 1217 WHISPER ROCK DR ROCKWALL, TX 75032

CURRENT RESIDENT 1219 CHAPEL DR ROCKWALL, TX 75032

CURRENT RESIDENT 1222 WHISPER ROCK DR ROCKWALL, TX 75032

CURRENT RESIDENT 1239 BENTON WOODS DR ROCKWALL, TX 75032

CONFIDENTIAL 152 SHEPHERDS GLEN RD ROCKWALL, TX 75032

HIMMELREICH STEVEN D & NANCY L 2620 WHITE RD ROCKWALL, TX 75032

> SCHUMANN SHERRY 306 COUNTY ROAD 1581 ALBA, TX 75410

AUSBURN CHARLES NEAL 4614 GILBERT AVE DALLAS, TX 75219 CURRENT RESIDENT 1214 WHISPER ROCK DR ROCKWALL, TX 75032

CURRENT RESIDENT 1216 CHAPEL DR ROCKWALL, TX 75032

CURRENT RESIDENT 1218 CHAPEL DR ROCKWALL, TX 75032

CAMIEL JEFFREY M 122 SCEPTRE DR ROCKWALL, TX 75032

CURRENT RESIDENT 1223 CHAPEL DR ROCKWALL, TX 75032

PATEL VIBHA & SATISH 1250 BENTON WOODS DR ROCKWALL, TX 75032

ENGINEERING CONCEPTS 201 WINDCO CIRCLE 0 WYLIE, TX 75098

DUHON CRAIG R & DONNA L 2640 WHITE RD ROCKWALL, TX 75032

FIRST CHRISTIAN CHURCH 3375 RIDGE ROAD ROCKWALL, TX 75032

ANSARI CYRUS 4684 GREENBRIAR CT ROCKWALL, TX 75032 HAIN MARGARET GUNTHER AND 4685 GREENBRIAR CT HEATH, TX 75032

MCKINNEY TERRY L SR AND DEBORAH A 4709 PIN OAKS CIRCLE ROCKWALL, TX 75032

> DENNARD RICHARD C 4730 PIN OAKS CIRCLE ROCKWALL, TX 75032

CURRENT RESIDENT 4801 SOUTHWIND DR ROCKWALL, TX 75032

CURRENT RESIDENT 4808 SOUTHWIND DR ROCKWALL, TX 75032

CURRENT RESIDENT 4813 SOUTHWIND DR ROCKWALL, TX 75032

CURRENT RESIDENT 4821 SOUTHWIND DR ROCKWALL, TX 75032

CURRENT RESIDENT 5611 CAMBRIA DR ROCKWALL, TX 75032

COOPER NEAL B 5624 CAMBRIA DR ROCKWALL, TX 75032

LANG JOSEPH W III & 5703 YACHT CLUB DR ROCKWALL, TX 75032 PARKS TODD L AND RHONDA DENISE 4704 GREENBRIAR CT ROCKWALL, TX 75032

WOLOV MATTHEW & KRISTINA 4710 PIN OAKS CIR ROCKWALL, TX 75032

GRAND-LIENARD ROBERT J III AND DIANA L 4741 BENTON CT ROCKWALL, TX 75032

> CURRENT RESIDENT 4804 SOUTHWIND DR ROCKWALL, TX 75032

4809 SOUTHWIND DR ROCKWALL, TX 75032

4816 SOUTHWIND DR ROCKWALL, TX 75032

**BROWN IAN AND JESSICA** 5609 CAMBRIA DR ROCKWALL, TX 75032

GARDNER MICHAEL J 5613 CAMBRIA DR ROCKWALL, TX 75032

**GREEN KRIS & CORI** 5626 CAMBRIA DR ROCKWALL, TX 75032

RICHARD J MALAK AND BARBARA E MALAK **REVOCABLE LIVING TRUST 5704 YACHT CLUB DRIVE** ROCKWALL, TX 75032

UNDERWOOD KEVIN W & KRISTINA K 4705 GREENBRIAR CT ROCKWALL, TX 75032

**BURGE RICK W & KATHRYN S** 4729 PIN OAKS CIR ROCKWALL, TX 75032

**BAILEY KENNETH AND MEREDITH** 4748 PIN OAKS CIR ROCKWALL, TX 75032

> CURRENT RESIDENT 4805 SOUTHWIND DR ROCKWALL, TX 75032

> CURRENT RESIDENT 4812 SOUTHWIND DR ROCKWALL, TX 75032

> CURRENT RESIDENT 4817 SOUTHWIND DR ROCKWALL, TX 75032

RANDOLPH JILL F 5610 YACHT CLUB DRIVE ROCKWALL, TX 75032

CURRENT RESIDENT 5622 CAMBRIA DR ROCKWALL, TX 75032

WEST RACHEL 5701 YACHT CLUB ROCKWALL, TX 75032

CURRENT RESIDENT 5705 YACHT CLUB DR ROCKWALL, TX 75032

CURRENT RESIDENT

CURRENT RESIDENT

CARDOZO DORENE 5707 YACHT CLUB DR ROCKWALL, TX 75032

BIXLER JOY S 5801 YACHT CLUB DR ROCKWALL, TX 75032

CURRENT RESIDENT 5804 YACHT CLUB DR ROCKWALL, TX 75032

CURRENT RESIDENT 5807 YACHT CLUB DR ROCKWALL, TX 75032

CATANIA ANTHONY J 5811 YACHT CLUB ROCKWALL, TX 75032

MANN ERIK 5903 YACHT CLUB DR ROCKWALL, TX 75032

CONFIDENTIAL 5907 YACHT CLUB DR ROCKWALL, TX 75032

CASSAR JEFFREY 6007 VOLUNTEER PLACE ROCKWALL, TX 75032

BROWN NIGEL M.H.O. 8039 WESTOVER DR DALLAS, TX 75231

BUTTERMORE BRADLEY 973 BENTON WOODS DR ROCKWALL, TX 75032 CURRENT RESIDENT 5709 YACHT CLUB DR ROCKWALL, TX 75032

WRIGHTSON DAVID J SR 5803 YACHT CLUB DR ROCKWALL, TX 75032

MINCKLER JOSEPH M & INGRID E 5805 YACHT CLUB DR ROCKWALL, TX 75032

> LANG NICOLE 5808 YACHT CLUB DR ROCKWALL, TX 75032

> CURRENT RESIDENT 5813 YACHT CLUB DR ROCKWALL, TX 75032

CURRENT RESIDENT 5904 YACHT CLUB DR ROCKWALL, TX 75032

TURNER LESLIE D 5908 YACHT CLUB DR ROCKWALL, TX 75032

UTHLAUT WILLIAM S 6540 BROADWAY BLVD GARLAND, TX 75043

STARNES KIMBERLY DAWN 8545 MIDWAY RD DALLAS, TX 75209

HERRIAGE JENNIFER RANEY & TIMOTHY 995 BENTON WOOD DRIVE ROCKWALL, TX 75032 CURRENT RESIDENT 5711 YACHT CLUB DR ROCKWALL, TX 75032

WRIGHTSON DAVID J & LUCY S 5803 YACHT CLUB DR ROCKWALL, TX 75032

> HUMES JENNIFER 5806 YACHT CLUB DRIVE ROCKWALL, TX 75032

CURRENT RESIDENT 5809 YACHT CLUB DR ROCKWALL, TX 75032

EAGAN LOIS MAUREEN 5902 YACHT CLUB DR ROCKWALL, TX 75032

JONES BRADLEY 5906 YACHT CLUB DR ROCKWALL, TX 75032

RABAH MUSTAFA HASAN 5912 YACHT CLUB DRIVE ROCKWALL, TX 75032

RAMSEY TERESA GALE AND 7047 LAVISTA DRIVE DALLAS, TX 75214

CSH 2016-2 BORROWER LLC 8665 EAST HARTFORD DR 0 SCOTTSDALE, AZ 85255

KJT FLYING PROPERTIES LLC PO BOX 1476 ROCKWALL, TX 75087

CURRENT RESIDENT

ROCKWALL, TX 7503

CHANDLERS LANDING COMMUNITY ASSOCIATION INC PO BOX 638 ROCKWALL, TX 75087

RAND PARTNERS LP PO BOX B TERRELL, TX 75160



April 12, 2019

Mr. Ryan Miller, AICP 385 S Goliad Rockwall, Texas 75032

#### RE: Whisper Rock Zoning Amendment

Dear Mr. Miller:

We are formally requesting to amend the PD-47 with the following changes:

**SECTION 5** 

- Item 2. Any structure constructed on lots in the tract shall have a minimum of 60% masonry exclusive of any windows. Any siding shall be cementous fiber material, with strict HOA over sight.
- Item 5. 55% maximum lot coverage of main house only, exclusive of driveway, pools & sidewalks.
- Item 9. No garages shall face street unless 20' back from front of structure. J swings allowed.

If you have any questions or have additional comments, please do not hesitate to contact me at 972-941-8410 or by email at matt@ecdlp.com

Thank you,

Todd Wintters, P.E. Engineering Concepts & Design, L.P.

#### CITY OF ROCKWALL

#### ORDINANCE NO. <u>19-XX</u>

AN ORDINANCE OF THE CITY COUNCIL OF THE CITY OF TEXAS. AMENDING PLANNED DEVELOPMENT ROCKWALL. DISTRICT 47 (PD-47) [ORDINANCES 99-17 AND 07-04] AND THE UNIFIED DEVELOPMENT CODE [ORDINANCE NO. 04-38] OF THE CITY OF ROCKWALL, AS HERETOFORE AMENDED, BY AMENDING THE DEVELOPMENT STANDARDS APPROVED WITH ORDINANCE NO. 99-17, BEING A 14.4712-ACRE TRACT OF LAND **IDENTIFIED TRACT 104 OF THE E. TEAL SURVEY, ABSTRACT NO.** 207 AND LOT 1, BLOCK A, FIRST CHRISTIAN CHURCH DISCIPLES OF CHRIST ADDITION, CITY OF ROCKWALL, ROCKWALL COUNTY, TEXAS, ZONED PLANNED DEVELOPMENT DISTRICT 47 (PD-47) AND MORE FULLY DEPICTED HEREIN BY EXHIBIT 'A' AND DESCRIBED HEREIN BY EXHIBIT 'B'; PROVIDING FOR SPECIAL CONDITIONS; PROVIDING FOR A PENALTY OF FINE NOT TO EXCEED THE SUM OF TWO THOUSAND DOLLARS (\$2,000.00) FOR EACH OFFENSE; PROVIDING FOR A SEVERABILITY CLAUSE; PROVIDING FOR A REPEALER CLAUSE; PROVIDING FOR AN EFFECTIVE DATE.

**WHEREAS**, the City has received a request by the applicant Scott Lewis of RRDC, LTD for the approval of an amendment to Planned Development District 47 (PD-47) for the purpose of amending the development standards approved with *Ordinance 99-17*, being a 14.4712-acre tract of land identified as Tract 104 of the E. Teal Survey, Abstract No. 207 and Lot 1, Block A, First Christian Church Disciples of Christ Addition, City of Rockwall, Rockwall County, Texas, zoned Planned Development District 47 (PD-47) [*Ordinances 99-17 and 07-04*], generally located at the northeast corner of the intersection of Ridge Road [*FM-740*] and White Road and more fully depicted in *Exhibit 'A'* and described in *Exhibit 'B'* of this ordinance, which hereinafter shall be referred to as the *Subject Property* and incorporated by reference herein; and

**WHEREAS**, the Planning and Zoning Commission of the City of Rockwall and the governing body of the City of Rockwall in compliance with the laws of the State of Texas and the ordinances of the City of Rockwall have given the requisite notices by publication and otherwise, and have held public hearings and afforded a full and fair hearing to all property owners generally and to all persons interested in and situated in the affected area, and in the vicinity thereof, and the governing body in the exercise of its legislative discretion, has concluded that Planned Development District 47 (PD-47) [*Ordinance No.'s 99-17 & 07-04*] and the Unified Development Code [*Ordinance No. 04-38*] should be amended as follows:

# NOW, THEREFORE, BE IT ORDAINED BY THE CITY COUNCIL OF THE CITY OF ROCKWALL, TEXAS:

**SECTION 1.** That the approval of this ordinance shall supersede all requirements stipulated in *Ordinance No.'s 99-17 & 07-04*;

**SECTION 2.** That the *Subject Property* shall be used only in the manner and for the purposes authorized by this Planned Development District ordinance and the Unified Development Code (UDC) [*Ordinance No. 04-38*] of the City of Rockwall as heretofore amended, as amended herein by granting this zoning change, and as may be amended in the future;

SECTION 3. That development of the Subject Property shall be in accordance with the

*Planned Development Concept Plan*, contained in *Exhibit 'C'* of this ordinance, attached hereto and incorporated herein by reference as *Exhibit 'C'*, which is deemed hereby to be a condition of approval of the amended zoning classification for the *Subject Property*;

**SECTION 4.** That development of the *Subject Property* shall be in accordance with the *Planned Development Standards*, described in *Exhibit 'D'* of this ordinance, attached hereto and incorporated herein by reference as *Exhibit 'D'*, which is deemed hereby to be a condition of approval of the amended zoning classification for the *Subject Property*;

**SECTION 5.** That any person, firm, or corporation violating any of the provisions of this ordinance shall be deemed guilty of a misdemeanor and upon conviction shall be punished by a penalty of fine not to exceed the sum of *Two Thousand Dollars* (\$2,000.00) for each offense and each and every day such offense shall continue shall be deemed to constitute a separate offense;

**SECTION 6.** That if any section, paragraph, or provision of this ordinance or the application of that section, paragraph, or provision to any person, firm, corporation or situation is for any reason judged invalid, the adjudication shall not affect any other section, paragraph, or provision of this ordinance or the application of any other section, paragraph or provision to any other person, firm, corporation or situation, nor shall adjudication affect any other section, paragraph, or provision of provision of the Unified Development Code, and the City Council declares that it would have adopted the valid portions and applications of the ordinance without the invalid parts and to this end the provisions for this ordinance are declared to be severable;

**SECTION 7.** The standards in this ordinance shall control in the event of a conflict between this ordinance and any provision of the Unified Development Code or any provision of the City Code, ordinance, resolution, rule, regulation, or procedure that provides a specific standard that is different from and inconsistent with this ordinance. References to zoning district regulations or other standards in the Unified Development Code (including references to the *Unified Development Code*), and references to overlay districts, in this ordinance or any of the Exhibits hereto are those in effect on the date this ordinance was passed and approved by the City Council of the City of Rockwall, Texas;

**SECTION 8.** That this ordinance shall take effect immediately from and after its passage;

PASSED AND APPROVED BY THE CITY COUNCIL OF THE CITY OF ROCKWALL, TEXAS,

THIS THE 3 <sup>RD</sup> DAY OF JUNE, 2019.		
ATTEST:	Jim Pruitt, <i>Mayor</i>	
Kristy Cole, City Secretary		
APPROVED AS TO FORM:		
Z2019-011: Amendment to PD-47 Ordinance No. 19- <mark>XX</mark> ; PD-47	Page 2	City of Rockwall, Texas

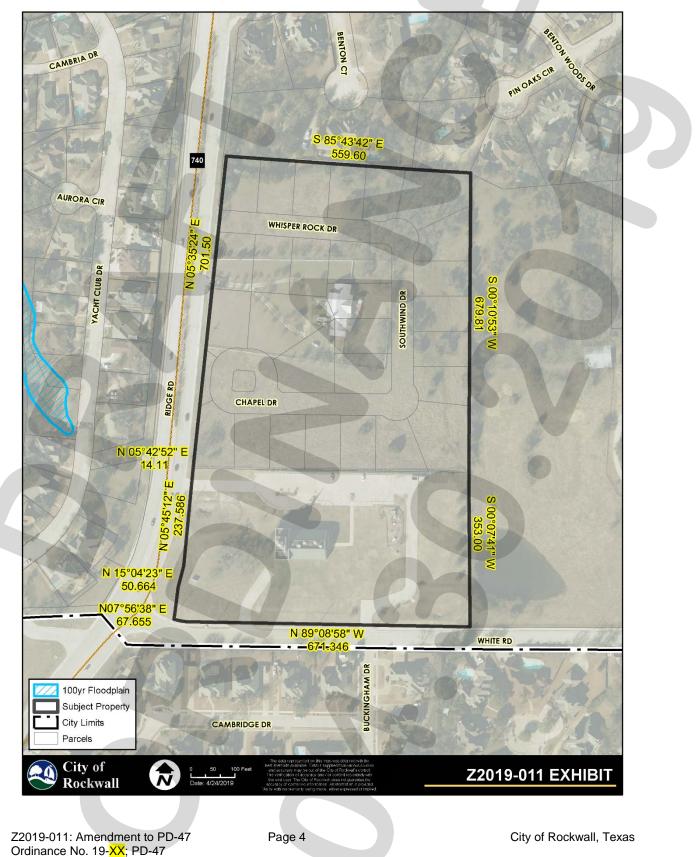
Frank J. Garza, City Attorney

1<sup>st</sup> Reading: <u>*May* 20, 2019</u>

2<sup>nd</sup> Reading: June 3, 2019

#### **Exhibit 'A'** Zoning Exhibit

<u>Legal Description:</u> Tract 104 of the E. Teal Survey, Abstract No. 201 and Lot 1, Block A, First Christian Church Disciples of Christ Addition



<u>Area 1</u>

STATE OF TEXAS COUNTY OF ROCKWALL

WHEREAS RRDC, LTD., BEING THE OWNER OF A TRACT OF land in the County of Rockwall, State of Texas, said tract being described as follows:

**BEING** a 9.477 acre tract of land situated in the Edward Teal Survey, Abstract No. 207, City of Rockwall, Rockwall County, Texas and being all of a called 9.4769 acre tract of land described in a deed to RRDC, LTD., recorded as instrument No. 20170000023557, Deed Records of Rockwall County, Texas (DRRCT), and being more particularly described as follows:

**BEGINNING** at a 5/8" iron rod with a yellow plastic cap stamped "RPLS 3963" set for corner in the iron rod with a yellow plastic cap stamped "RPLS 3963" set for corner in the RPLS 3963" set for corner in the set for corner in the east right-of-way line of Ridge Road (FM 740) at the northwest corner of said 9.4769 acre tract;

**THENCE** South 85 degrees 43 minutes 42 seconds East along the north line thereof and partly with the south lines of the original Benton Court Addition, an Addition to the City of Rockwall recorded in Cabinet D, Slide 69, and Benton Woods, an Addition to the City of Rockwall recorded in Cabinet C, Slide 254, all recorded in the Plat Records of Rockwall County, Texas (PRRCT), for a total distance of 559.60 feet to a point for corner near the base of a steel fence post at the northeast corner of said 9.4769 acre tract, common to the southwest corner of a called 12.000 acre tract described in a deed to Craig Duhon et ux, recorded in Volume 693, Page 228, (DRRCT), from which a 5/8" iron rod with a yellow plastic cap stamped "RPLS 3963" set for iron rod with a yellow plastic cap stamped "RPLS 3963" set for RPLS 3963" set for RPLS 3963" set for set for set for reference bears South 65 degrees 09 minutes 20 seconds West, a distance of 39.51 feet;

**THENCE** South 00 degrees 10 minutes 53 seconds West, along the common line of last mentioned tracts, a distance of 679.81 feet to a point for corner near the base of a plastic fence post at the southeast corner of said 9.4769 acre tract, common to the northeast corner of Lot 1, Block A, First Christian Church, Disciples of Christ, an Addition to the City of Rockwall recorded in Cabinet E, Slide 361 (PRRCT), from which a 5/8" iron rod with a yellow plastic cap iron rod with a yellow plastic cap stamped "RPLS 3963" set for reference bears South 61 degrees 43 minutes 15 seconds West, a RPLS 3963" set for reference bears South 61 degrees 43 minutes 15 seconds West, a set for reference bears South 61 degrees 43 minutes 15 seconds West, a set for reference bears South 61 degrees 43 minutes 15 seconds West, a set for reference bears South 61 degrees 43 minutes 15 seconds West, a set for reference bears South 61 degrees 43 minutes 15 seconds West, a set for reference bears South 61 degrees 43 minutes 15 seconds West, a set for reference bears South 61 degrees 43 minutes 15 seconds West, a set for reference bears South 61 degrees 43 minutes 15 seconds West, a set for reference bears South 61 degrees 43 minutes 15 seconds West, a set for reference bears South 61 degrees 43 minutes 15 seconds West, a set for reference bears South 61 degrees 43 minutes 15 seconds West, a set for reference bears South 61 degrees 43 minutes 15 seconds West, a set for reference bears South 61 degrees 43 minutes 15 seconds West, a set for reference bears South 61 degrees 43 minutes 15 seconds West, a set for reference bears South 61 degrees 43 minutes 15 seconds West, a set for reference bears South 61 degrees 43 minutes 15 seconds West, a set for reference bears South 61 degrees 43 minutes 15 seconds West, a set for reference bears South 61 degrees 43 minutes 15 seconds West, a set for reference bears South 61 degrees 43 minutes 15 seconds West, a set for reference bears South 61 degrees 43 minutes 15 seconds West, a set for reference bears

**THENCE** North 89 degrees 09 minutes 00 seconds West with the common line of said 9.4769 acre tract and said Lot 1, a distance of 625.70 feet to a point for corner at the common west corner thereof, and also being in the east line of said Ridge Road, from which a 3 1/4" TXDOT TXDOT Aluminum Disk found for reference bears South 49 degrees 53 minutes 40 seconds West, a distance of 0.50 feet;

**THENCE** North 05 degrees 42 minutes 52 seconds East with the East Right-of-Way line of said Ridge Road, a distance of 14.11 feet to a 3 1/4" TXDOT Aluminum Disk found at an angle point TXDOT Aluminum Disk found at an angle point thereof;

**THENCE** North 05 degrees 35 minutes 24 seconds East continuing with the East Right -of-way line of said Ridge Road, a distance of 701.50 feet to the POINT OF BEGINNING and containing 412,830 square feet or 9.477 acres of land.

Z2019-011: Amendment to PD-47 Ordinance No. 19-XX; PD-47 Page 5

City of Rockwall, Texas

<u>Area 2</u>

STATE OF TEXAS COUNTY OF ROCKWALL

WHEREAS FIRST CHRISTIAN CHURCH OF ROCKWALL, TEXAS, BEING THE OWNER OF A TR ACT OF land in the County of Rockwall, State of Texas, said tract being described as follows:

**BEING** a 5.231 acre tract of land situated in the Edward Teal Survey, Abstract No. 207, City of Rockwall, Rockwall County, Texas and being all of Lot 1, Block A, First Christian Church, Disciples of Christ, Rockwall, Texas Addition, recorded in Cabinet E, Slide 361, Plat Records of Rockwall County, Texas (PRRCT), said 5.231 acre tract being more particularly described as follows:

**BEGINNING** at a point for corner near the base of a plastic fence post at the southeast corner of a called 9.4769 acre tract of land described in deed to RRDC, Ltd., recorded in Instrument 20170000023557, Deed Records, Rockwall, County, Texas (DRRCT), common to the northeast corner of said Lot 1, said corner being in the west boundary line of a called 12 acre tract of land described in a deed to Craig R. Duhon and Donna L. Duhon, recorded in Volume 693, Page 228, (DRRCT), from which a 5/8-inch iron rod with a yellow plastic cap stamped RPLS 3963 found for reference bears South 61 degrees 46 minutes 53 seconds West, a distance of 37.56 feet;

**THENCE** South 00 degrees 07 minutes 41 seconds West, along the common line of said Lot 1 and said 12 acre tract, a distance of 353.00 feet to a 5/8-inch iron rod with a yellow plastic cap stamped RPLS 3963 set for the southeast corner of said Lot 1, said corner being in the north right-of-way line of White Road, a variable width right-of-way;

**THENCE** North 89 degrees 08 minutes 58 seconds West, along the common line of said Lot 1 and said White Road, a distance of 671.35 feet to a 5/8-inch iron rod with a yellow plastic cap stamped RPLS 3963 set for the southwest corner of said Lot 1, said corner being at the Ridge Road and said Lot 1, a distance of 50.66 feet to a TxDOT monument found for corner;

**THENCE** North 05 degrees 45 minutes 12 seconds East, continuing along the common line of said Ridge Road and said Lot 1, a distance of 237.59 feet to the northwest corner of said Lot 1 and the southwest corner of said 9.4769 acre tract, from which a TxDOT monument bears South 58 degrees 52 minutes 38 seconds West, a distance of 0.41 feet;

**THENCE** South 89 degrees 09 minutes 00 seconds East, along the common line of laid Lot 1 and said 9.4769 acre tract, a distance of 625.79 feet to the POINT OF BEGINNING and containing 227,854 square feet or 5.231 acres of land.

Z2019-011: Amendment to PD-47 Ordinance No. 19-XX; PD-47 Page 6

City of Rockwall, Texas

#### Exhibit 'C': Location Map/Area Concept Plan



#### Exhibit 'D': PD Development Standards

#### Area 1: Single-Family 10 (SF-10) District [9.477-Acres]

- (1) Permitted Uses. Unless specifically provided by this Planned Development ordinance, Area 1 as depicted in Exhibit 'C' of this ordinance shall be subject to the land uses permitted for the Single-Family 10 (SF-10) District as stipulated by the Permissible Use Charts contained in Article IV, Permissible Uses, of the Unified Development Code (UDC) [Ordinance No. 04-38] as heretofore amended, as amended herein by granting this zoning change, and as may be amended in the future.
- (2) Density and Dimensional Requirements. Unless specifically provided by this Planned Development ordinance, Area 1 as depicted in Exhibit 'C' of this ordinance shall be subject to the development standards for the Single-Family 10 (SF-10) District as stipulated in Article V, District Development Standards, of the Unified Development Code [Ordinance No. 04-38] as heretofore amended, as amended herein by granting this zoning change, and as may be amended in the future. All lots shall conform to the standards depicted in Table 1, which are as follows:

#### Table 1: Density and Dimensional Requirements

Minimum Lot Width <sup>(1)</sup>	80'
Minimum Lot Depth	100'
Minimum Lot Area	10,000 SF
Minimum Front Yard Setback <sup>(2)</sup>	25'
Minimum Side Yard Setback	6'
Minimum Distance Between Buildings	10'
Maximum Height	36'
Minimum Rear Yard Setback	10'
Maximum Lot Coverage	55%
Minimum Dwelling Size	3,000 SF

General Notes:

: The minimum lot width shall be measured at the Front Yard Building Setback.

<sup>2</sup>: The location of the Front Yard Building Setback as measured from the front property line.

- (3) *Building Standards.* Housing type and construction shall adhere to the following building standards:
  - (a) Masonry Requirements. The minimum masonry requirement for the exterior façades of all buildings shall be 60% primary materials and/or a maximum of 20% secondary materials, excluding windows and doors. For the purpose of this ordinance, primary materials shall consist of stone, brick, and cementitious materials. The use of cementitious materials (e.g. stucco, cementitious lap siding, or similar materials) shall be limited to 40% of the building's exterior façade.
  - (b) Anti-Monotony. An anti-monotony standard shall not allow the same structure—in terms of materials and elevation--any closer than four (4) houses apart on either side of the street.
  - (c) *Common Areas and Open Space.* All common areas, dedicated landscape easements, and open space areas shall be maintained by a Homeowner's Association, which shall be created subject to the requirements of the City's Subdivision Ordinance.
  - (d) Garage Orientation. Garages shall be oriented in a traditional swing (or j-swing). Garages configured in a flat, front entry configuration shall be setback a minimum of 20 feet from the front façade of the primary structure. All garage doors shall be required to have upgraded finishes (e.g. divided garage bay doors, carriage style hardware and lighting elements, cedar clad garage doors, or a similar alternative -- to be approved by staff)]. All garage configurations not conforming to this section shall meet the

#### Exhibit 'D': PD Development Standards

requirements of Article VI, Parking and Loading, of the Unified Development Code (UDC).

#### Area 2: Single-Family 10 (SF-10) District [4.9995-Acres]

(1) Permitted Uses. Unless specifically provided by this Planned Development ordinance, Area 2 as depicted in Exhibit 'C' of this ordinance shall be subject to the land uses permitted for the Single-Family 10 (SF-10) District as stipulated by the Permissible Use Charts contained in Article IV, Permissible Uses, of the Unified Development Code (UDC) [Ordinance No. 04-38] as heretofore amended, as amended herein by granting this zoning change, and as may be amended in the future however, the following conditions shall apply:

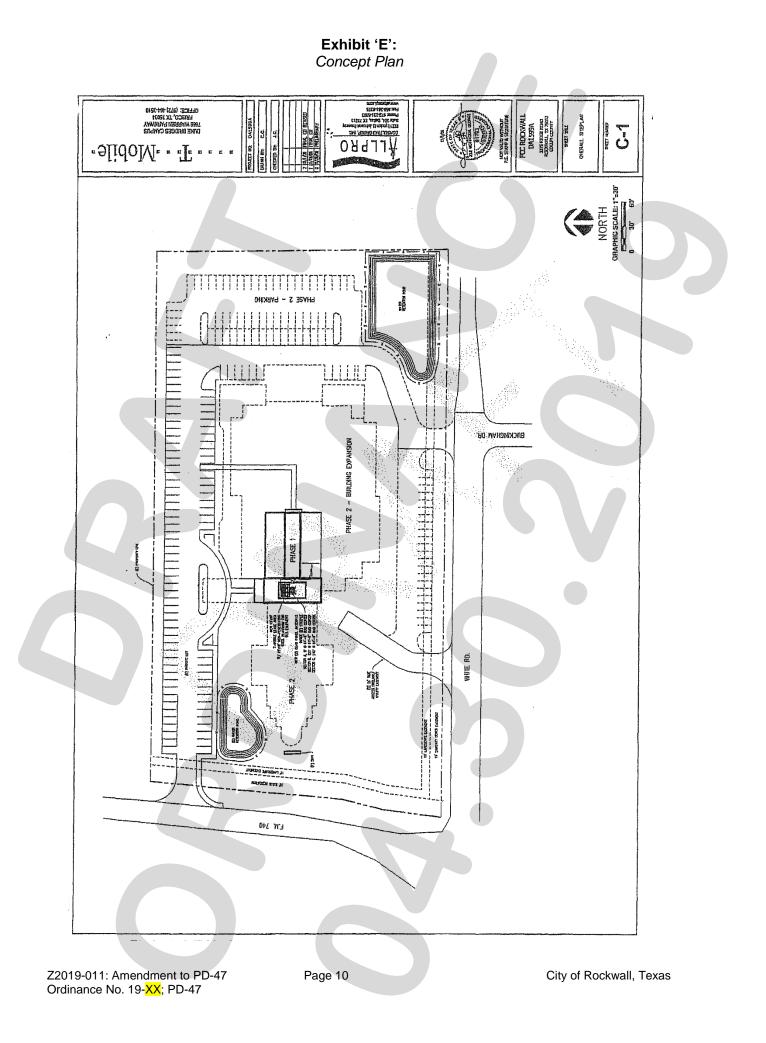
The following land use shall be permitted in Area 2:

#### Antenna, Commercial\*

<u>NOTES</u>: 1) All equipment shall be contained interior to the building 2) The height of the structure shall remain as depicted in Exhibit 'E' of this ordinance.

- (2) Density and Dimensional Requirements. Any development in Area 2 as depicted in Exhibit 'C' of this ordinance shall be subject to the development standards required for properties in a Single-Family 10 (SF-10) District as stipulated by Article V, District Development Standards, of the Unified Development Code [Ordinance No. 04-38] as heretofore amended, as amended herein by granting this zoning change, and as may be amended in the future.
- (3) *Building Standards.* Housing type and construction shall adhere to the following building standards:
  - (a) Masonry Requirements. The minimum masonry requirement for the exterior façades of all buildings shall be 60% primary materials and/or a maximum of 20% secondary materials, excluding windows and doors. For the purpose of this ordinance, primary materials shall consist of stone, brick, and cementitious materials. The use of cementitious materials (e.g. stucco, cementitious lap siding, or similar materials) shall be limited to 40% of the building's exterior façade.
  - (b) *Anti-Monotony.* An anti-monotony standard shall not allow the same structure--in terms of materials and elevation--any closer than four (4) houses apart on either side of the street.
  - (c) Common Areas and Open Space. All common areas, dedicated landscape easements, and open space areas shall be maintained by a Homeowner's Association, which shall be created subject to the requirements of the City's Subdivision Ordinance.
- (4) Garage Orientation. Garages shall be oriented in a traditional swing (or j-swing). Garages configured in a front entry configuration shall be setback a minimum of 20 feet from the front façade of the primary structure. All garage doors shall be required to have upgraded finishes (e.g. divided garage bay doors, carriage style hardware and lighting elements, cedar clad garage doors, or a similar alternative -- to be approved by staff)]. All garage configurations not conforming to this section shall meet the requirements of Article VI, Parking and Loading, of the Unified Development Code (UDC).

Page 9



## **City of Rockwall**





Project Number Project Name Type Subtype Status	P2019-017 Emerson Farms Subdivision PLAT PRELIMINARY Staff Review		Own Appli		ELLS, ROBI IN ENGIN	ERT EERING, IN	C.	Applied Approved Closed Expired Status	4/12/2019	LM
Site Address HWY276		<b>City, State Zi</b> ROCKWALL,	-					Zoning		
Subdivision ROCKWALL EAST SI	UBSTATION ADDITION	Tract 1		Block	Lot I 1	No	<b>Parcel No</b> 0034-0000-0001-00-0	<b>General Pla</b> R	ın	
Type of Review / Not	tes Contact	Sent	Due	Received	Elapse	d Status		Remarks		
BUILDING	Russell McDowell	4/12/2019	4/19/2019	4/18/2019	6	APPROVE	ED			
<ul> <li>Must meet all</li> <li>Retaining walls</li> <li>Detention is re</li> <li>4:1 max slope</li> <li>Need Geotech</li> <li>Dowell Road to</li> <li>Must loop wat</li> <li>Need to show</li> <li>There needs to</li> <li>All ditches to b</li> </ul>	g inspection fees. City Standards of Design and s 3' and over must be design equired. Manning's C-value is for grading. report and Waters of the US o be a M4U roadway with 65	d Construction ed by an engine per zoning to S study. ft ROW width the the location of Street E. reconstructed the connection	ineer. All reta ype. n and 45ft pa n with the pr n d by propert n of Street E	aining walls to b ving width. You oper fire flow a y owner. to Dowell Rd.	must dec	licate the R	No Smooth concrete w	ving and sto		
FIRE (4/22/2019 4:33	Ariana Hargrove 3 PM AA)	4/12/2019	4/19/2019	4/22/2019	10	COMME	NTS	see comm	ent	
	le the Needed Fire Flow shal	l be submitte	d to the Fire	Marshal for fu	rther revie	ew.				
http://www.roc	Lance Singleton 3 AM LS) t proposed list of street nam kwall.com/pz/GIS/Addressing t CAD, dwg file of road cente	es for review gStandards.po	df	standards can	be found	APPROVE at:	ED	See comm	ents	

2. Please submit CAD .dwg file of road centerlines and lot lines so addressing can begin.

3. By final plat, please tie down two corners to SPC Texas N Central 4202 and provide closure report.

Type of Review / Notes	Contact	Sent	Due	Received	Elapsed Status	Remarks
PLANNING	Korey Brooks	4/12/2019	4/19/2019	4/25/2019	13 COMMENTS	Comments

P2019-017 Emerson Farms

Please address the following comments (M= Mandatory Comments; I = Informational Comments).

1.1 This is a request by Chase Finch of Corwin Engineering, Inc. on behalf of Suresh Shridharani of Harlan Properties, Inc. for the approval of a preliminary plat for the Emerson Farms Subdivision containing 107 single-family residential lots on a 138.756-acre tract of land identified as Tract 1 of the J. Lockhart Survey, Abstract No. 137, City of Rockwall, Rockwall County, Texas, zoned Planned Development District 76 (PD-76) for Single Family 1 (SF-1) District land uses, generally located on the east side of Dowell Road south of the intersection of SH-276 and Dowell Road.

I.2 For questions or comments concerning this case, please contact Korey Brooks in the Planning Department at (972) 772-6434 or email kbrooks@rockwall.com. M.3 For reference, include the case number (P2019-017) in the lower right hand corner of all pages on future submittals.

M.4 Please note per the PD Ordinance, a PD Site plan showing site/hardscape/landscape/and treescape plans has to be submitted before or with the preliminary plat. M.5 Please note that the streets do not match the original approved streets. This is important in this case because the PD granted certain exceptions to specific streets.

M.6 Please note that the lot and block designations do not match the original. This is important in this case because the PD granted certain exceptions to specific lots.

M.7 Please note that the street sections do not appear to match the originally approved street sections.

M.8 Please provide a hatch for the ROW dedication. It is difficult to determine exactly what is being dedicated. Additionally, this seems to look different than a typical ROW dedication. As shown, the plat shows that area being part of the subdivision. It appears that the property line between Lot 1, Block F and Lot 2, Block B is missing.

M.9 Please indicate the city limits.

Please note that the open space area adjacent to Dowell Road is much smaller than originally approved. Was this originally a park?

M.10 Please note that open spaces indicated within the subdivision do not match the chart. For instance, Block F has two open spaces; however there is no asterisk on the chart. Additionally Lot 18, Block A is indicated as Lot 17 on the chart.

M.11 Please provide flood elevations.

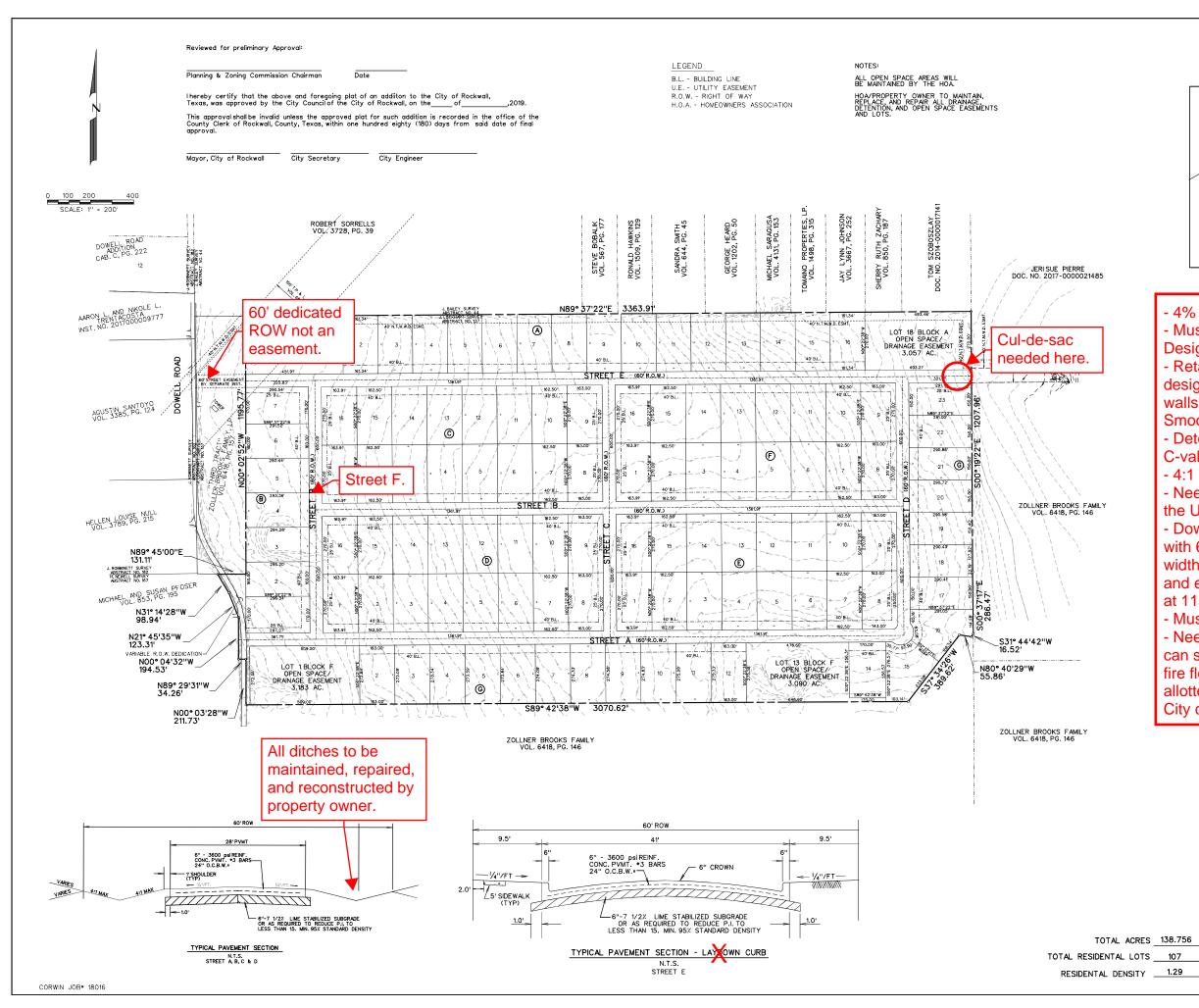
M.12 Please provide street name in lieu of "Street A" and so forth

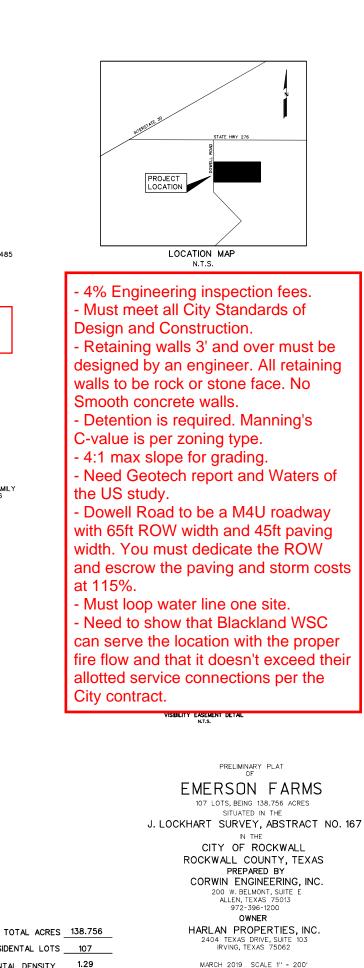
M.13 Please label all drainage easements as "Drainage and Detention Easement" since you show those areas being detention easements.

M.14 Please note that the acreage on the PD shows 138.79 and the acreage on the preliminary plat shows 138.756.

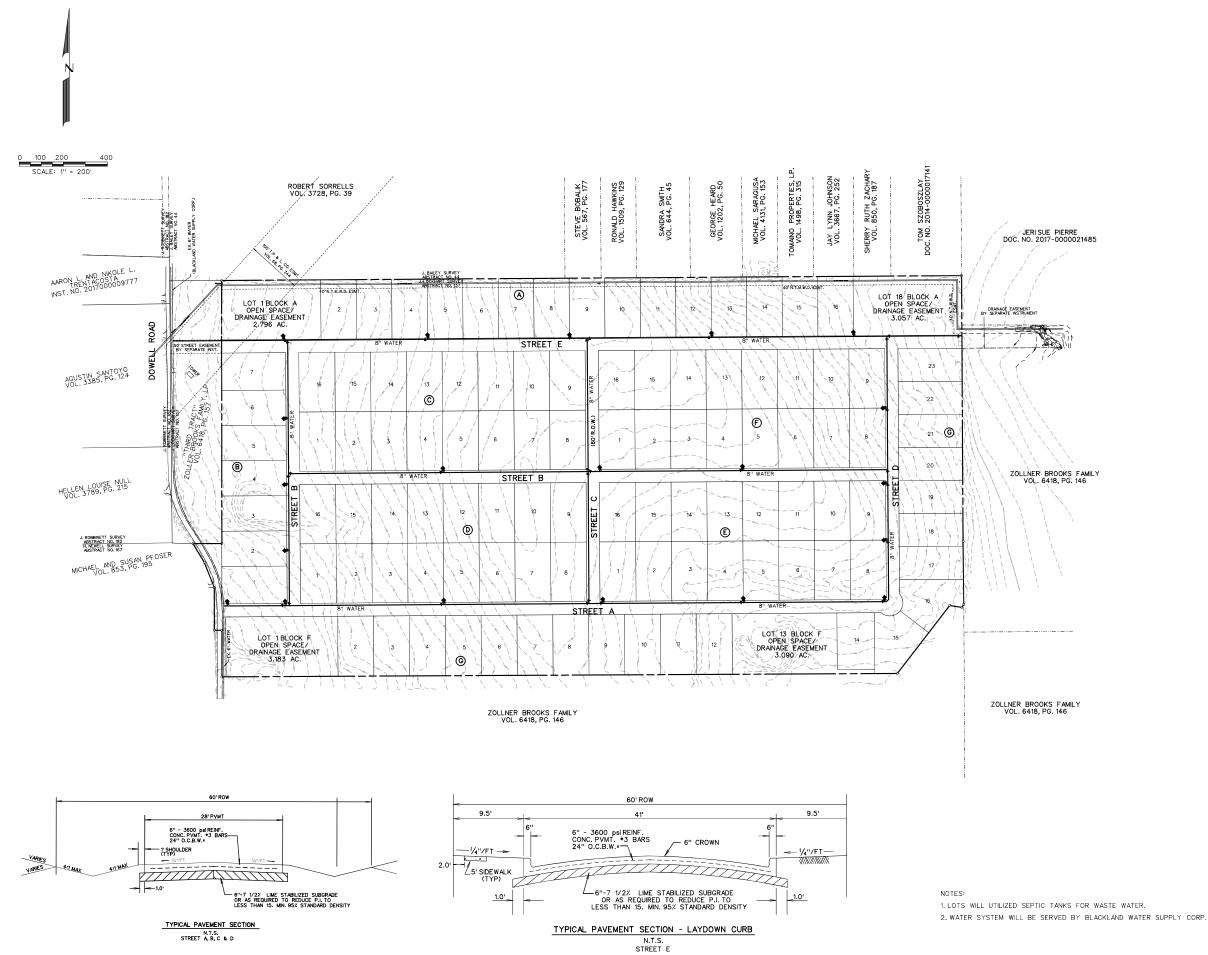
I.15 Staff has identified the aforementioned items necessary to continue the submittal process. Please make these revisions and corrections, and provide any additional information that is requested by May 7, 2019. The Planning and Zoning Worksession for this case is April 30, 2019 and the Planning and Zoning Meeting for this case is May 14, 2019. The Park Board Meeting for this case is May 7, 2019. The City Council Meeting is May 20, 2019.

M.16 A representative is required to attend all meetings.





CASE •P2019-XXX



#### LEGEND

	PROP. WATER LINE
_ <b>Ŧ</b> _	PROP. FIRE HYDRANT AND VALVE
<del></del>	PROP. GATE VALVE
⊗	PROP. FLUSH VALVE
	EXIST. WATER LINE
¥	EXIST. FIRE HYDRANT AND VALVE

PRELIMINARY WATER PLAN OF

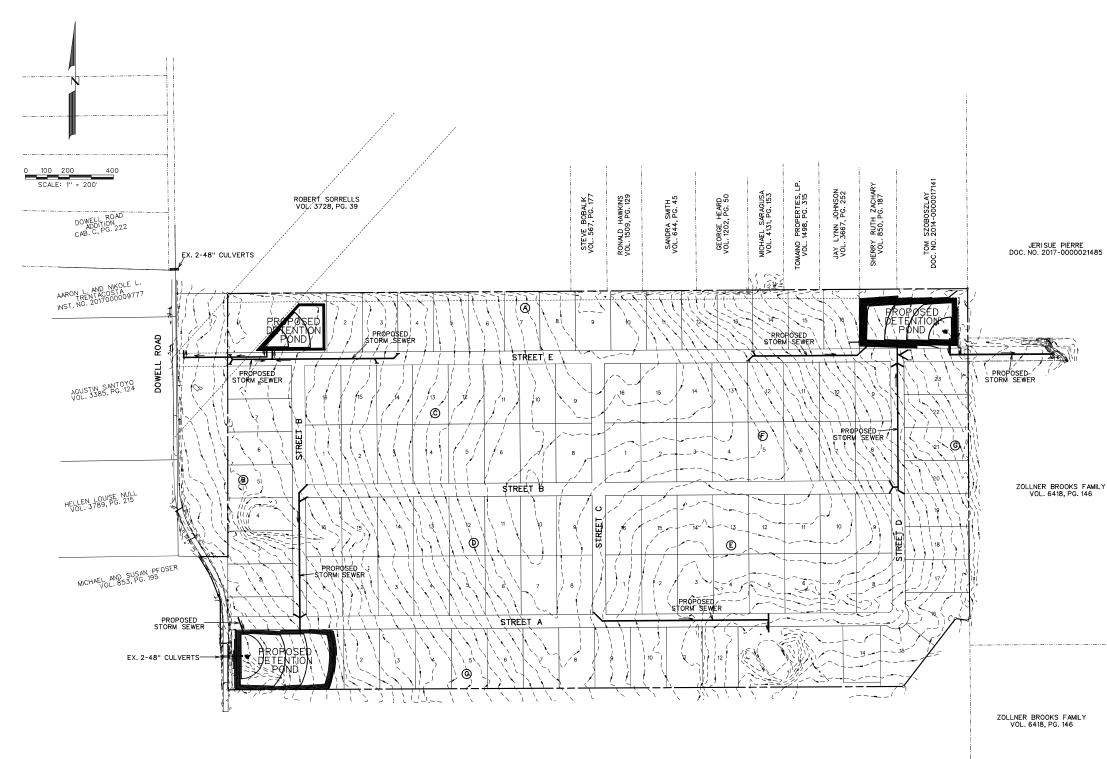
#### EMERSON FARMS

SITUATED IN THE J. LOCKHART SURVEY, ABSTRACT NO. 167 IN THE CITY OF ROCKWALL CITY OF ROCKWALL ROCKWALL COUNTY, TEXAS PREPARED BY CORWIN ENGINEERING, INC. 200 W. BELMONT, SUITE E ALLEN, TEXAS 75013 972-396-1200

OWNER HARLAN PROPERTIES, INC. 2404 TEXAS DRIVE, SUITE 103 IRVING, TEXAS 75062

APRIL 2019 SCALE 1" = 200'

CASE •P2019-XXX



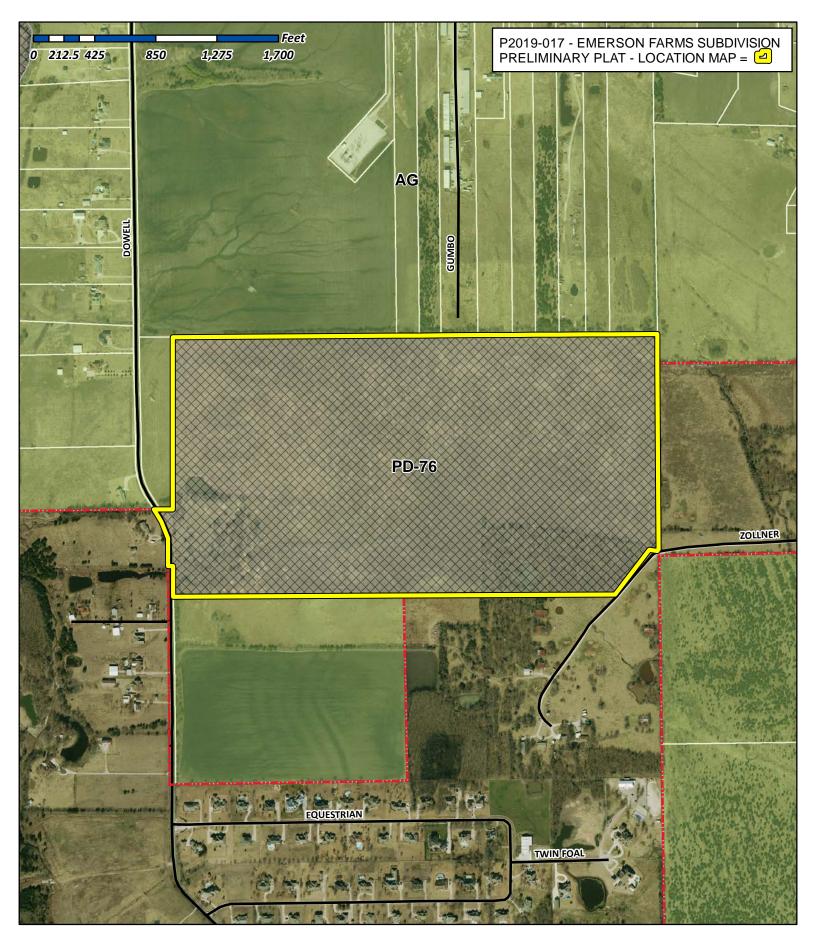
LEGEND

----- PROP. STORM SEWER ------ PROP. CURB INLETS

PRELIMINARY DRAINAGE PLAN OF

EMERSON FARMS 107 LOTS, BEING 138.756 ACRES SITUATED IN THE J. LOCKHART SURVEY, ABSTRACT NO. 167 IN THE CITY OF ROCKWALL ROCKWALL COUNTY, TEXAS PREPARED BY CORWIN ENGINEERING, INC. 200 W. BELMONT, SUITE E ALEEN, FEXAS 75013 972-396-1200 OWNER HARLAN PROPERTIES, INC. 2404 TEXAS DRIVE, SUITE 103 IRVING, TEXAS 75062 MARCH 2019 SCALE 1" = 200'

CASE •P2019-XXX

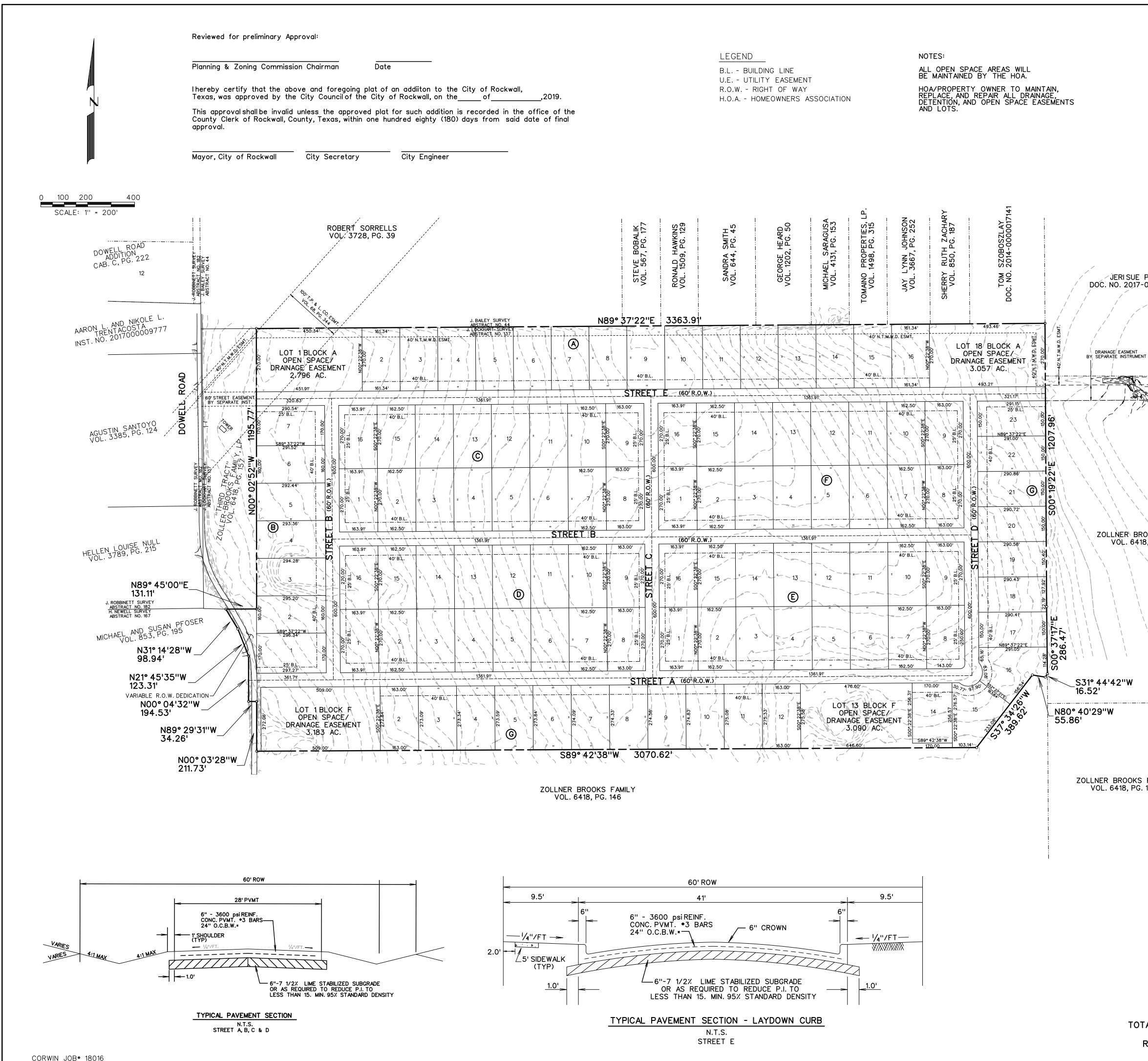


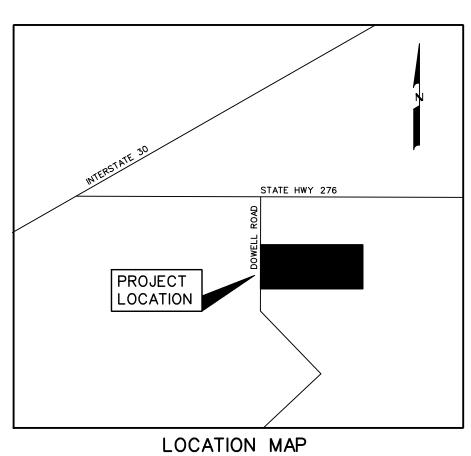


### City of Rockwall Planning & Zoning Department

Planning & Zoning Department 385 S. Goliad Street Rockwall, Texas 75032 (P): (972) 771-7745 (W): www.rockwall.com The City of Rockwall GIS maps are continually under development and therefore subject to change without notice. While we endeavor to provide timely and accurate information, we make no guarantees. The City of Rockwall makes no warranty, express or implied, including warranties of merchantability and fitness for a particular purpose. Use of the information is the sole responsibility of the user.





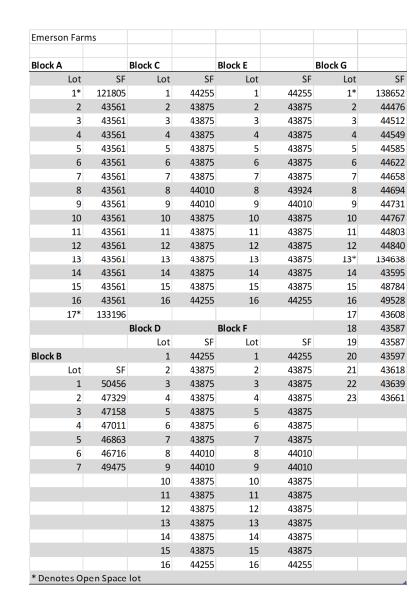


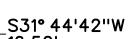
N.T.S.



ZOLLNER BROOKS FAMILY

VOL. 6418, PG. 146





------

ZOLLNER BROOKS FAMILY VOL. 6418, PG. 146

R.O.W.					
ALL STREET INTERSECTIONS					
VISIBII ITY FASEMENT DETAIL					

VISIBILITY EASEMENT DETAIL N.T.S.

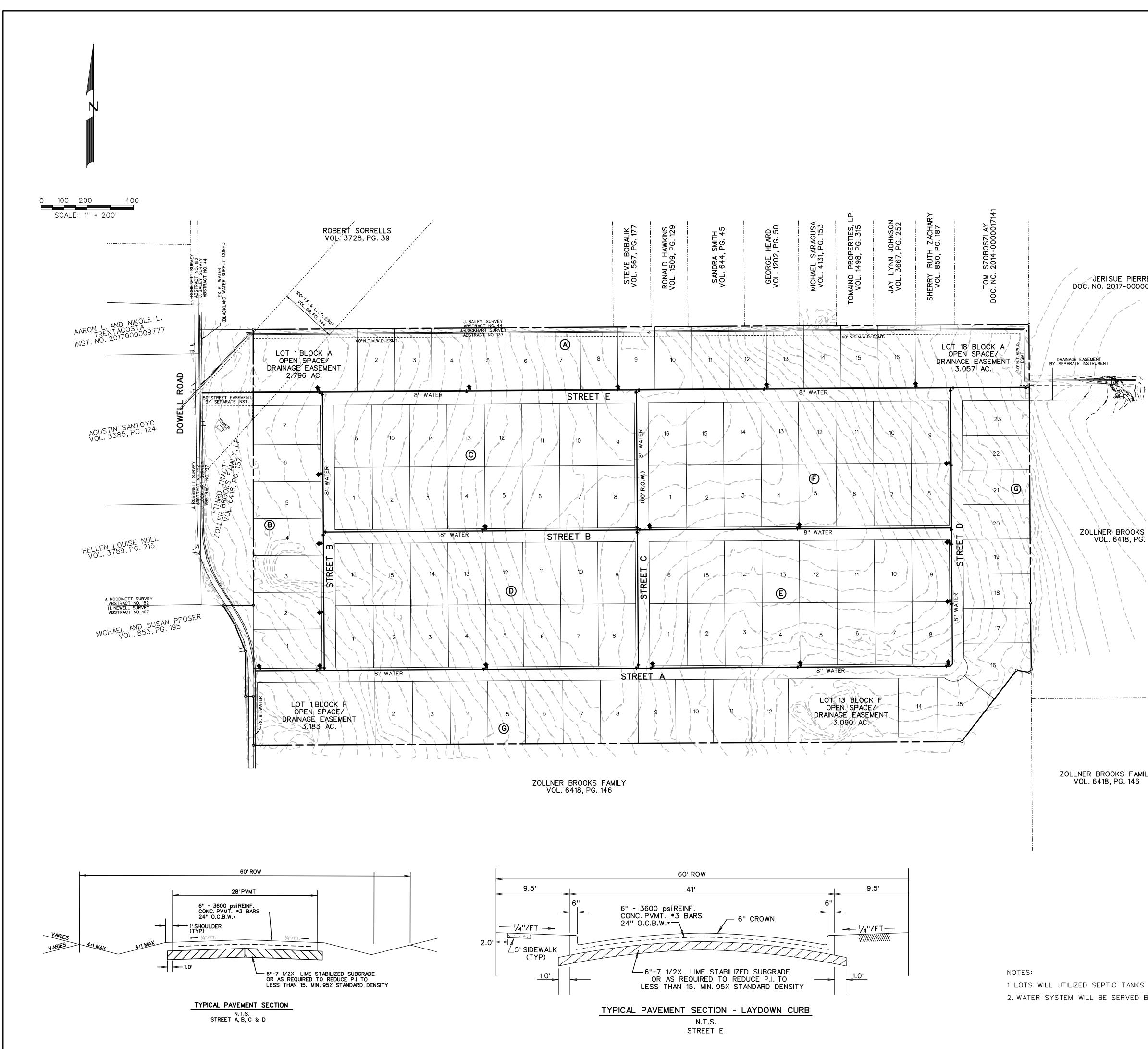
PRELIMINARY PLAT OF

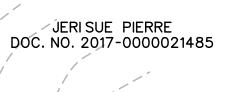
EMERSON FARMS 107 LOTS, BEING 138.756 ACRES SITUATED IN THE J. LOCKHART SURVEY, ABSTRACT NO. 167 IN THE CITY OF ROCKWALL ROCKWALL COUNTY, TEXAS PREPARED BY CORWIN ENGINEERING, INC. 200 W. BELMONT, SUITE E ALLEN, TEXAS 75013 972-396-1200 OWNER HARLAN PROPERTIES, INC. 2404 TEXAS DRIVE, SUITE 103 IRVING, TEXAS 75062

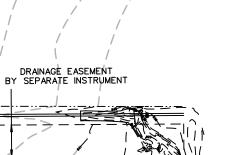
MARCH 2019 SCALE 1" = 200'

CASE \*P2019-XXX

TOTAL ACRES 138.756 TOTAL RESIDENTAL LOTS \_\_\_\_\_107 RESIDENTAL DENSITY \_\_\_\_\_1.29







ZOLLNER BROOKS FAMILY VOL. 6418, PG. 146

ZOLLNER BROOKS FAMILY VOL. 6418, PG. 146

LEGEND

_	<b>†</b>
_	<del></del>
⊗-	

PROP. FLUSH VALVE EXIST. WATER LINE

PROP. FIRE HYDRANT AND VALVE

PROP. WATER LINE

PROP. GATE VALVE

PRELIMINARY WATER PLAN

OF EMERSON FARMS

SITUATED IN THE J. LOCKHART SURVEY, ABSTRACT NO. 167

IN THE CITY OF ROCKWALL ROCKWALL COUNTY, TEXAS PREPARED BY CORWIN ENGINEERING, INC. 200 W. BELMONT, SUITE E ALLEN, TEXAS 75013 972-396-1200

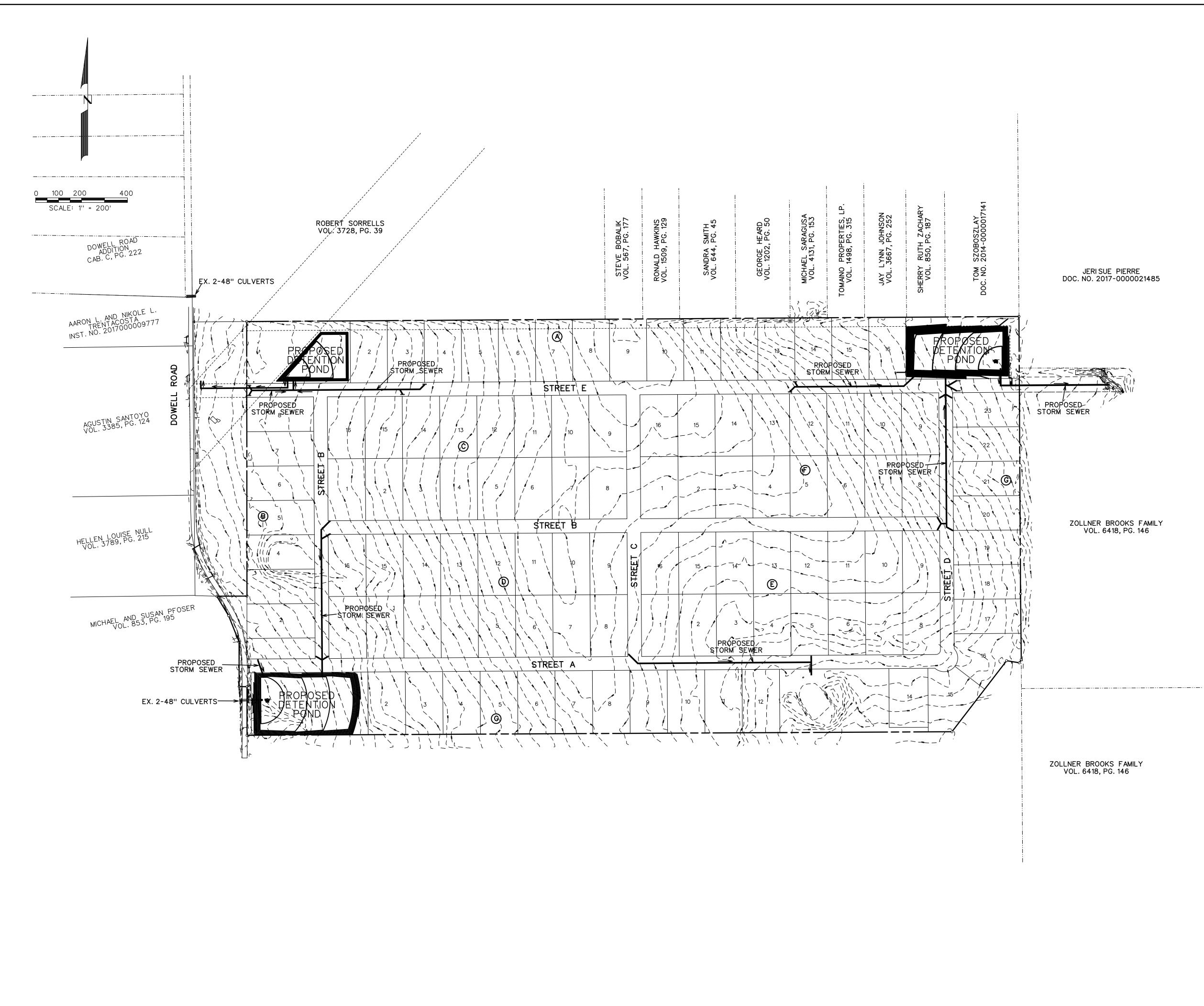
OWNER

HARLAN PROPERTIES, INC. 2404 TEXAS DRIVE, SUITE 103 IRVING, TEXAS 75062

APRIL 2019 SCALE 1'' = 200'

CASE +P2019-XXX

1. LOTS WILL UTILIZED SEPTIC TANKS FOR WASTE WATER. 2. WATER SYSTEM WILL BE SERVED BY BLACKLAND WATER SUPPLY CORP.



JERI SUE PIERRE DOC. NO. 2017-0000021485

ZOLLNER BROOKS FAMILY VOL. 6418, PG. 146

LEGEND

ZOLLNER BROOKS FAMILY VOL. 6418, PG. 146

PRELIMINARY DRAINAGE PLAN OF

----- PROP. STORM SEWER


------- PROP. CURB INLETS

EMERSON FARMS 107 LOTS, BEING 138.756 ACRES SITUATED IN THE J. LOCKHART SURVEY, ABSTRACT NO. 167 IN THE CITY OF ROCKWALL ROCKWALL COUNTY, TEXAS PREPARED BY CORWIN ENGINEERING, INC. 200 W. BELMONT, SUITE E ALLEN, TEXAS 75013 972-396-1200 OWNER HARLAN PROPERTIES, INC. 2404 TEXAS DRIVE, SUITE 103 IRVING, TEXAS 75062

MARCH 2019 SCALE 1" = 200'

CASE \*P2019-XXX

### City of Rockwall Project Plan Review History



Applied



LΜ

4/8/2019

**Project Number** SP2019-009 Owner DONAHOE, JOHN M & KATHRINE E Approved **Project Name** Applicant Closed 925 N. Goliad Street CARI FOOTE & ASSOCIATES, PLLC SITE PLAN Expired Туре Subtype AMENDING Status Status Staff Review Site Address City, State Zip 925 N GOLIAD ROCKWALL, TX 75087 Zoning Subdivision Block Parcel No **General Plan** Tract Lot No 4048-000A-0001-00-0R GARNER 1 1 А Contact Sent Remarks Type of Review / Notes Due Received **Elapsed Status** BUILDING Russell McDowell 4/8/2019 4/15/2019 4/10/2019 2 APPROVED (4/10/2019 10:59 AM RMC) All commercial staircase require handrail on both side extending 1ft above top step and 1ft below the bottom step. ENGINEERING 4/8/2019 4/15/2019 4/10/2019 2 COMMENTS Sarah Hager (4/10/2019 2:29 PM SH) - Widen the driveway to avoid the swithcback curve. - Show the hatching darker for the accessible loading space. - TXDOT permit required to remove the existing driveway. - Must show utility connections. - 4% engineering inspection fees. - Impact fees for upsizing the water meter, if needed. Ariana Hargrove 4/15/2019 4/12/2019 FIRF 4/8/2019 APPROVED 4 GIS Lance Singleton 4/8/2019 4/15/2019 4/18/2019 10 APPROVED PLANNING Korey Brooks 4/8/2019 4/15/2019 4/25/2019 17 COMMENTS Comments

	Type of Review / Notes	Contact	Sent	Due	Received	Elapsed Status	Remarks
--	------------------------	---------	------	-----	----------	----------------	---------

SP2019-009 Site Plan for 925 N. Goliad Street

Please address the following comments (M= Mandatory Comments; I = Informational Comments).

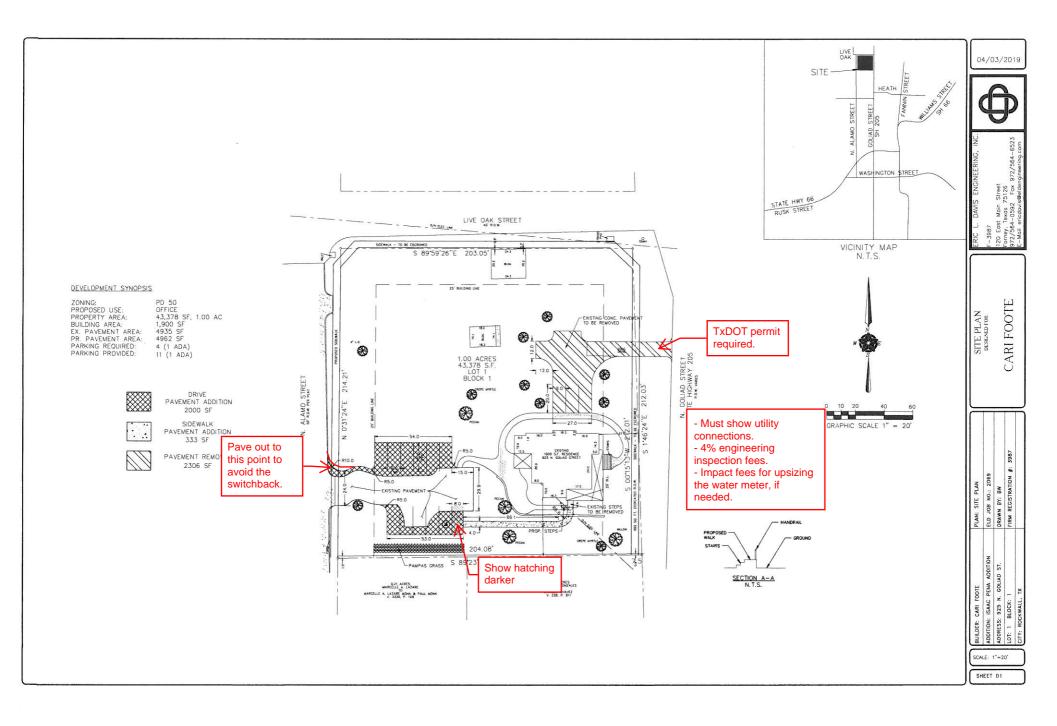
I.1 This is a request by Cari Foote of Cari Foote & Associates, PLLC for the approval of a site plan for an office building on a one (1) acre parcel of land identified as Lot 1, Block A, Isaac Pena Addition, City of Rockwall, Rockwall County, Texas, zoned Planned Development District 50 (PD-50) for Residential-Office (RO) District land uses, situated in the North Goliad Corridor Overlay (NGC OV) District, addressed as 925 N. Goliad Street.

I.2 For questions or comments concerning this case, please contact Korey Brooks in the Planning Department at (972) 772-6434 or email kbrooks@rockwall.com.M.3 For reference, include the case number (SP2019-009) in the lower right hand corner of all pages on future submittals.

M.4 Please provide an updated site plan showing the landscaping requested by the Historic Preservation Advisory Board (HPAB). "The developer shall plant a thick vegetative screening utilizing a combination of accent trees, bushes and/or grasses adjacent to the ramp and the south property line; and the developer shall submit a revised landscape plan showing the location and landscape materials proposed for the landscape screening adjacent to the ramp and south property line."

1.5 Staff has identified the aforementioned items necessary to continue the submittal process. Please make these revisions and corrections, and provide any additional information that is requested by May 7, 2019. The Planning and Zoning Worksession for this case is April 30, 2019 and the Planning and Zoning Meeting for this case is May 14, 2019.

M.6 A representative is required to attend all meetings.







# City of Rockwall

Planning & Zoning Department 385 S. Goliad Street Rockwall, Texas 75032 (P): (972) 771-7745 (W): www.rockwall.com The City of Rockwall GIS maps are continually under development and therefore subject to change without notice. While we endeavor to provide timely and accurate information, we make no guarantees. The City of Rockwall makes no warranty, express or implied, including warranties of merchantability and fitness for a particular purpose. Use of the information is the sole responsibility of the user.



CARI FOOTE, M.A., LPC, LMFT & Associates, PLLC

PO Box 1731 Marble Falls, TX 78654 O: 830-693-0530 C: 830-798-5884 F: 830-637-7438

203 S. Fannin Street Rockwall, TX 75087 cfoote@professionalcounseling.us 606 Avenue J Marble Falls, TX 78654 www.professionalcounseling.us

4-5-19

City of Rockwall Historical Preservation Advisory Board & Planning & Zoning Board

Re: 925 N. Goliad, Rockwall, TX 75087

To Whom It May Concern:

I am currently under contract to purchase the Landmark Property known as the Cade House at 925 N. Goliad. It is currently used as residential property. The zoning is Commercial – Residential Office. I plan to convert the use to professional office use.

There will be no changes to the exterior other than -

- Adding a white metal handrail down the middle of the front steps
- Adding a black metal handrail down the middle of both sides of the rear steps
- Removing the concrete drive and parking in front and replacing with sod
- Adding parking in back and widening the back drive as indicated in site plan
- Adding Pampas grass along the south fence line to function as photometric screening grass to match the existing pampas grass at the back gate
- Building a handicap access from back parking with a sidewalk and raised sidewalk as needed due to grading. Sidewalk will enter the side of the front porch and the current side stairs. At the entrance to the stairs the existing architectural features the border the existing stairs will border the ramp and any needed rails along the walkway will be white vinyl rails that look like wood and match the exterior of the building.

There will be no interior changes other than to make the down stairs bath accessible and adding handrails to the stairs and doors to the dining room.

The submitted site plan includes photometric requirements, treescape plan (no changes needed to current trees), and elevations and site plan indicates existing landscaping. There will be no change other than adding sod to the area of removed concrete. Sidewalk along Alamo will be completed. Sidewalks along Live Oak and Goliad will be escrowed.

The amount of added paving is:

2000 SF of added drive paving <u>333</u> SF of added sidewalk/ramp paving 2333 SF Total Added

The amount of removed paving is: 2306 SF of removed front paving

Sincerely,

Cari Foote

DEVELOPMENT SYNOPSIS

ZONING: PROPOSED USE: PROPERTY AREA: BUILDING AREA: EX. PAVEMENT AREA: PR. PAVEMENT AREA: PARKING REQUIRED: PARKING PROVIDED: PD 50 OFFICE 43,378 SF, 1.00 AC 1,900 SF 4935 SF 4962 SF 4 (1 ADA) 11 (1 ADA)



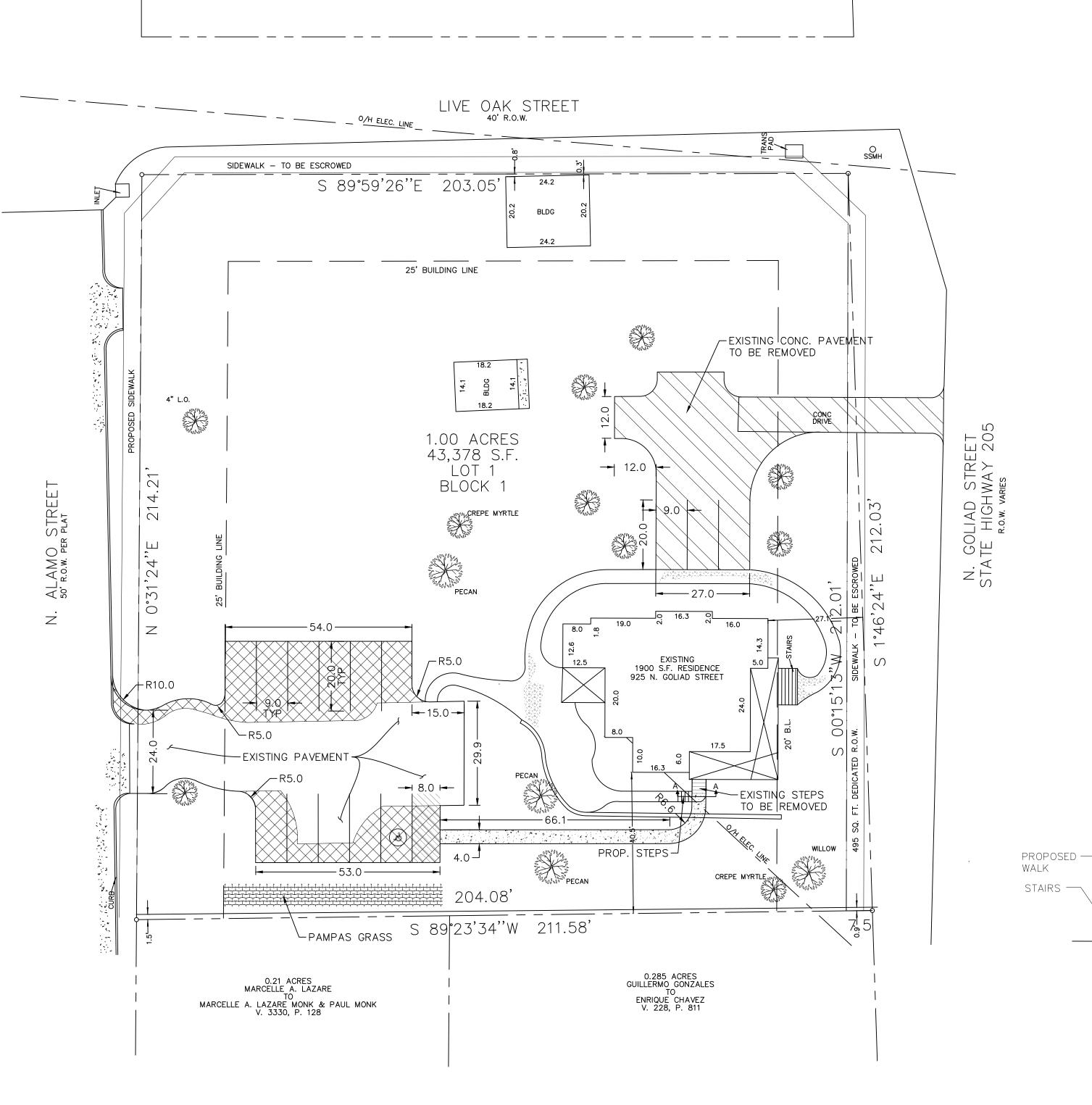
⊿ ∢ 

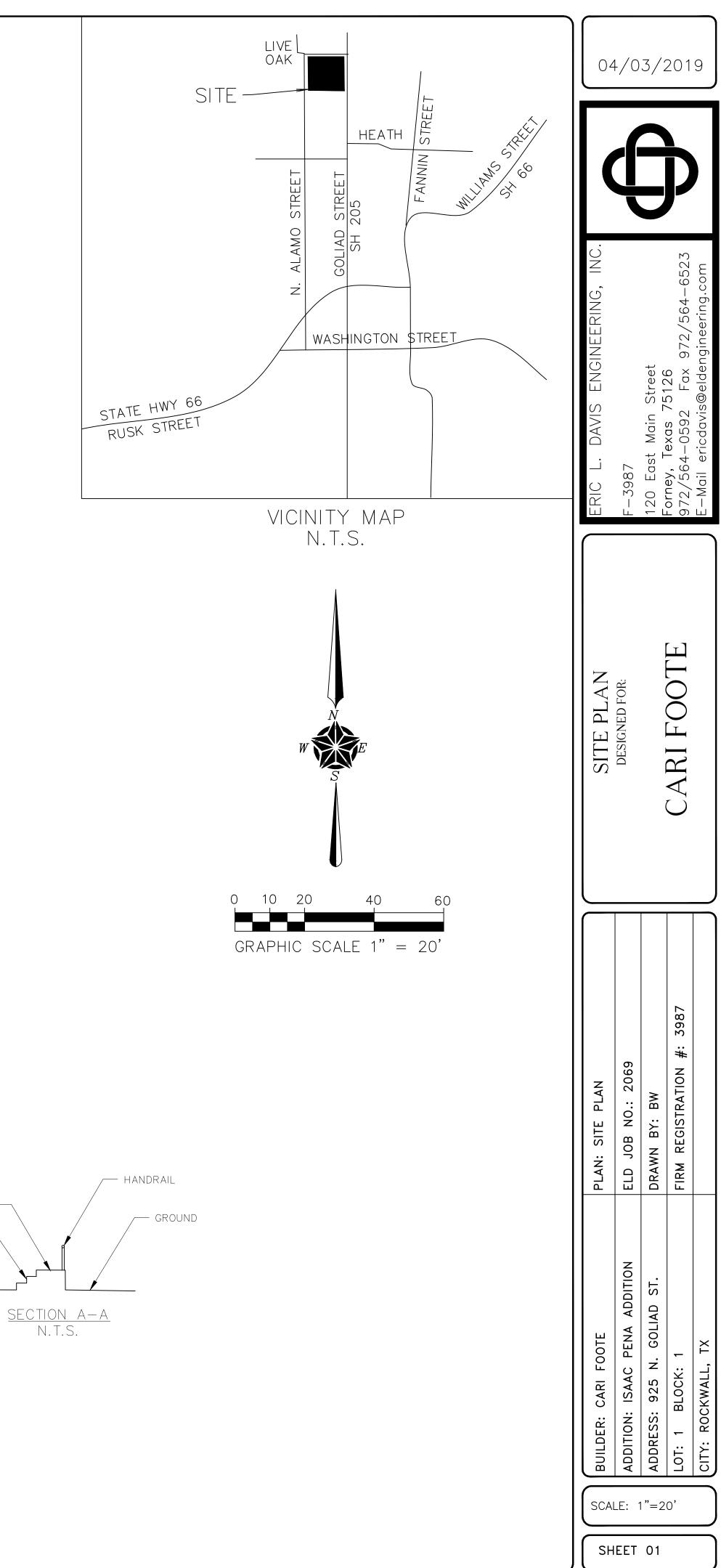
PAVEMENT ADDITION 2000 SF SIDEWALK PAVEMENT ADDITION

DRIVE

333 SF PAVEMENT REMOVAL

2306 SF







# SOUTHEAST ELEVATION

m

been and



F.

-

É.



NORTHWEST ELEVATION







## **ADA COMPLIANT**



## Advantages:

- ADA Complaint
- Easy to install on any surface including existing railing and walls
- A variety of handrail lengths and accessories allow for a customized handrail
- Available in 12 Standard AAMA 2604 Powder Coated Colors
- Custom colors and AAMA 2605 Colors available
- Lifetime Limited Warranty



### Aluminum Continuous Handrail Colors

Satin Black

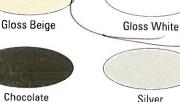






**Bronze Fine Texture** 





AAMA 2605 and Custom AAMA 2604

colors are available.

White Fine Texture

Clay

Speckled Walnut

Sandy Shore

Colors shown are a close representation of the true color. Please consult actual samples for accurate powder coating colors.

Silver



Pampas Grass for Photometric Screening Along South Fence at Parking

Vieadows

#### **City of Rockwall**



Project Plan Review History

Project Name Type Subtype	SP2019-012 3201 Capital Blvd. SITE PLAN AMENDING Staff Review		Owne Appli		VALL ECON( WAY ARCHI <sup>-</sup>	OMIC DEVELO TECTURE	PMENT	Applied Approved Closed Expired Status	4/12/2019	LM
Site Address 3201 CAPITAL BLVE	)	<b>City, State Zi</b> ROCKWALL,	•					Zoning		
Subdivision		Tract		Block	Lot No	Paro	cel No	General Pla	n	
ROCKWALL TECHNO	DLOGY PARK, PHASE 2	2		А	2	487	76-000A-0002-00-0R	ł		
Type of Review / Not	es Contact	Sent	Due	Received	Elapsed	Status		Remarks		
<b>Type of Review / Not</b> BUILDING	Russell McDowell	<b>Sent</b> 4/12/2019	<b>Due</b> 4/19/2019	Received 4/18/2019	•	Status APPROVED		Remarks		
BUILDING	Russell McDowell Sarah Hager	4/12/2019		4/18/2019	6			Remarks		
BUILDING ENGINEERING (4/18/2019 9:24	Russell McDowell Sarah Hager	4/12/2019 4/12/2019	4/19/2019 4/19/2019	4/18/2019 4/18/2019	6	APPROVED APPROVED		Remarks		
BUILDING ENGINEERING (4/18/2019 9:24	Russell McDowell Sarah Hager I AM SH)	4/12/2019 4/12/2019 the water line	4/19/2019 4/19/2019	4/18/2019 4/18/2019 /ill need engine	6 6 ering plans	APPROVED APPROVED		Remarks		
BUILDING ENGINEERING (4/18/2019 9:24 - Property will n	Russell McDowell Sarah Hager I AM SH) eed to be replatted to add	4/12/2019 4/12/2019 the water line 4/12/2019	4/19/2019 4/19/2019 easement. W	4/18/2019 4/18/2019 /ill need engine 4/22/2019	6 6 ering plans 10	APPROVED APPROVED		Remarks		

Type of Review	/ Notes	Contact
----------------	---------	---------

Elapsed Status

Remarks

Discuss and consider a request by Kyle McCullah of Callaway Architecture on behalf of Jason Lee of Lollicup USA Inc. for the approval of an amended site plan for an existing manufacturing facility on a 34.23-acre tract of land identified as Lot 2, Block A, Rockwall Technology Park, Phase 4 Addition, City of Rockwall, Rockwall County, Texas, zoned Light Industrial (LI) District, situated within the FM-549 Overlay (FM-549 OV) District, addressed as 3201 Capital Boulevard, and take any action necessary.

Received

The following staff comments are to be addressed and resubmitted no later than Tuesday May 7, 2019. Please provide one (1) large copy [24" X 36" FOLDED] and one PDF version for a final review by staff:

\*\* Planning Department General Comments to be addressed:

1. The shall conform to all standards and requirements of the FM-549 Overaly (FM-549 OV) District, the Unified Development Code (UDC), the staff comments provided by the Planning, Engineering, Building Inspection, and Fire Departments as indicated in this Project Plan Review document.

2. Provide a label indicating "Case No. SP2019-012" on the lower right corner on all pages of the revised final plat submittal

Due

3. Approval of an exception to the FM-549 Overlay (FM-549 OV) District standards to allow for landscape screening of the proposed 22, 60-ft silo's located on the south facing elevation.

Staff recommends that representative be present for the meetings as listed below If you have any questions regarding this case, please feelfree to contact David Gonzales, AICP with the Planning Department at 972-771-7745.

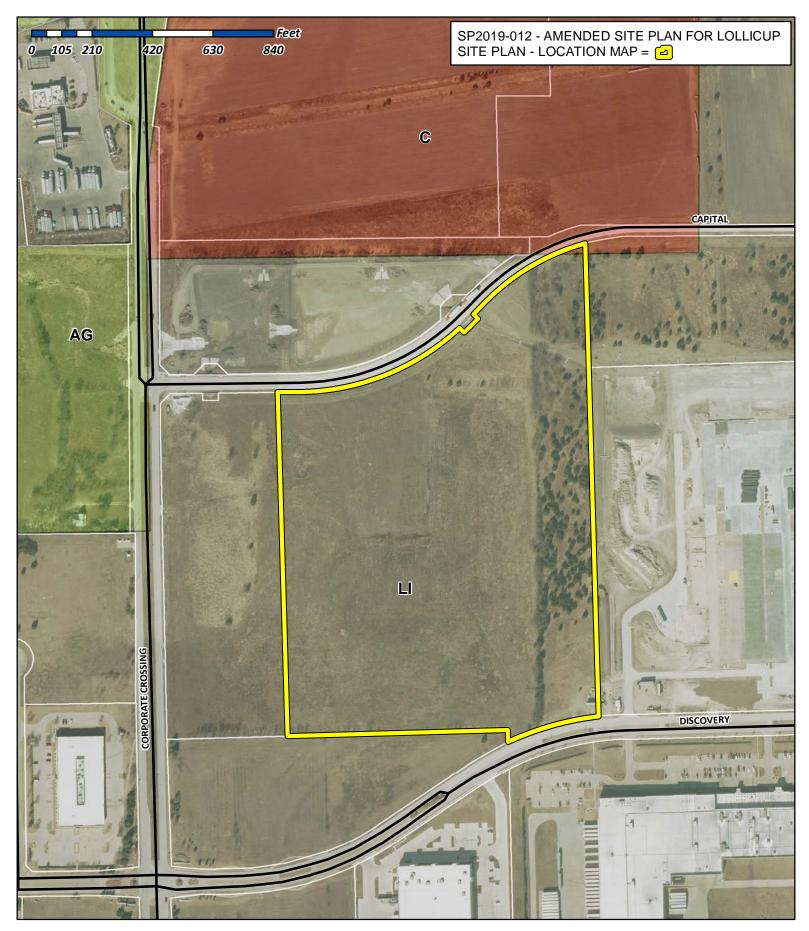
\*\*\*Scheduled Meeting Dates to Attend

Architectural Review Board- Work Session: April 30, 2019 (Tuesday at 5:00p.m.)

Planning and Zoning Commission - Work Session: April 30, 2019 (Tuesday at 6:00p.m.)

Architectural Review Board- Action Item: May 14, 2019 (Recommendation to P&Z - Tuesday at 5:00 p.m.)

Planning and Zoning Commission - Action Item: May 14, 2019 (Tuesday at 6:00 p.m.)

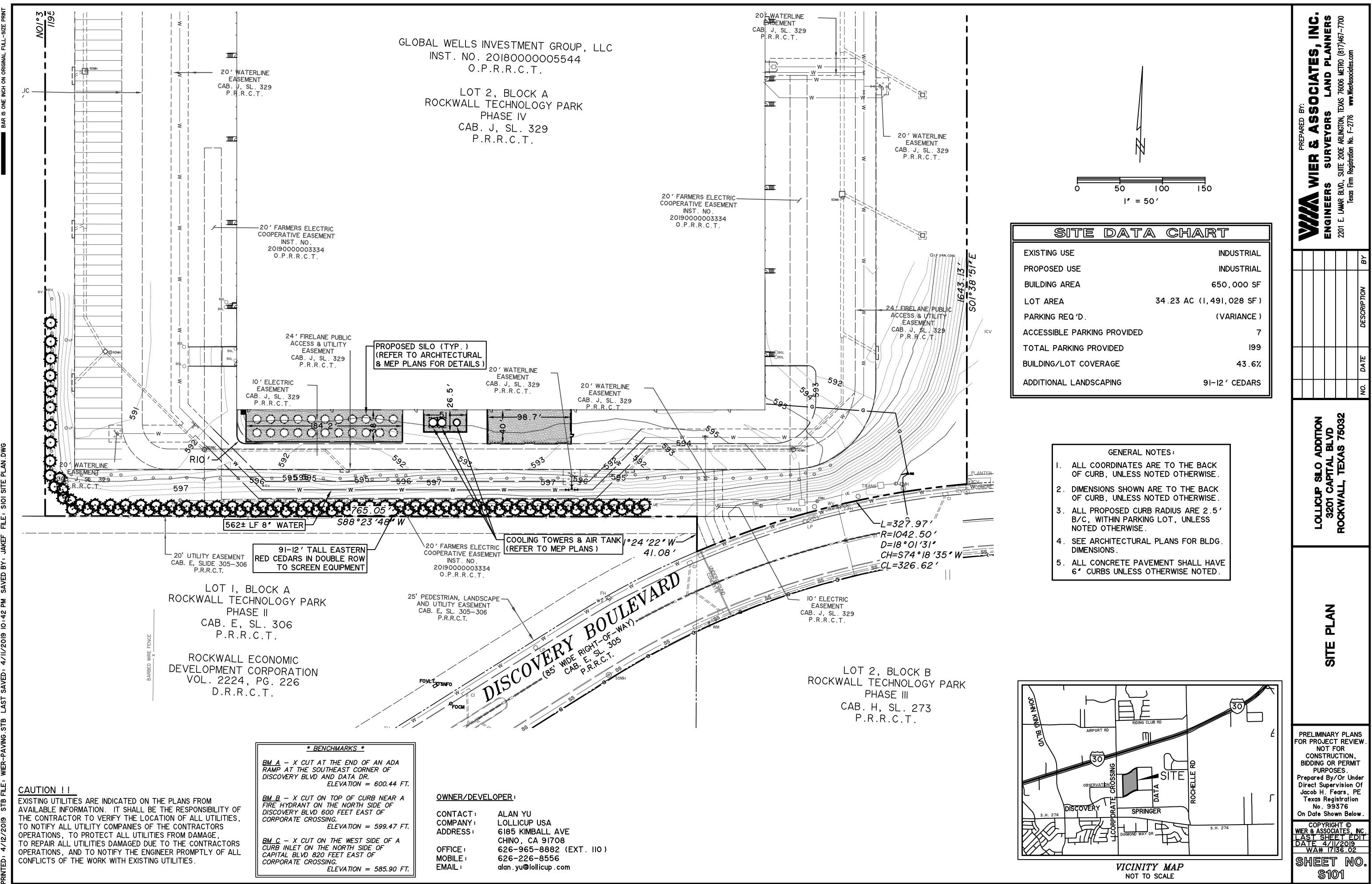




## City of Rockwall

Planning & Zoning Department 385 S. Goliad Street Rockwall, Texas 75032 (P): (972) 771-7745 (W): www.rockwall.com The City of Rockwall GIS maps are continually under development and therefore subject to change without notice. While we endeavor to provide timely and accurate information, we make no guarantees. The City of Rockwall makes no warranty, express or implied, including warranties of merchantability and fitness for a particular purpose. Use of the information is the sole responsibility of the user.





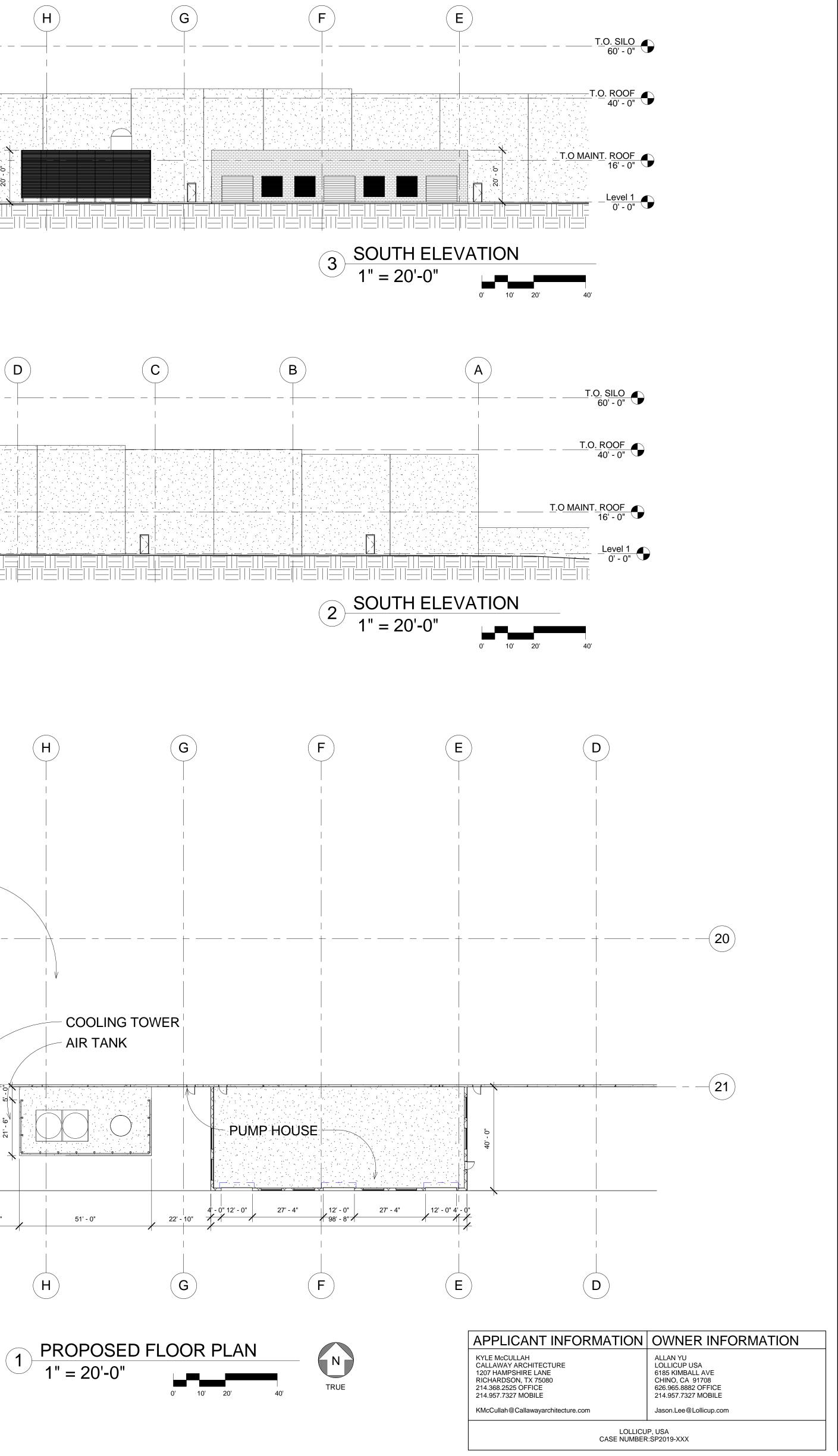
T.O. SILO 60' - 0"


T.O. ROOF 40' - 0"

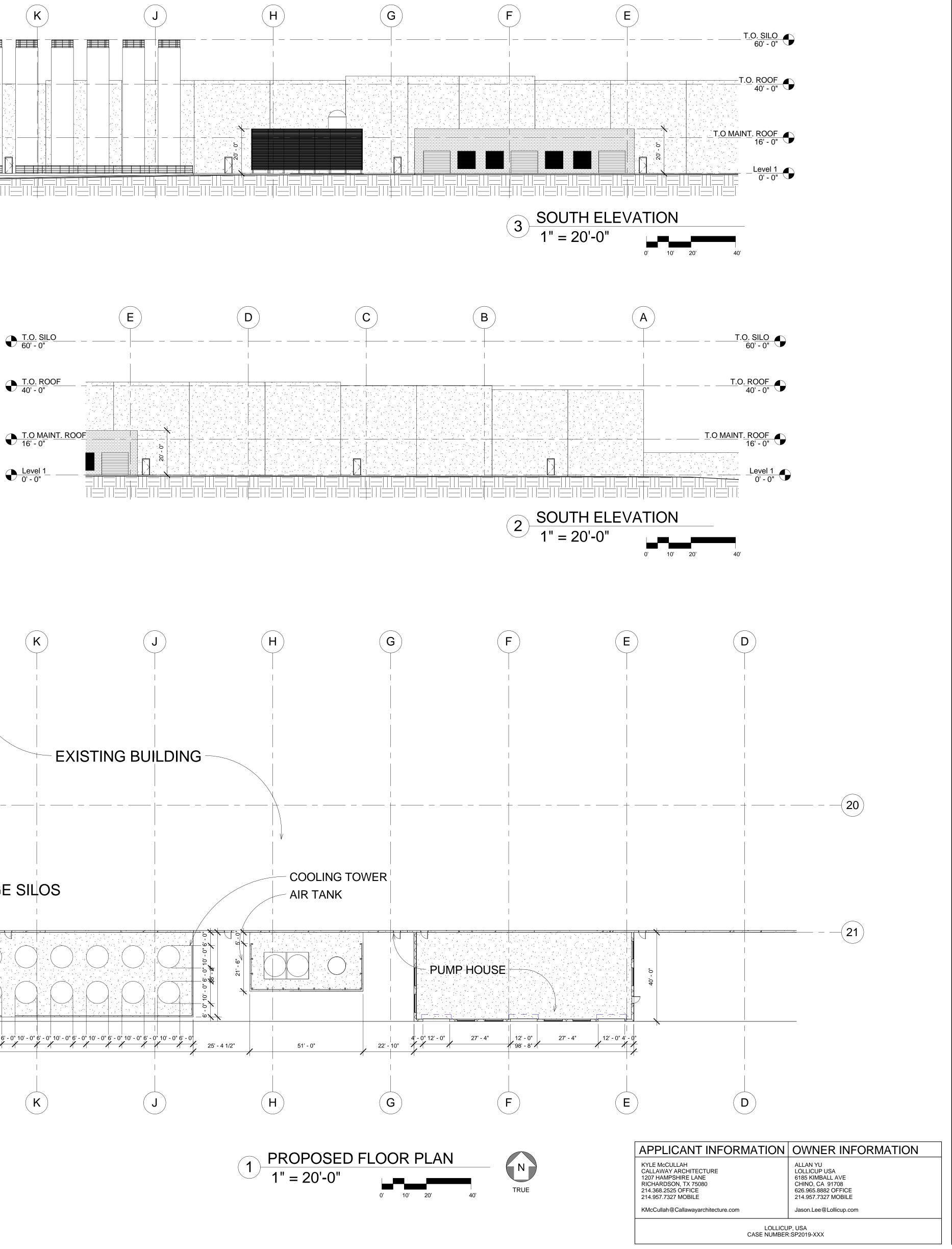
• <u>T.O MAINT. ROO</u>F 16' - 0"


<u>Level</u> 1 0' - 0" 

20 21











JOB NO:18087

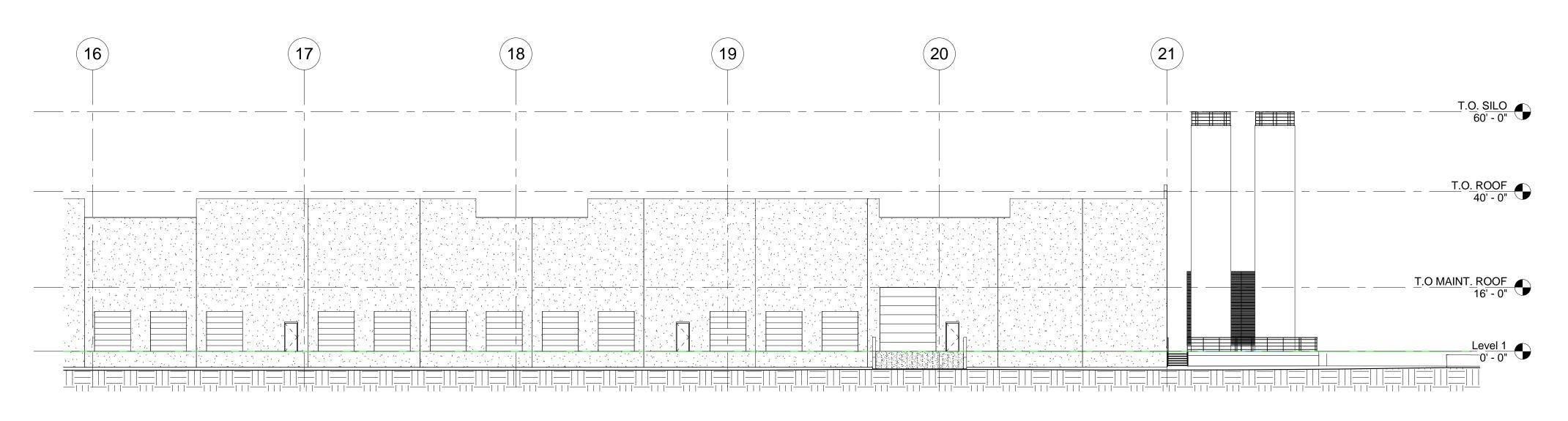
**REVISIONS**:

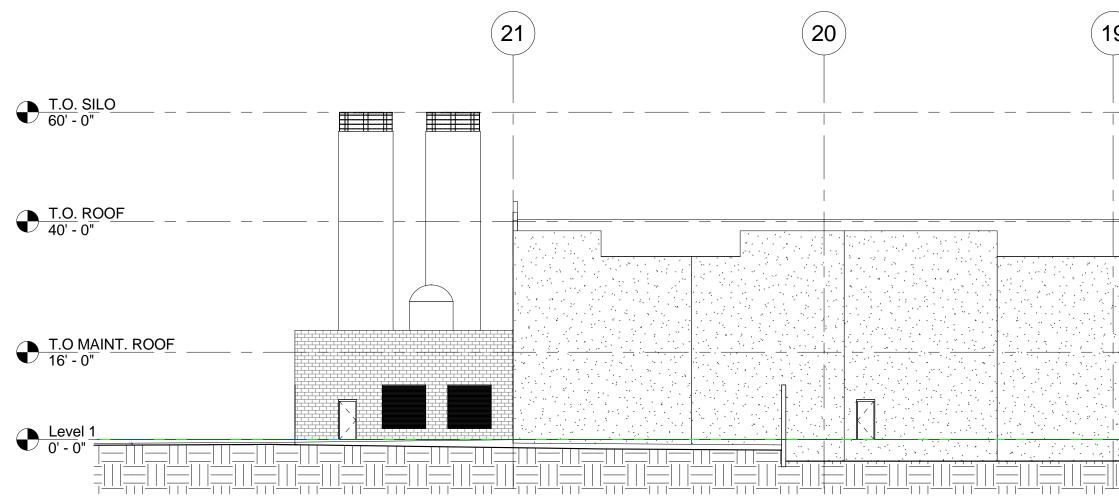
PROPOSED ELEVATION AND FLOOR PLAN



PRELIMINARY NOT FOR CONSTRUCTION Not for permits, pricing or other official purposes. This document has not been completed or checked and is for general information or comment only.



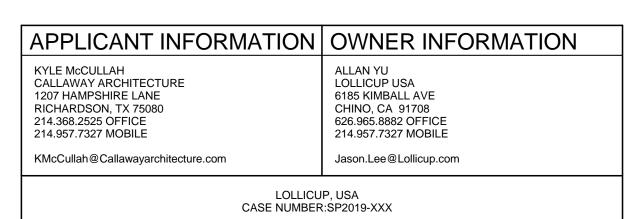




<b>19</b> (1	8	7	16
			$ \begin{array}{c} & & & & & & & & & & & & & & & & & & &$



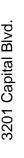
# $1 \frac{\text{PARTIAL WEST ELEVATION}}{1/16" = 1'-0"}$





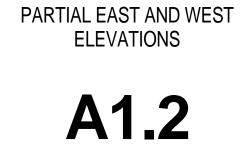
PRELIMINARY NOT FOR CONSTRUCTION Not for permits, pricing or other official purposes. This document has not been completed or checked and is for general information or comment only.





**REVISIONS**:

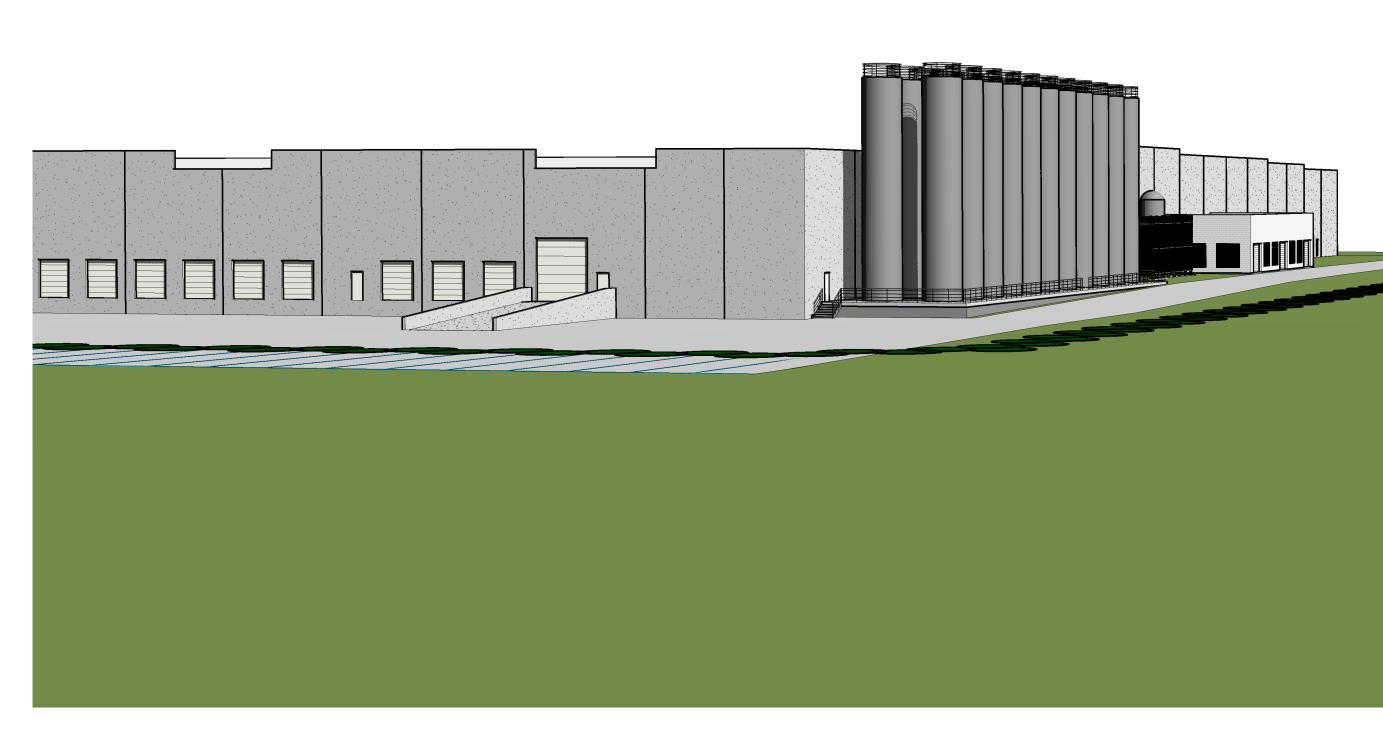
JOB NO:18087








3 VIEW - CORPORATE CROSSING NORTH









2 VIEW FROM CORPORATE CROSSING

# 1 VIEW FROM DISCOVERY BOULEVARD

## APPLICANT INFORMATION OWNER INFORMATION

KYLE McCULLAH CALLAWAY ARCHITECTURE 1207 HAMPSHIRE LANE RICHARDSON, TX 75080 214.368.2525 OFFICE 214.957.7327 MOBILE

KMcCullah@Callawayarchitecture.com

ALLAN YU LOLLICUP USA 6185 KIMBALL AVE CHINO, CA 91708 626.965.8882 OFFICE 214.957.7327 MOBILE Jason.Lee@Lollicup.com

LOLLICUP, USA CASE NUMBER:SP2019-XXX



PRELIMINARY NOT FOR CONSTRUCTION Not for permits, pricing or other official purposes. This document has not been completed or checked and is for general information or comment only.



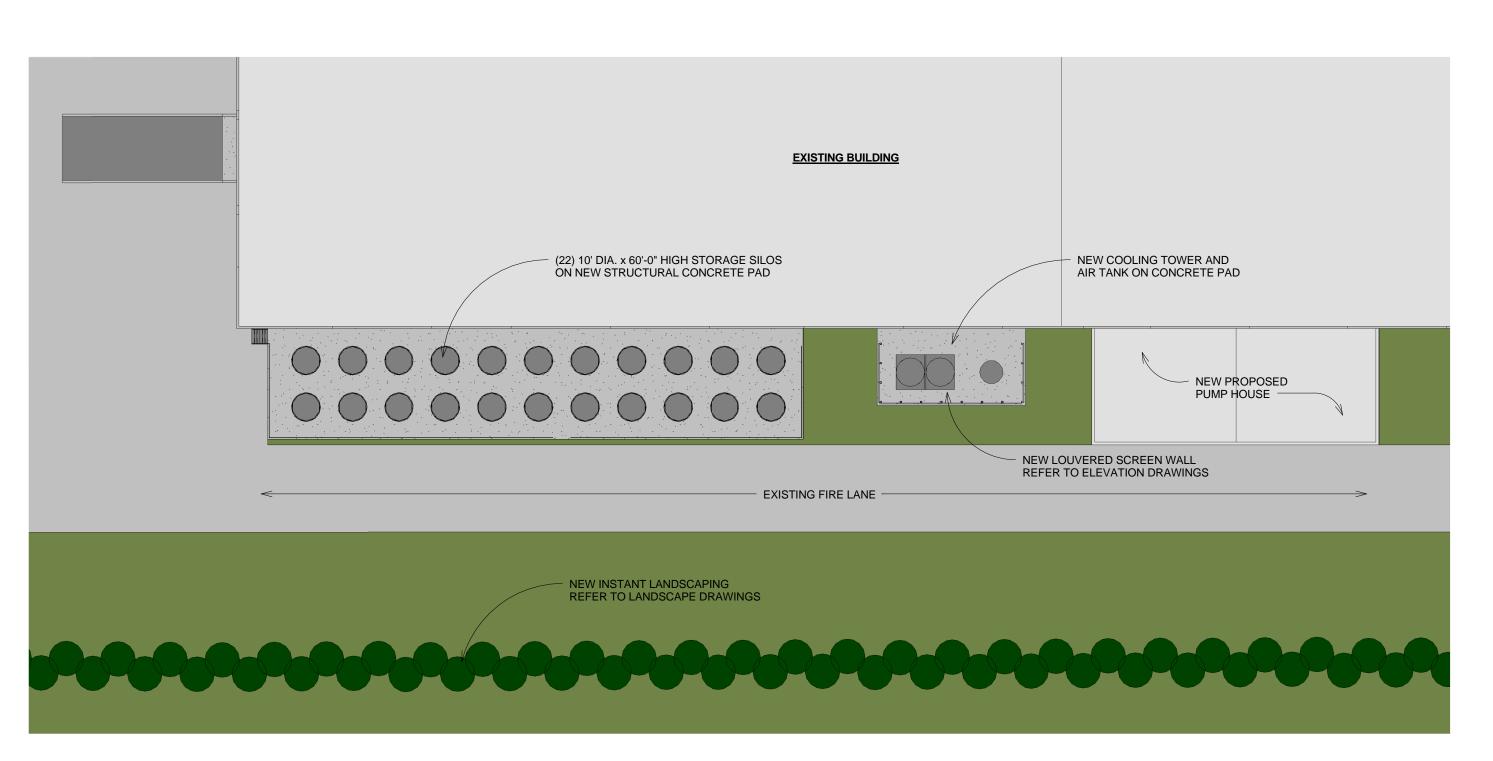


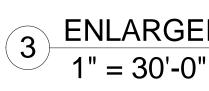
**REVISIONS**:

JOB NO:18087

PERSPECTIVE VIEWS





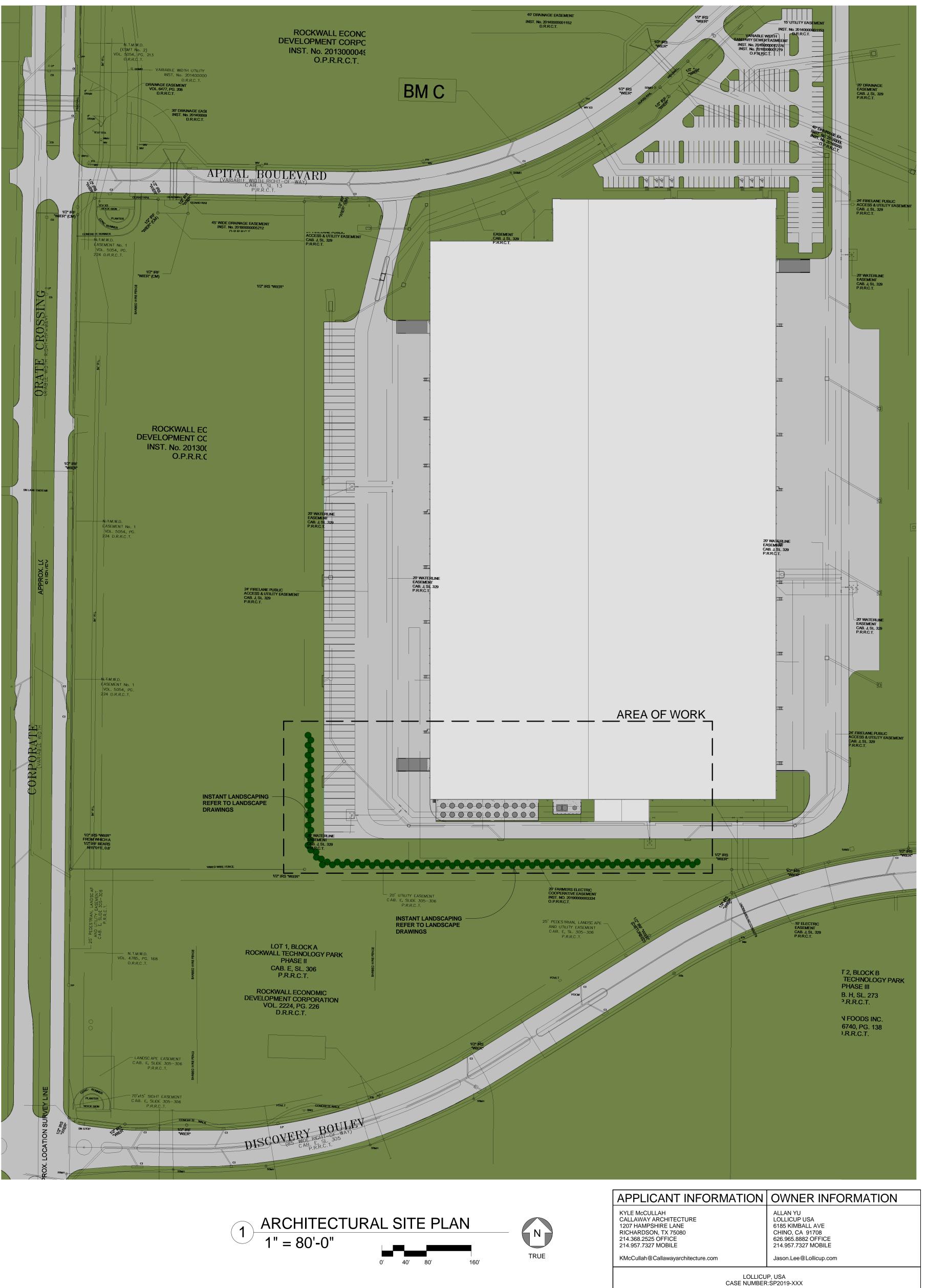




AREA OF WORK




2 Vicinity map





PRELIMINARY NOT FOR CONSTRUCTION Not for permits, pricing or other official purposes. This document has not been completed or checked and is for general information or comment only.





JOB NO:18087



Date:04/12/2019



SITE VIEW STUDY: CORNER OF CORPORATE CROSSING & DISCOVERY BLVD.

ROCKWALL, TX




### APPLICANT INFORMATION OWNER INFORMATION

KYLE McCULLAH CALLAWAY ARCHITECTURE 1207 HAMPSHIRE LANE RICHARDSON, TX 75080 214.368.2525 OFFICE 214.957.7327 MOBILE

KMcCullah@Callawayarchitecture.com

ALLAN YU LOLLICUP USA 6185 KIMBALL AVE CHINO, CA 91708 626.965.8882 OFFICE 214.957.7327 MOBILE

Jason.Lee@Lollicup.com



SITE VIEW STUDY: EASTBOUND ON DISCOVERY BLVD.

ROCKWALL, TX



### APPLICANT INFORMATION OWNER INFORMATION

KYLE McCULLAH CALLAWAY ARCHITECTURE 1207 HAMPSHIRE LANE RICHARDSON, TX 75080 214.368.2525 OFFICE 214.957.7327 MOBILE

KMcCullah@Callawayarchitecture.com

ALLAN YU LOLLICUP USA 6185 KIMBALL AVE CHINO, CA 91708 626.965.8882 OFFICE 214.957.7327 MOBILE

Jason.Lee@Lollicup.com



## LOLLICUP, USA

SITE VIEW STUDY: NORTH CORNER OF CORPORATE CROSSING

ROCKWALL, TX




KYLE McCULLAH CALLAWAY ARCHITECTURE 1207 HAMPSHIRE LANE RICHARDSON, TX 75080 214,368,2525 OFFICE 214.957.7327 MOBILE

KMcCullah@Callawayarchitecture.com

#### APPLICANT INFORMATION OWNER INFORMATION

ALLAN YU LOLLICUP USA 6185 KIMBALL AVE CHINO, CA 91708 626.965.8882 OFFICE 214.957.7327 MOBILE

Jason.Lee@Lollicup.com



SITE VIEW STUDY: SOUTHBOUND ON CORPORATE CROSSING

ROCKWALL, TX



### APPLICANT INFORMATION OWNER INFORMATION

KYLE McCULLAH CALLAWAY ARCHITECTURE 1207 HAMPSHIRE LANE RICHARDSON, TX 75080 214.368.2525 OFFICE 214.957.7327 MOBILE

KMcCullah@Callawayarchitecture.com

ALLAN YU LOLLICUP USA 6185 KIMBALL AVE CHINO, CA 91708 626.965.8882 OFFICE 214.957.7327 MOBILE

Jason.Lee@Lollicup.com



SITE VIEW STUDY: WESTBOUND ON DISCOVERY BLVD.

ROCKWALL, TX



### APPLICANT INFORMATION OWNER INFORMATION

KYLE McCULLAH CALLAWAY ARCHITECTURE 1207 HAMPSHIRE LANE RICHARDSON, TX 75080 214.368.2525 OFFICE 214.957.7327 MOBILE

KMcCullah@Callawayarchitecture.com

ALLAN YU LOLLICUP USA 6185 KIMBALL AVE CHINO, CA 91708 626.965.8882 OFFICE 214.957.7327 MOBILE

Jason.Lee@Lollicup.com



REAR VIEW OF BUILDING

ROCKWALL, TX



KYLE McCULLAH CALLAWAY ARCHITECTURE 1207 HAMPSHIRE LANE RICHARDSON, TX 75080 214.368.2525 OFFICE 214.957.7327 MOBILE

KMcCullah@Callawayarchitecture.com

#### APPLICANT INFORMATION OWNER INFORMATION

ALLAN YU LOLLICUP USA 6185 KIMBALL AVE CHINO, CA 91708 626.965.8882 OFFICE 214.957.7327 MOBILE

Jason.Lee@Lollicup.com



REAR CORNER OF BUILDING

ROCKWALL, TX



KYLE McCULLAH CALLAWAY ARCHITECTURE 1207 HAMPSHIRE LANE RICHARDSON, TX 75080 214.368.2525 OFFICE 214.957.7327 MOBILE

#### APPLICANT INFORMATION OWNER INFORMATION

ALLAN YU LOLLICUP USA 6185 KIMBALL AVE CHINO, CA 91708 626.965.8882 OFFICE 214.957.7327 MOBILE


KMcCullah@Callawayarchitecture.com

Jason.Lee@Lollicup.com



SITE VIEW STUDY: VIEW FROM ADJACENT OPEN FIELD

ROCKWALL, TX



### APPLICANT INFORMATION OWNER INFORMATION

KYLE McCULLAH CALLAWAY ARCHITECTURE 1207 HAMPSHIRE LANE RICHARDSON, TX 75080 214.368.2525 OFFICE 214.957.7327 MOBILE

KMcCullah@Callawayarchitecture.com

ALLAN YU LOLLICUP USA 6185 KIMBALL AVE CHINO, CA 91708 626.965.8882 OFFICE 214.957.7327 MOBILE

Jason.Lee@Lollicup.com